



2018

Pursuant to the Local Government Act 2002, Far North District Council makes the following bylaw about alcohol control in public places.

1. Title

This bylaw is the Alcohol Control Bylaw 2018.

2. Commencement

19 December 2018.

3. Application

This bylaw applies to the Far North District.

Part 1 – Preliminary Provisions

4. Purpose

The purpose of this bylaw is to provide for the prohibition and control of the consumption or possession of alcohol in public places (including vehicles in public places) to reduce alcohol related harm.

Explanatory notes:

The provisions of the Act provide explicit details about what this type of bylaw can control. Generally, any transporting of alcohol in unopened containers within an alcohol control area is permitted, subject to certain conditions. See section 147 of the Act for further details.

Alcohol control areas do not apply to licensed premises, which can include situations where a special license has been issued for a specific event. Licensed premises can include areas of public places such as footpaths.

Under the Act, only constables (New Zealand Police Officers) can take enforcement action under this Bylaw. Constables have powers of arrest, search and seizure under the Act and they can issue infringement notices.

5. Interpretation

- Any word used in this Bylaw that is defined in section 5, 147, 169, 169A and 243 of the Act, or section 5 of the Sale and Supply of Alcohol Act 2012 has, for the purposes of this Bylaw, the same meaning as in those sections, unless otherwise provided for in this clause.
- 5.2 In this Bylaw, unless the context otherwise requires -

Act means the Local Government Act 2002

Council means the Far North District Council.

Far North District means the area within the boundaries under the territorial authority of the Far North District and includes all coastal areas to the line of mean low water springs.

5.3 Any explanatory notes and attachments are for information purposes only and do not form part of this Bylaw.

Part 2 – Control of Alcohol

6. Alcohol control areas

- 6.1 Council may, by resolution, declare alcohol control areas in which the consumption, bringing in, and possession of alcohol in public places is prohibited or controlled.
- 6.2 Any resolution made under clause 6.1 must also:
 - (a) include a map of the alcohol control area;
 - (b) specify the time(s) that any prohibition or control applies, and whether the alcohol control area is permanent or temporary;
 - (c) if consumption, bringing in, and possession of alcohol is controlled rather than prohibited, specify the nature of the control.
- 6.3 No person shall consume, bring into, or possess alcohol in any public place (including inside a vehicle) in an alcohol control area that contravenes a resolution made under clauses 6.1 and 6.2.
- 6.4 Clause 6.3 does not apply to a person who is acting pursuant to, and in accordance with any conditions of, a consent granted under clause 12.1.

Explanatory note: As at 01 April 2014, The Act defines a public place for the purposes of an alcohol control area as:

"a place that is open to or is being used by the public, whether free or on payment of a charge, and whether any owner or occupier of the place is lawfully entitled to exclude or eject any person from it; but does not include licensed premises."

7. Permanent alcohol control areas

- 7.1 Council may under clause 6.1 declare an area to be a permanent alcohol control area at all times; or for specified, repeated periods of time.
- 7.2 Council will consult in accordance with section 82 of the Act on any proposal to declare, amend or revoke a permanent alcohol control area.

Explanatory note: All resolutions of Council declaring alcohol control areas are contained within the additional information for the Alcohol Control Bylaw 2018 - Register of Resolutions, attached to this Bylaw.

8. Temporary alcohol control areas

8.1 Council may under clause 6.1 declare an area to be a temporary alcohol control area for a specific period not exceeding seven consecutive days.

8.2 Council will give public notice of a temporary alcohol control area at least 14 days before the temporary alcohol control area comes into force.

9. Matters to be considered before declaring alcohol control areas

- 9.1 Before declaring a permanent alcohol control area the Council:
 - (a) must consider views presented to the Council through consultation on the proposal to declare a permanent alcohol control area;
 - (b) must consider the relevant criteria in sections 147A and 147B of the Act, as applicable;
 - (c) may consider any other matter it considers relevant.

Explanatory note: Sections 147A and 147B of the Act are outlined in Section 3 of the Additional Information to this Bylaw.

- 9.2 Before declaring a temporary alcohol control area the Council:
 - (a) must consider the relevant criteria in sections 147A and 147B of the Act, as applicable;
 - (b) where the temporary alcohol control area applies to an event:
 - i) may consider the nature and type of the event
 - ii) the history (if any) of the event
 - iii) the number of people expected to attend the event
 - iv) the area in which the event is to be held
 - v) whether the Police support the proposed temporary alcohol control area, and whether the Police will be present at the event to enforce it
 - (c) may consider any other information it considers relevant.

Explanatory note: Records of resolutions made for temporary alcohol controls will not be included in the 'register of resolutions' but are permanently recorded through the appropriate Council records of meetings, minutes and resolutions.

Part 4: Enforcement Powers

10. Enforcement

- 10.1 A constable may use their powers under the Act to enforce this Bylaw.
- 10.2 This Bylaw authorises a constable to exercise the power of search under sections 169(2)(a) and 170(2) of the Act for temporary alcohol areas declared in accordance with clauses 6 and 8.

Explanatory note: Section 170(2) provides constables with additional powers of search in relation to temporary alcohol controls that have been notified and indicated by signs in accordance with section 170(3) of the Act.

Part 5: Offences and Penalties

11. Bylaw breaches

- 11.1 Every person who breaches this bylaw commits an offence.
- 11.2 Every person who commits an offence under this bylaw is liable to a penalty under the Local Government Act 2002.

Explanatory note: As at 29 October 2013 the penalty for breaching an alcohol bylaw is an infringement fee of \$250 under the Local Government (Alcohol Ban Breaches) Regulations 2013.

Part 6: Exceptions

12. Exceptions

- 12.1 Council may, issue a consent to any person, or class of persons, to allow the consumption, bringing in and possession of alcohol in a public place (including inside a vehicle) within an alcohol control area.
- 12.2 In considering an application for a consent under clause 12.1, Council will consider the following matters:
 - (a) the purpose of the exception
 - (b) the proposed duration of the exception
 - (c) the area of the proposed exception
 - (d) whether the area is under the control of, or managed by, Council
 - (e) whether any other permits are required from Council for the event
 - (f) Any other matter Council considers relevant.
- 12.3 Council may prescribe conditions for any such consent, including, but not limited to:
 - (a) the duration of the consent
 - (b) the exact location to which the consent applies
 - (c) the maximum number of people the consent applies to.
- 12.4 Council may by resolution made after consultation that gives effect to the requirements of section 82 of the Act:
 - (a) prescribe a fee for receiving and processing an application and issuing a consent
 - (b) determine situations when consent fees may be remitted, refunded or waived.
- 12.5 A consent may be cancelled by Council at any time.

Explanatory note: Exceptions for events with special licences do not require consent under clause 12.1, as they are excluded from the definition of public places that applies to this Bylaw.

Additional information to Alcohol Control Bylaw 2018

This document is for information purpose only and does not form part of this Bylaw. It contains matters made pursuant to this Bylaw and information to help users to understand, use and maintain this Bylaw. The document may be updated at any time.

Section 1: History of the bylaw

Action	Description	Date of decision	Commencement
Expire	Public Places Liquor Control Bylaw	13 December 2018	18 December
	2003 expires in accordance with	2018	
	Local Government (Alcohol		
	Reform) Amendment Act 2012		
Make	Alcohol Control Bylaw 2018	13 December 2018	19 December
			2018

Section 2: Related documents

Document	Description	Date				
Reports to Council/C	Reports to Council/Committee/Panels					
Adoption of Statement of Proposal	Statement of Proposal including draft Bylaw adoption for public consultation	Statement of Proposal	30 August 2018			
Submissions	Public submissions on the Statement of Proposal	Submissions	8 September – 8 October 2018			
Deliberations	Deliberations on submission issues raised	<u>Deliberations</u>	27 November 2018			
Making of Bylaw	Council makes final Bylaw	Adoption	13 December 2018			

Document	Description Location		Date
Legislation			
Local Government	Provides the functions, duties,	www.legislation.govt.nz	NA
Act 2002	powers and penalties to make		
	and enforce this Bylaw.		
	Particularly sections 147A and		
	147B relating to the making of		
	alcohol control bylaws.		
Sale and Supply of	Associated legislation	www.legislation.govt.nz	NA
Alcohol Act 2012			
Local Government	Regulations that determines the	www.legislation.govt.nz	NA
(Alcohol Ban	infringement fee for breaching		
Breaches)	an alcohol ban		
Regulations 2013			
Bylaws Act 1910	Provides for certain matters	www.legislation.govt.nz	NA
	related to the validity of bylaws.		
Interpretations Act	Provides for certain matters	www.legislation.govt.nz	NA
1999	related to the interpretation of		
	bylaws.		

Section 3: Delegations

Clause	Function, Duty, Power to be delegated	Delegated	Delegation	Delegation
		Authority	date	active date
All	All of its responsibilities, duties and powers	Chief	13 December	19 December
	under this bylaw, except -	Executive	2018	2018
	(a) the power to set fees			
	(b) the power to make a decision for which a			
	Council resolution is required			
	(c) the power to hear and decided on any			
	appeal process			

Section 4: Enforcement powers

Legislative provision	Description
Section 169 and 170 of	A constable has powers of arrest, search and seizure in relation to
the Local Government	alcohol controls.
Act 2002	

Section 5: Offences and penalties

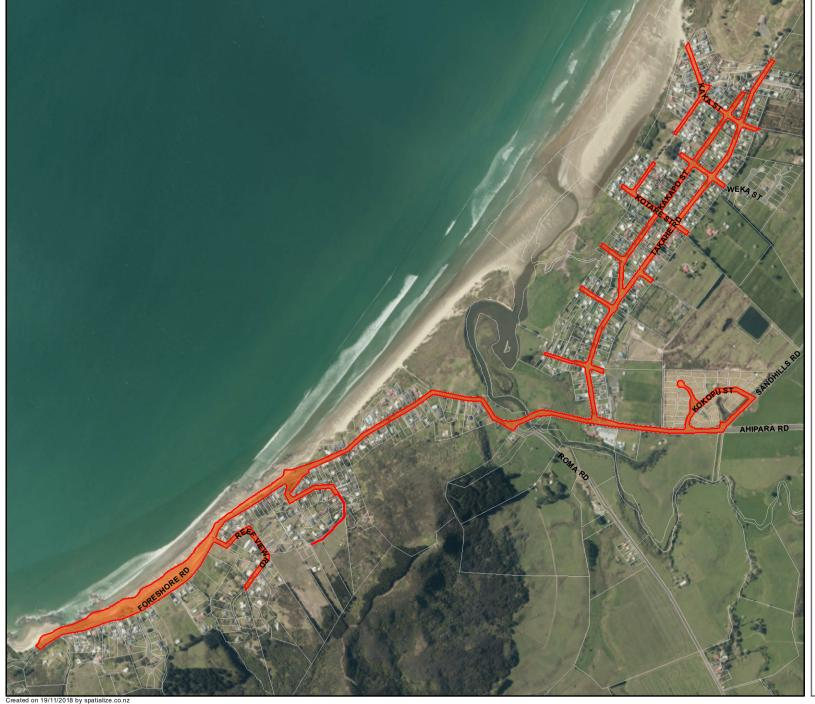
Provision	Description of offence	Maximum fine upon	Infringement fee
		conviction	
cl 4*	Breach of bylaw	n/a	\$250*

^{*}Local Government (Alcohol Ban Breaches) Regulations 2013

Section 6: Register of resolutions for permanent alcohol controls

General location description	Map number	Operative time	Decision date	Commencement date
Ahipara	1	24 hours, 7 days a week	13/12/2018	19/12/2018
Coopers Beach Reserve	2	24 hours, 7 days a week	13/12/2018	19/12/2018
Haruru Falls	3	24 hours, 7 days a week	13/12/2018	19/12/2018
Hihi Beach	4	7 days a week from 10pm to 10am except New Years Eve	13/12/2018	19/12/2018
Kaeo	5	24 hours, 7 days a week	13/12/2018	19/12/2018
Kaikohe	6	24 hours, 7 days a week	13/12/2018	19/12/2018
Kaitaia	7	24 hours, 7 days a week	13/12/2018	19/12/2018
Kawakawa	8	24 hours, 7 days a week	13/12/2018	19/12/2018
Kerikeri	9	24 hours, 7 days a week	13/12/2018	19/12/2018
Kohukohu	10	24 hours, 7 days a week	13/12/2018	19/12/2018
Lily Pond	11	24 hours, 1 December – 31 January	13/12/2018	19/12/2018

General location description	Map number	Operative time	Decision date	Commencement date
Moerewa	12	24 hours, 7 days a week	13/12/2018	19/12/2018
Okaihau	13	24 hours, 7 days a week	13/12/2018	19/12/2018
Omapere	14	24 hours, 7 days a week	13/12/2018	19/12/2018
Opononi	15	24 hours, 7 days a week	13/12/2018	19/12/2018
Paihia	16	24 hours, 7 days a week	13/12/2018	19/12/2018
Pukenui	17	24 hours, 7 days a week	13/12/2018	19/12/2018
Rawene	18	24 hours, 7 days a week	13/12/2018	19/12/2018
Russell	19	24 hours, 7 days a week	13/12/2018	19/12/2018
Taipa	20	24 hours, 7 days a week	13/12/2018	19/12/2018
Taupo Bay	21	24 hours, 7 days a week	13/12/2018	19/12/2018
Tokerau Beach	22	24 hours, 1 December – 31 January	13/12/2018	19/12/2018
Waipapa	23	24 hours, 7 days a week	13/12/2018	19/12/2018

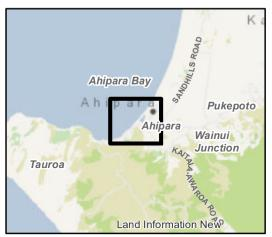


AHIPARA ALCOHOL CONTROL **AREA**



Alcohol Control Area

Operative Times: 24 hours, 7 days a week



(C) Crown Copyright Reserved.

Data sourced from Land Information New Zealand Data Service.

Licensed for re-use under the Creative Commons Attribution 4.0 International Licence.

The information in this map was derived from digital databases. Care was taken in the creation of this map, however, Far North District Council and its contactors cannot accept any responsibility for errors, omissions or positional accuracy. Not to be used for navigation.

Far North District Council Te Kaunihera o Tai Tokerau ki te Raki

A4 Scale: 1:14,000

125 250



COOPERS BEACH ALCOHOL CONTROL AREA



Alcohol Control Area

Operative Times: 24 hours, 7 days a week



(C) Crown Copyright Reserved.

Data sourced from Land Information New Zealand Data Service.

Licensed for re-use under the Creative Commons Attribution 4.0 International Licence.

The information in this map was derived from digital databases. Care was taken in the creation of this map, however, Far North District Council and its contactors cannot accept any responsibility for errors, omissions or positional accuracy. Not to be used for navigation.

Far North District Council Te Kaunihera o Tai Tokerau ki te Raki

A4 Scale: 1:1,500





HARURU FALLS ALCOHOL **CONTROL AREA**



Alcohol Control Area

Operative Times: 24 hours, 7 days a week



(C) Crown Copyright Reserved.

Data sourced from Land Information New Zealand Data Service.

Licensed for re-use under the Creative Commons Attribution 4.0 International Licence.

The information in this map was derived from digital databases. Care was taken in the creation of this map, however, Far North District Council and its contactors cannot accept any responsibility for errors, omissions or positional accuracy. Not to be used for navigation.

750 m

Far North District Council Te Kaunihera o Tai Tokerau ki te Raki

A4 Scale: 1:20,000

Created on 19/11/2018 by spatialize.co.nz

HIHI BEACH ALCOHOL CONTROL AREA



Alcohol Control Area

Operative Times: 7 days a week from 10pm to 10am except New Years Eve



(C) Crown Copyright Reserved.

Data sourced from Land Information New Zealand Data Service.

Licensed for re-use under the Creative Commons Attribution 4.0 International Licence.

The information in this map was derived from digital databases. Care was taken in the creation of this map, however, Far North District Council and its contactors cannot accept any responsibility for errors, omissions or positional accuracy. Not to be used for navigation.

Far North **■** District Council Te Kaunihera o Tai Tokerau ki te Raki

A4 Scale: 1:6,000





KAEO ALCOHOL CONTROL AREA



Alcohol Control Area

Operative Times: 24 hours, 7 days a week



(C) Crown Copyright Reserved.

Data sourced from Land Information New Zealand Data Service.

Licensed for re-use under the Creative Commons Attribution 4.0 International Licence.

The information in this map was derived from digital databases. Care was taken in the creation of this map, however, Far North District Council and its contactors cannot accept any responsibility for errors, omissions or positional accuracy. Not to be used for navigation.

Far North District Council Te Kaunihera o Tai Tokerau ki te Raki

A4 Scale: 1:10,000





KAIKOHE ALCOHOL CONTROL **AREA**



Alcohol Control Area

Operative Times: 24 hours, 7 days a week



(C) Crown Copyright Reserved.

Data sourced from Land Information New Zealand Data Service.

Licensed for re-use under the Creative Commons Attribution 4.0 International Licence.

The information in this map was derived from digital databases. Care was taken in the creation of this map, however, Far North District Council and its contactors cannot accept any responsibility for errors, omissions or positional accuracy. Not to be used for navigation.



A4 Scale: 1:16,000

125 250



Created on 19/11/2018 by spatialize.co.nz

KAITAIA ALCOHOL CONTROL **AREA**



Alcohol Control Area

Operative Times: 24 hours, 7 days a week



(C) Crown Copyright Reserved.

Data sourced from Land Information New Zealand Data Service.

Licensed for re-use under the Creative Commons Attribution 4.0 International Licence.

The information in this map was derived from digital databases. Care was taken in the creation of this map, however, Far North District Council and its contactors cannot accept any responsibility for errors, omissions or positional accuracy. Not to be used for navigation.

Far North **■** District Council Te Kaunihera o Tai Tokerau ki te Raki

A4 Scale: 1:20,000

500 0 125 250

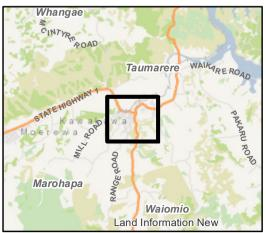


KAWAKAWA ALCOHOL CONTROL AREA



Alcohol Control Area

Operative Times: 24 hours, 7 days a week



(C) Crown Copyright Reserved.

Data sourced from Land Information New Zealand Data Service.

Licensed for re-use under the Creative Commons Attribution 4.0 International Licence.

The information in this map was derived from digital databases. Care was taken in the creation of this map, however, Far North District Council and its contactors cannot accept any responsibility for errors, omissions or positional accuracy. Not to be used for navigation.

Far North District Council Te Kaunihera o Tai Tokerau ki te Raki

A4 Scale: 1:10,000



KERIKERI ALCOHOL CONTROL **AREA**



Alcohol Control Area

Operative Times: 24 hours, 7 days a week



(C) Crown Copyright Reserved.

Data sourced from Land Information New Zealand Data Service.

Licensed for re-use under the Creative Commons Attribution 4.0 International Licence.

The information in this map was derived from digital databases. Care was taken in the creation of this map, however, Far North District Council and its contactors cannot accept any responsibility for errors, omissions or positional accuracy. Not to be used for navigation.

Tar North District Council Te Kaunihera o Tai Tokerau ki te Raki

A4 Scale: 1:18,000 500 m

0 125 250





KOHUKOHU ALCOHOL CONTROL AREA



Alcohol Control Area

Operative Times: 24 hours, 7 days a week



(C) Crown Copyright Reserved.

Data sourced from Land Information New Zealand Data Service.

Licensed for re-use under the Creative Commons Attribution 4.0 International Licence.

The information in this map was derived from digital databases. Care was taken in the creation of this map, however, Far North District Council and its contactors cannot accept any responsibility for errors, omissions or positional accuracy. Not to be used for navigation.

Tar North **▼** District Council Te Kaunihera o Tai Tokerau ki te Raki

Created on 19/11/2018 by spatialize.co.nz

A4 Scale: 1:6,000





LILY POND ALCOHOL CONTROL **AREA**



Alcohol Control Area

Operative Times: 24 hours, 1 December – 31 January



(C) Crown Copyright Reserved.

Data sourced from Land Information New Zealand Data Service.

Licensed for re-use under the Creative Commons Attribution 4.0 International Licence.

The information in this map was derived from digital databases. Care was taken in the creation of this map, however, Far North District Council and its contactors cannot accept any responsibility for errors, omissions or positional accuracy. Not to be used for navigation.

Far North District Council Te Kaunihera o Tai Tokerau ki te Raki

A4 Scale: 1:1,500



MOEREWA ALCOHOL CONTROL **AREA**



Alcohol Control Area

Operative Times: 24 hours, 7 days a week



(C) Crown Copyright Reserved.

Data sourced from Land Information New Zealand Data Service.

Licensed for re-use under the Creative Commons Attribution 4.0 International Licence.

The information in this map was derived from digital databases. Care was taken in the creation of this map, however, Far North District Council and its contactors cannot accept any responsibility for errors, omissions or positional accuracy. Not to be used for navigation.

Far North District Council Te Kaunihera o Tai Tokerau ki te Raki

A4 Scale: 1:8,000





OKAIHAU ALCOHOL CONTROL AREA



Alcohol Control Area

Operative Times: 24 hours, 7 days a week



(C) Crown Copyright Reserved.

Data sourced from Land Information New Zealand Data Service.

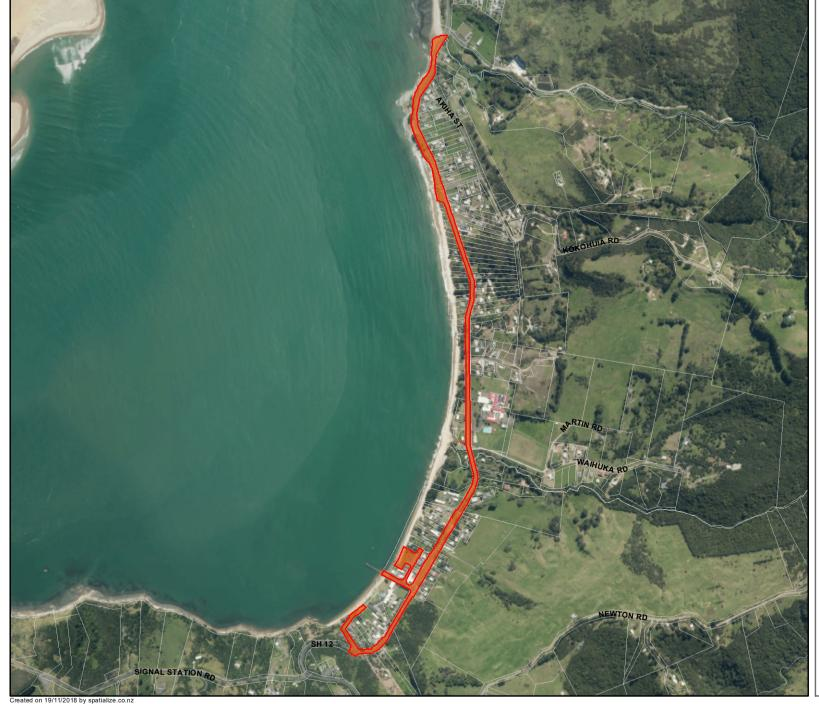
Licensed for re-use under the Creative Commons Attribution 4.0 International Licence.

The information in this map was derived from digital databases. Care was taken in the creation of this map, however, Far North District Council and its contactors cannot accept any responsibility for errors, omissions or positional accuracy. Not to be used for navigation.

Far North District Council Te Kaunihera o Tai Tokerau ki te Raki

A4 Scale: 1:6,000





OMAPERE ALCOHOL CONTROL AREA



Alcohol Control Area

Operative Times: 24 hours, 7 days a week



(C) Crown Copyright Reserved.

Data sourced from Land Information New Zealand Data Service.

Licensed for re-use under the Creative Commons Attribution 4.0 International Licence.

The information in this map was derived from digital databases. Care was taken in the creation of this map, however, Far North District Council and its contactors cannot accept any responsibility for errors, omissions or positional accuracy. Not to be used for navigation.

Tar North **▼** District Council Te Kaunihera o Tai Tokerau ki te Raki

A4 Scale: 1:14,000

125 250



OPONONI ALCOHOL CONTROL AREA



Alcohol Control Area

Operative Times: 24 hours, 7 days a week



(C) Crown Copyright Reserved.

Data sourced from Land Information New Zealand Data Service.

Licensed for re-use under the Creative Commons Attribution 4.0 International Licence.

The information in this map was derived from digital databases. Care was taken in the creation of this map, however, Far North District Council and its contactors cannot accept any responsibility for errors, omissions or positional accuracy. Not to be used for navigation.

Far North **■** District Council Te Kaunihera o Tai Tokerau ki te Raki A4 Scale: 1:8,000





PAIHIA ALCOHOL CONTROL AREA



Alcohol Control Area

Operative Times: 24 hours, 7 days a week



(C) Crown Copyright Reserved.

Data sourced from Land Information New Zealand Data Service.

Licensed for re-use under the Creative Commons Attribution 4.0 International Licence.

The information in this map was derived from digital databases. Care was taken in the creation of this map, however, Far North District Council and its contactors cannot accept any responsibility for errors, omissions or positional accuracy. Not to be used for navigation.

Far North District Council Te Kaunihera o Tai Tokerau ki te Raki

A4 Scale: 1:26,000 0 125 250 500 750 m



PUKENUI ALCOHOL CONTROL AREA



Alcohol Control Area

Operative Times: 24 hours, 7 days a week



(C) Crown Copyright Reserved.

Data sourced from Land Information New Zealand Data Service.

Licensed for re-use under the Creative Commons Attribution 4.0 International Licence.

International Licence.

The information in this map was derived from digital databases. Care was taken in the creation of this map, however, Far North District Council and its contactors cannot accept any responsibility for errors, omissions or positional accuracy. Not to be used for navigation.

Far North District Council Te Kaunihera o Tai Tokerau ki te Raki

A4 Scale: 1:3,000

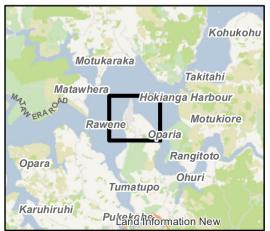


RAWENE ALCOHOL CONTROL AREA



Alcohol Control Area

Operative Times: 24 hours, 7 days a week



(C) Crown Copyright Reserved.

Data sourced from Land Information New Zealand Data Service.

Licensed for re-use under the Creative Commons Attribution 4.0 International Licence.

The information in this map was derived from digital databases. Care was taken in the creation of this map, however, Far North District Council and its contactors cannot accept any responsibility for errors, omissions or positional accuracy. Not to be used for navigation.

Far North District Council Te Kaunihera o Tai Tokerau ki te Raki A4 Scale: 1:12,000





RUSSELL ALCOHOL CONTROL AREA



Alcohol Control Area

Operative Times: 24 hours, 7 days a week



(C) Crown Copyright Reserved.

Data sourced from Land Information New Zealand Data Service.

Licensed for re-use under the Creative Commons Attribution 4.0 International Licence.

The information in this map was derived from digital databases. Care was taken in the creation of this map, however, Far North District Council and its contactors cannot accept any responsibility for errors, omissions or positional accuracy. Not to be used for navigation.

Far North District Council Te Kaunihera o Tai Tokerau ki te Raki

A4 Scale: 1:15,000

125 250





TAIPA ALCOHOL CONTROL **AREA**



Alcohol Control Area

Operative Times: 24 hours, 7 days a week



(C) Crown Copyright Reserved.

Data sourced from Land Information New Zealand Data Service.

Licensed for re-use under the Creative Commons Attribution 4.0 International Licence.

The information in this map was derived from digital databases. Care was taken in the creation of this map, however, Far North District Council and its contactors cannot accept any responsibility for errors, omissions or positional accuracy. Not to be used for navigation.

Far North District Council Te Kaunihera o Tai Tokerau ki te Raki

A4 Scale: 1:6,000



Created on 19/11/2018 by spatialize.co.nz

TAUPO BAY ALCOHOL CONTROL AREA



Alcohol Control Area

Operative Times: 24 hours, 7 days a week



(C) Crown Copyright Reserved.

Data sourced from Land Information New Zealand Data Service.

Licensed for re-use under the Creative Commons Attribution 4.0 International Licence.

The information in this map was derived from digital databases. Care was taken in the creation of this map, however, Far North District Council and its contactors cannot accept any responsibility for errors, omissions or positional accuracy. Not to be used for navigation.

Far North **■ District Council** Te Kaunihera o Tai Tokerau ki te Raki A4 Scale: 1:6,000





TOKERAU BEACH ALCOHOL CONTROL AREA



Alcohol Control Area

Operative Times: 24 hours, 1 December - 31 January



(C) Crown Copyright Reserved.

Data sourced from Land Information New Zealand Data Service.

Licensed for re-use under the Creative Commons Attribution 4.0 International Licence.

The information in this map was derived from digital databases. Care was taken in the creation of this map, however, Far North District Council and its contactors cannot accept any responsibility for errors, omissions or positional accuracy. Not to be used for navigation.

Far North **■** District Council Te Kaunihera o Tai Tokerau ki te Raki

A4 Scale: 1:16,000 125 250 500 m



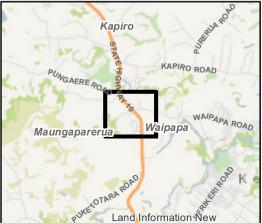


WAIPAPA ALCOHOL CONTROL **AREA**



Alcohol Control Area

Operative Times: 24 hours, 7 days a week



(C) Crown Copyright Reserved.

Data sourced from Land Information New Zealand Data Service.

Licensed for re-use under the Creative Commons Attribution 4.0 International Licence.

The information in this map was derived from digital databases. Care was taken in the creation of this map, however, Far North District Council and its contactors cannot accept any responsibility for errors, omissions or positional accuracy. Not to be used for navigation.

Far North District Council Te Kaunihera o Tai Tokerau ki te Raki

A4 Scale: 1:8,000

