



Hakihea December 2023 / Kohitātea January 2024

Want to get out on the water? We've got you covered.

Far North District Council maintains 27 boat ramps and jetties around the district, providing residents and visitors year-round access to our beautiful harbours and bays. The map below shows the location of each

boat ramp and some of our jetties. You can find a full list of these facilities on our website. Go to www.fndc.govt.nz and search for 'Maritime facilities'. Just like the map below, the website

details amenities at each boat ramp and jetty, including parking for cars and trailers, fuel supplies, public toilets and an ease-of-use rating to help you decide which facility is best for you.

BOAT RAMPS AND AMENITIES



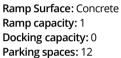
Paua jetty



Unahi Wharf

Upper Far North













Pukenui

Ramp Surface: Concrete Ramp capacity: 1 Docking capacity: 4 Parking spaces: 10





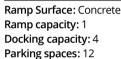


Unahi

Ramp Surface: Concrete

Doubtless Bay

Mangōnui/ Mill Bay





Taipā

Ramp Surface: Concrete Ramp capacity: 3 Docking capacity: 2 Parking spaces: 20



Ramp capacity: 2 Docking capacity: 0 Parking spaces: 10

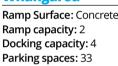
Ramp Surface: Concrete

Whangaroa

Tōtara North



Whangaroa











Pukenui Wharf

Ramp capacity: 1 Docking capacity: 2 Parking spaces: 20



Ōpito Bay

Kaikohe

Waipapa 🛬

Bay of Islands

Ōpito Bay

Ramp Surface: Concrete Ramp capacity: 1 Docking capacity: 0 Parking spaces: 16











Ramp Surface: Concrete Ramp capacity: 1 Docking capacity: 2 Parking spaces: 24



Russell

Ramp Surface: Concrete Ramp capacity: 1 Docking capacity: 0 Parking spaces: 15





Hokianga

Hōreke

Ramp Surface: Concrete Ramp capacity: 1 Docking capacity: 3-4 Parking spaces: 5



Kohukohu

Ramp Surface: Concrete Ramp capacity: 1 Docking capacity: 3 Parking spaces: 5











Ramp capacity: 1









Waitapu

Kaitāia

Kohukohu

Ōmāpere

___ letty

Rangitoto/

Windsor Landing









Public toilet nearby