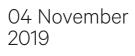
Kawakawa. Township Plan. Northland Townships.

LST.1876 Land. People. Culture. Isthmus.









Acknowledgements.

The design team collaboration for this project includes Isthmus, Flow Transportation and DVQS, alongside our Northland collaborators Kaihuna, Ākau Studio (based in Kaikohe), and Matakohe (based in Whangarei).

The design team wish to thanks the Kawakawa Community Focus Group for their contribution to the 'Enquiry by Design process, and the Far North District Council (FNDC) representatives for their support through the workshops and review process.



_

Far North District Council Te Kaunihera o Tai Tokerau ki te Raki










Isthmus.



Document record

Issue	Revision	Author	QA	Date
Draft	A	ТВ	НК	07.08.2019
Final Draft	В	ТВ	HK	13.09.2019
Peer Review	С	ТВ	НК	24.10.2019
Final	D	ТВ	НК	04.11.2019

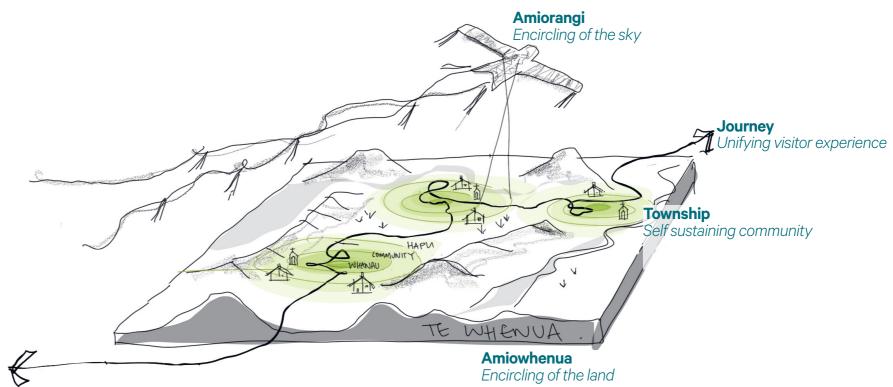


Final



Contents.

1. Executive Summary.	7
Executive Summary.	8
Improvement Project Timeline.	14
Kawakawa Improvement Plan.	15
2. Pūtake.	
Project Origins & Purpose.	17
Programme/Project Context.	19
Problem Definition.	21
3. Design kawa.	
Process.	27
Township Plan Process.	28
Approach.	31
Imagine.	33
Create.	35
Prioritisation Principles.	36
4. Kaupapa.	
Improvement Plans.	39
Overarching Themes.	41
Kawakawa Improvement Plan.	46
Delivery Plan Summary.	47
5. Mauri.	
Measures, Benefits and Outcomes.	73
Mauri.	75
Delivery Plan.	86
Environmental and Social Risk.	94
The Way Forward.	98
6. Appendices.	103







Final



Introduction.


"We live in paradise But we don't know it

We live in paradise But we constantly destroy it."

Hundertwasser.














Isthmus.

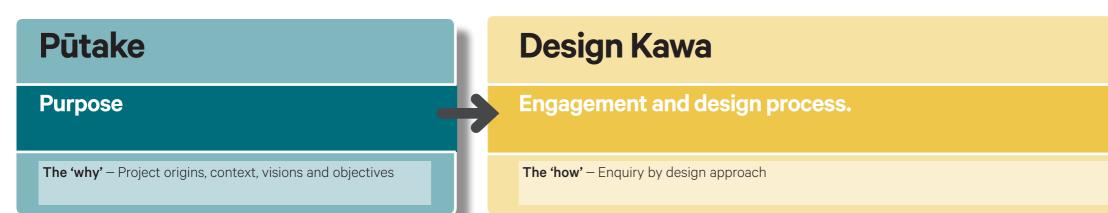
vnship Plan | NZTA | November 4, 2019



Isthmus.

Summary.

Executive Summary.



Pūtake. Purpose.

The Township Plans identify projects that have potential to bring mutual benefit to the community and visitors to Kawakawa. This guides investment that will enhance amenity and function in order to elevate the visitor experience and promote 'stop, stay and spend'. It is anticipated that the Township Plans could be used to support future funding applications, as well as for Council planning, work programmes and District Plan Review. They can also be used by the communities themselves to visualise, support and even lead community projects.

Strategic investment in the transport system is a key enabler to broaden Northland's destination appeal and increase visitor spend, while creating safer, stronger and healthier connections for communities. The Twin Coast Discovery Route (TCDR) is an integral connector for the communities whose businesses and jobs are related to tourism, and who use the network for business, leisure and commuting on a daily basis.

The Northland Economic Action Plan (NEAP) recognises the Twin Coast Discovery Route as a key tool for unlocking regional economic growth. The aim is to tilt investment north and northwest, to make the most of tourism opportunities. Success will come from close collaboration between all project partners with a coordinated commitment to securing funding and implementation.

Design Kawa. Process.

The Kawakawa Township Plan has been developed through an 'Enguiry by Design' process with a Community Focus Group over the course of two full day workshops in May and June 2019, and tested through an open community drop in session in June 2019. The Township Plan captures what is important to the community about their town, and priorities for improvement projects within a 'key moves' vision framework. It provides a spatial representation of priority improvement projects to assist with a coordinated approach to investment.

A 'Design Kawa' approach has been developed through consideration of the big scale networks and connections between townships along the 800km Twin Coast Discovery Route in an Urban Landscape Design Framework (ULDF), and at the local scale by building on community-led placemaking and development initiatives (Kawakawa Hundertwasser Memorial Park NZ Management Plan 2012/2014, Te Hononga/ Hundertwasser Visitor Centre, Te Papa Paorooro Echoing Wetlands partnership project, and Kawakawa Community Development Plan (under development). The Kawakawa Hundertwasser Park Charitable Trust has been set up to develop the park and visitor centre. The Township Plan considers place, identity and function from a community perspective, and opportunities to 'stop, stay and spend' from a visitor perspective within a mutual benefit framework of 'Tumatanui (What is shared/public focus) and Tūmataiti' (What is held/internal focus).

Kawakawa is linked to Northland journeys by the Twin Coast Discovery Route (TCDR), and will be boosted by strategic investment in Northland Townships along the TCDR through a partnering approach between the

community.

WAKA KOTAH

In attempting to understand the user experience of visitors (both domestic and international), there is a need to first understand the local experience and challenges faced with everyday travel, work and wellbeing. The key problems looked at in the Kawakawa Township Plan are:

- the community
- to move around.

Twin Coast Discovery

lsthmus.



NZ Transport Agency (NZTA), Councils, Iwi Hapū, Northland Inc. and the

 How to promote destination appeal and amplify the visitor experience, without compromising environmental or social wellbeing outcomes for

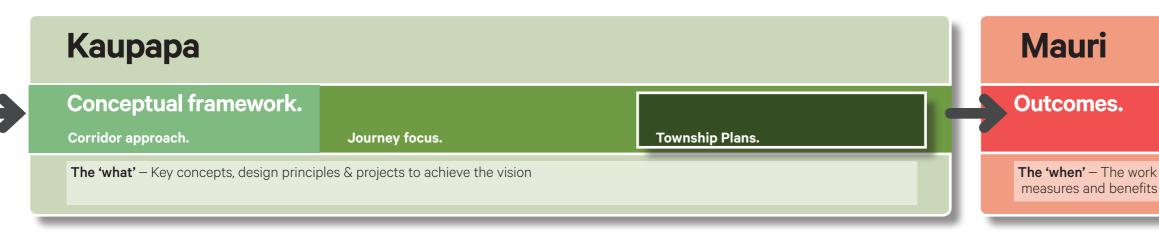
· How to reduce vehicle speeds and conflicts with heavy vehicles through the town, making it safe and easy for pedestrians and cyclists

• With under-investment being a broad issue across Northland, identifying what type of investment is the key focus for this township, in order to uplift the level of consistent service for visitors and the community and step beyond 'business as usual'.

• How to achieve resilient, enduring and transformative outcomes while acting on immediate and basic needs for safety, maintenance and tangible 'early implementations' that signal positive change.

 How to leverage opportunities at a journey and network scale- using big connectors and economies of scale-like walkways and cycleways, water travel and services, heritage and cultural trails.

Executive Summary.



Kaupapa. Framework.

Not all of the improvement projects identified in this Township Plan are related to roading specifically, but the TCDR creates the potential for investment in predominantly public spaces that unlock destination and communal appeal- such as streets and roads, parks and civic spaces, waterfronts and cycleways, and strategic attractions. Managing safe speeds through townships with low cost, low risk improvements to safety, movement and access for pedestrians, cyclists and communities are a priority.

Improvement projects are identified for Kawakawa that will accelerate positive change, while preserving and amplifying the unique natural, historical and built environment. These projects will:

- promote 'mutual benefit' for visitors and community, and
- catalyse change and spark innovation that connects with place and identity, and/or
- carry momentum to grow existing initiatives, and/or
- change or improve the function of public infrastructure.

Improvement projects are grouped into three categories or themes:

Journey — Predominantly infrastructure projects that improve state highway and local roads, with a focus on safe systems design, and speed management 'toolbox' interventions that help to reduce vehicle speed and conflict, promote safe walking and cycling, and assist with directions and wayfinding.

Landscape — Environmental and ecological restoration projects that promote healthy waterways and climate change resilience, and local walking and cycling or water based trails that provide new experiences and connections.

Destination — Communal public spaces and attractions that have appeal for both visitors and locals, such as civic and cultural hubs, recreation and play spaces, information and education, events and festivals, shopping and hospitality.

Mauri, Outcomes.

WAKA KOTAH

The improvement projects identified are both large and small — they are packaged in a way that achieves a mix of 'low cost, low risk' interventions for early implementations, and longer term transformative projects that will require further design and feasibility investigations. Improvement projects are staged across short term (1–3 year), medium term (3–5 year) and long term (5-10 year) timelines, with consideration for independencies. Priorities reflect community aspirations, balanced with technical and funding considerations that will archive multiple benefits and wellbeing outcomes for communities.

The Township Plans are a starting point for investment, based on the understanding that the Plans, and the improvements they promote, have been identified through an 'Enquiry by Design' process with community and council representatives. The NZ Transport Agency and Councils will take a lead role in making decisions around how to finance and implement the projects and partnership opportunities which they own, as appropriate. In particular, this requires a collaborative approach with Treaty Partners to build opportunity and commitment to matauranga maori outcomes that uplift lwi/ hapū values and support communities.

Initiatives identified within the Township Plans may be funded by the Transport Agency from the National Land Transport Fund (NLTF), by Council's or using contributions from the Provincial Growth Fund (PGF). It is possible that delivery of the plans will be funded from multiple sources. The Township Plans provide information from which the Transport Agency, MBIE and Councils can make funding and priority decisions for investment.

The 'when' - The work programme, priorities,

Executive Summary.

Themes, Clusters, and Ideas.

Kawakawa was one of eight townships selected by the Transport Agency through the TCDR Programme Business Case consultation workshops, where stakeholders identified priorities for towns based on common issues and attributes, and opportunities to leverage other strategic initiatives to tilt investment westward.

The 'Enquiry by Design' process identified broad overarching themes common to Northland townships and townships, sharing the same geographical area and transport networks. This process has given us further clues to problems and opportunities for Kawakawa that might be addressed at different scales. All of these themes need to be considered holistically in order to achieve regenerative and sustainable outcomes for Kawakawa that contribute to self-sufficiency and wellbeing.

Kawakawa/Moerewa Cluster.

The townships clustered on the 'Tourism Byway' in the heart of Ngāpuhi and Ngāti Hine rohe that interact with Pou Herenga Tai, Northlands Twin Coast Cycle Trail present some similar problems and opportunities. Moerewa and Kawakawa have the potential to better support and enrich the journey experience of the cycle trail with Ngāpuhi and Ngāti Hine stories, services and attractions. The potential for significant volumes of heavy freight to move to a rail alternative could be a game changer for these towns. At the same time the services and community networks between these towns could be strengthened by improvements to multi-modal transport systems (i.e. the tourism byway, rail and the cycle trail). Housing, education and employment problems could be addressed collectively across these towns if supported by growth policy and infrastructure investment. The Twin Coast Cycle Trail provides significant latent potential for mutual benefit and uplift- contributing to both visitor industry and community recreation and wellbeing. Kawakawa Township.

WAKA KOTAH

Kawakawa is a small town located at the junction of SH11 and SH1, servicing a population of approximately 1218 people (based on 2013 Census data). It is often referred to as the 'gateway to the Bay of Islands', and visitors travelling north typically stop at the rest area. Kawakawa is prone to flooding in low lying areas, which makes sense given the extensive wetlands that supported early flax trade in the area. It is a town of bridgescrossing the streams and wetlands on approach to the town, including the well known '3 hump bridges' at the western approach which are part of the identity of Kawakawa, as well as an obvious road safety issue. The Hundertwasser toilets are an unusual visitor attraction that Kawakawa is well known for. Hundertwasser's design influence and environmental philosophies are expressed in the streetscape and in the evolution of Te Hononga visitor centre and Kawakawa Hundertwasser Park- a community led project and partnership with Ngāti Hine. Pou Herenga Tai- Twin Coast Cycle Trail, runs through the mainstreet of Kawakawa, as does the Vintage Railway and the heavy vehicle route along State Highway one. The mainstreet railway is a unique attraction, but the multi-modal transport conflicts are a safety concern, particularly during peak tourism season when traffic queues through the mainstreet are common.

Themes. ULDF.



Problems.

TCDR PBC.

Problem 2. Variability in the customer level service of the TCDR and key Northland Journey fails to meet the resilience, safety and road amenity expectation of all users.





Improvement t	heme
Place	Publ Com
Movement	Con Way
Experience	Park Plac attra





es

olic realm and open space, mmunity heart, Legible town

nnections, Safety and access, yfinding

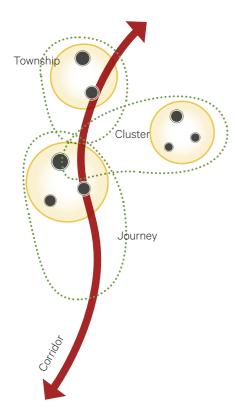
king and convenience, ces to stop, stay, spend, Local ractions and explorations





GROWTH

Executive Summary.

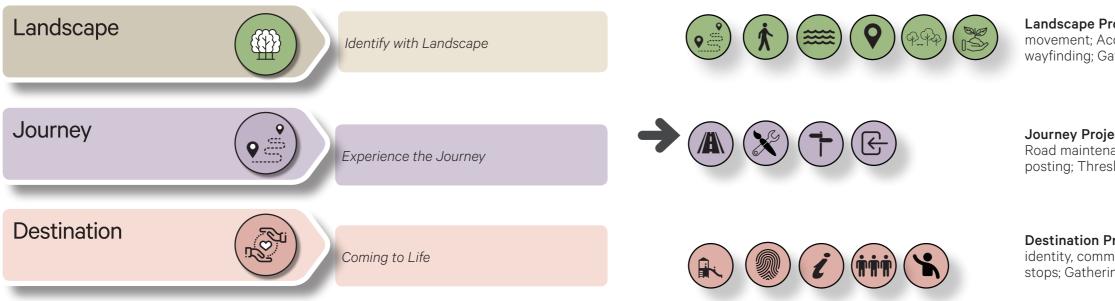


Investment Objectives.

Township Plans. (Enquiry by design)

Improvement Projects.

'Toolkit' Examples.





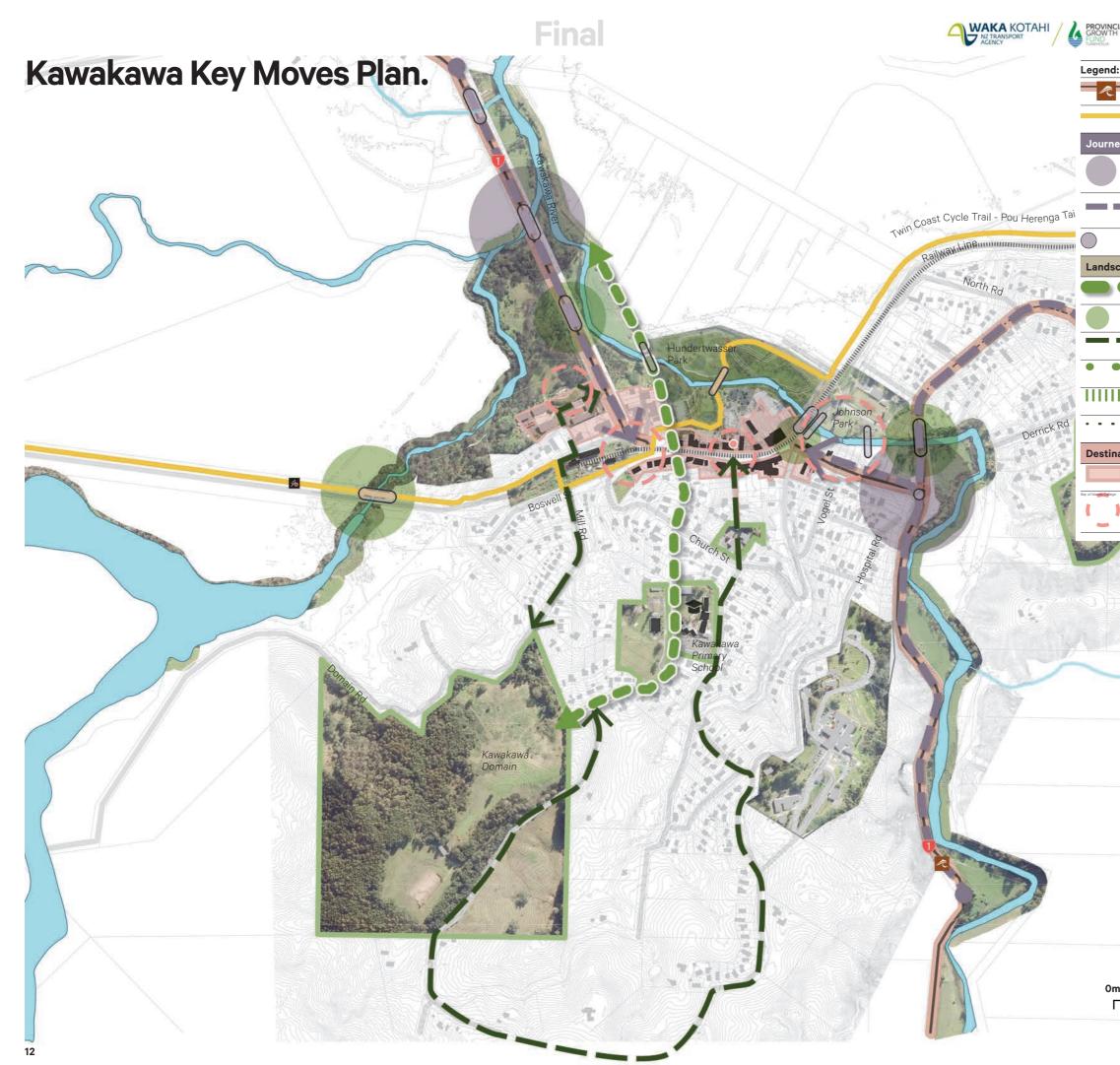


Isthmus.

Landscape Projects: Cycling and trails; Ease of pedestrian movement; Access to the water; Markers, artwork and wayfinding; Gathering amenities; Environment and ecology.

Journey Projects: Roading, safety and speed management; Road maintenance and improvements; Directions and sign posting; Thresholds and gateways.

Destination Projects: Parks, sports and events; Experience, identity, community and business; Information and rest stops; Gathering places; Visitor facilities.



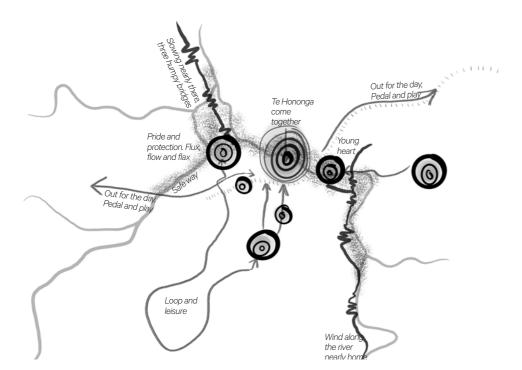
Twin Coast Discovery



d: Key M	oves.
2	Twin Coast Discovery Route/Tourism Byway
	Twin Coast Cycle Trail - Pou Herenga Tai
ney	
	Natural threshold and gateway
→	Slowing the journey
	Journey nodes and markers
scape.	
	Green spine or parkway stitch
	Landscape nodes and markers
-	Complete loops and landscape trails
• •	Access the water
	Accessible healthy edge
• •>	Landmarks and views
ination	
	Compact centre
	Attractors and hubs
	30m 160m 400m

Kawakawa Township Plan | NZTA | November 4, 2019

Vision and Objectives.



Kawakawa Community Key Moves Sketch Map.

Key Move 1

Identify with landscape

Final

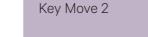
Te Papa Pāorooro – the echoing wetlands.

Healthy awa, a celebration of water and flow

Vitality and wellbeing of people and ecosystems

Revealing stories from past to present

Markers in the landscape and linked up trails



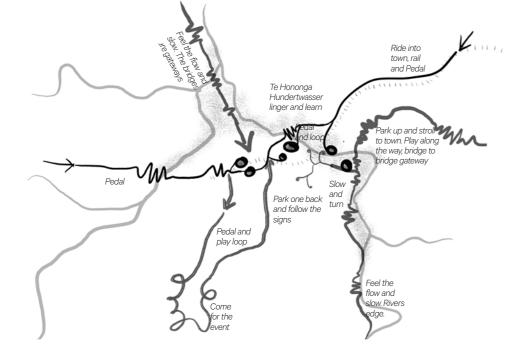
Experiencing the journey

Weave the Threads.

Unlock natural gateways

Direct and manage flow (vehicles, cyclists, parking, pedestrians)

Generous welcome and clear orientation







Kawakawa Visitor Key Moves Sketch Map.

Kawakawa Township Plan | NZTA | November 4, 2019



WAKA KOTAHI



Key Move 3

Coming to life

Te Hononga, join and connect.

Whānaungatanga and Manaakitanga, family and sustenance

Inclusive spaces for visitors and community

Vibrancy, variety, events and activation



Plan



Improvement Project Timeline.

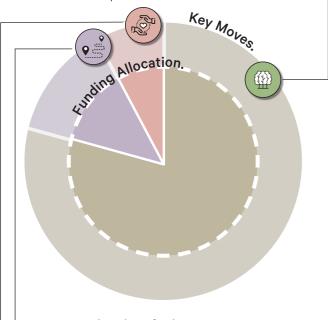
Short Term.

Early implementations. 0-3 Years.

Identify with landscape.

Te Papa Pāorooro – the echoing wetlands.

- Wetland and stream restoration weed removal, flood works and planting
- Te Mirumiru boardwalk and pou markers
- Street trail wayfinding markers and planting
- Twin Coast cycle trail re-routed through park
- Threshold pou markers



Experiencing the journey.

Weave the Threads.

- SH1 three bridges speed management interventions, signage and planting
- 'Welcome' gateway signage

Coming to life.

Te Hononga, join and connect.

- Bob Thomas Park new playspace
- Basketball court and water access Johnson Park
- Domain mountain bike and walking trails, weed clearance and planting

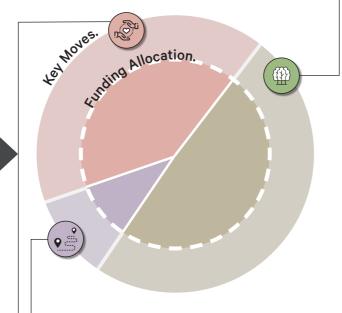
Mid Term. Mid Term Gains. 3-5 Years.

Identify with landscape.

Te Papa Pāorooro - the echoing wetlands.

Final

- Te Papa Pāorororo wetland and stream restoration, weed removal and planting • Street trail wayfinding markers and planting
- New footpath connection to Te Mirumiru
- New bridge for Twin Coast cycle trail in Park
- Threshold pou markers



Experiencing the journey.

Weave the Threads.

- Twin Coast cyle trail re-route beside Rail Hub
- SH1 mainstreet speed management interventions and intersection upgrade
- Two new pedestrian crossings and one disestablished on the mainstreet
- Rail warning signs and footpath extension to Johnson Park

Coming to life.

Te Hononga, join and connect.

- Skatepark Johnson Park
- Mainstreet pou markers and footbridge artworks/planting
- Domain entrance, planting, toilets and bike pump track

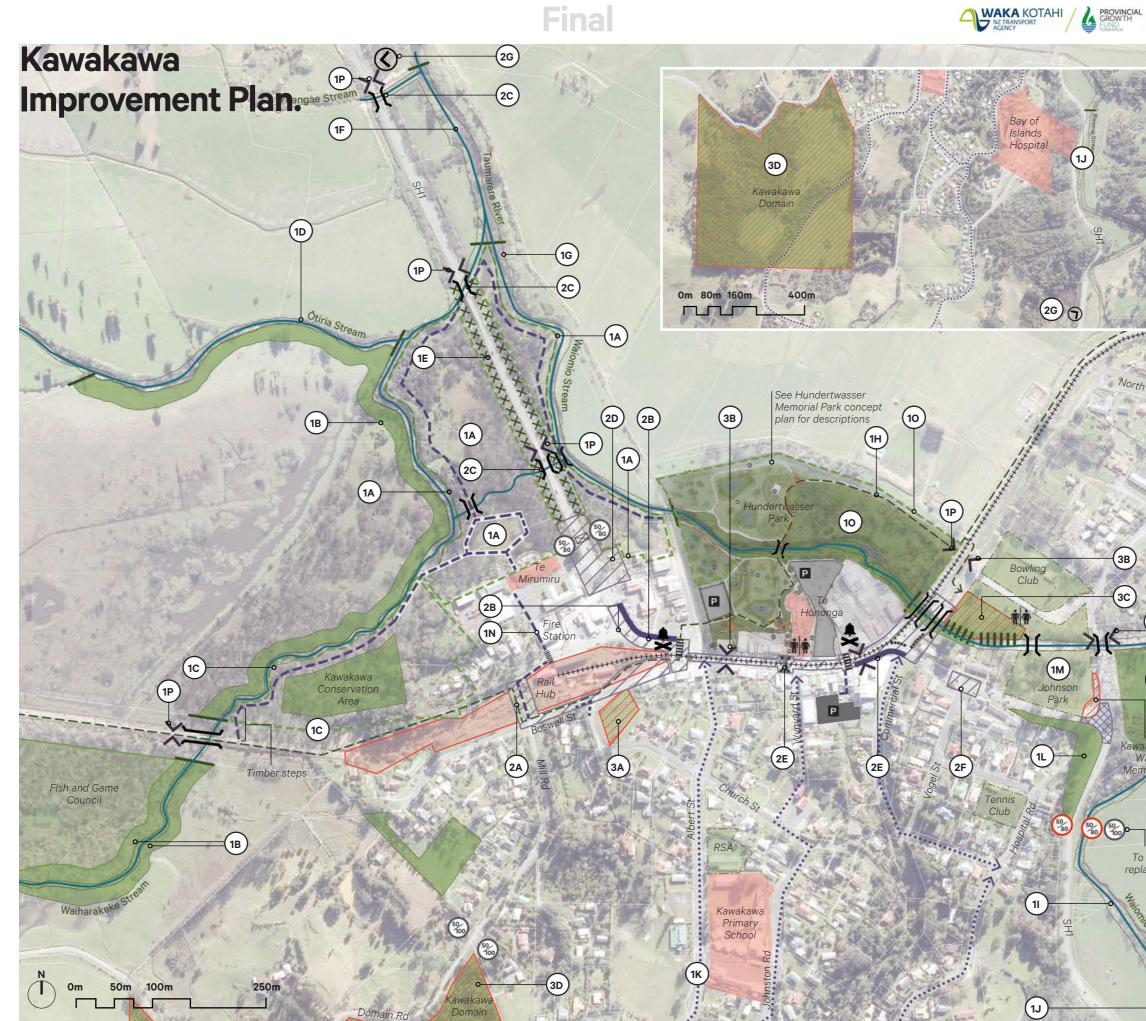




Isthmus.

Plan reference Number LANDSCAPE	Name	
LANDSCAPE		
1A	Wetland Restoration	
	Wetland Restoration	
1B		
1C	Wetland Restoration	
1D	Stream Restoration	
1E	SH1 Corridor Three Bridges – enhancement planting.	
1F	Stream Restoration	
1G	Stream Restoration	
1H	Hundertwasser Pk (excluding cycleway)	
11	Stream Restoration	
1J	Stream Restoration	
1К	Domain Hikoi/Street Walk -wayfinding.	
1L	Bank Planting SH1/SH11 Intersection.	
1M	Johnson Park – exotic tree removal and native replanting.	
1N	Te Mirumiru to Station Road Fire Station rear yard walkway.	
10	Cycle Link Hundertwasser Park	
1P	Pou Markers	
JOURNEY		
2A	Cycleway Rail Crossing, Boswell St and Gillies St to SH1 walkway establishment and upgrade.	
2B	Old Whangae Road SH1 intersection adjustment, Pedestrian and cycle crossing, south bound surface treatment.	
2C	Three Bridges speed management – Hundertwasser themed painting or similar treatment.	
2D	Speed management – provide edge definition – planting and/or buildings, signs – raised threshold.	
2E	Existing Pedestrian Crossing dis-establishment, new crossing, bus parking area upgrade.	
2F	Vogel St/SH1 turning to/from hospital - road marking/surface treatment.	
2G	North and South gateway signage – before Three Bridges and Waiomio (near Oyster Shop) .	
DESTINATION		
3A	Bob Thomas Park and play space upgrade.	
3B	Mainstreet Pou and bridge artwork expressing Ngāti Hine through art.	
3C	Johnson Park youth focus upgrades – establish skatepark and youth 'play' space.	
3D	Kawakawa Domain destination upgrades – walking, cycle trail, sports, events.	

Kawakawa Township Plan | NZTA | November 4, 2019



Twin Coast Discovery

andscape	Improvements.
	Existing reserve
	Environmental restoration/planting area
xxxx	Road edge restoration/planting
11111	Water access
	Pou Herenga Tai - Twin Coast Cycle Trai
ourney Im	provements.
$\boldsymbol{\times}$	Pou markers
$\langle \! \rangle$	Welcome signage
$\langle \cdot \cdot \rangle$	Walkway and cycleway links
	Road lane surface friction (NZTA P25 & P33 Stds)
	Roll over or standard kerbs
	New footpath connections
	Boardwalk
	Existing zebra crossing
	New rasied zebra crossing
	New raised table
	Road corridor upgrades
XXXX	Intersection upgrade (by options)
Ť Ť	Existing public toilets
30	Existing speed signage
30	Proposed/relocated speed signage - subject to necessary approvals
	Railway
*	Proposed railway bells
estination	Improvements.
	Park upgrade/play activity
	School/campus/community
IIII	Parks/recreation areas
P	Proposed off street parking
P	Existing off street parking

Isthmus.

(1M)

1P

To be replaced







The Twin Coast Discovery Route.

The Twin Coast Discovery Highway is an 800km scenic touring route of both the east and west coasts of Northland. The circular route is designed to connect with key tourist attractions and infrastructure. The Twin Coast Discovery Route (TCDR) is a key element to the region's tourism strategy and economic development plan.

The Twin Coast Discovery Route Programme Business Case (PBC) recognises that Northland is not making the most of its tourism and visitor appeal. The visitor industry thrives in isolated pockets on the eastern side of Northland over summer, but destination appeal and visitor spend outside this area and season is diminished.

This diagram below shows the specific work areas for each of the four work streams that are included in this first iteration of the Action Plan.

Northland Twin Coast Discovery Route Township Plans, Contract Number 2018456. P 15. 1st November 2018.







Twin Coast Discovery

Isthmus.

Kawakawa Moerewa WHANGAREI Matakana Whangaparaoa Township Plan | NZTA | November 4, 2019 Kawakawa

Programme/Project Context.

Purpose of the ULDF.

The purpose of the Urban Landscape Design Framework (ULDF) is to understand and acknowledge:

- The character areas, landmarks, features and attractions along the journey at a landscape scale;
- The clustering relationship between townships and stopping places, and spatially where the key networks, connections and communities are best integrated;
- The potential for servicing the tourism sector, what is unique about each place, and the types of initiatives that are appropriate for each type of town.

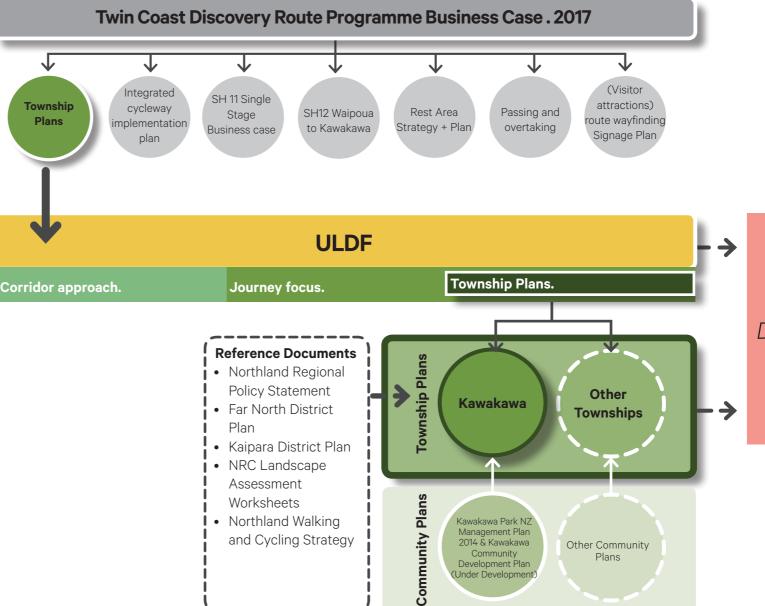
Purpose of the Township Plan.

Township Plans are needed to guide investment that will enhance township amenity and function, to attract visitors and encourage them to stop and spend money in the community.

For each township, spatial function, movement and place initiatives will strengthen public realm and open space. These placemaking moves position the specific development opportunities in each town and build on community led development plans and placemarking initiatives already underway. Improving safety, accessibility, attractiveness and convenience of stopping and gathering places will help unlock and enable new opportunities for growth.

Audience - Who is it for?

The Township Plan is primarily for funding application prioritisation purposes, to be used by local authorities to support future funding requests and strategic planning. Local authorities may seek funding from the Provincial Growth Fund (PGF), National Land Transport Fund (NLTF), Tourism Investment Fund (TIF), Council Long Term Planning (LTP) Sponsorships and other sources. The Township Plan also informs the Far North District Plan Review and will be referenced by the Far North District Council (FNDC). It is also a document for the community to continue to advocate for and effect change locally.







Isthmus.

FNDC District Plan Reviews

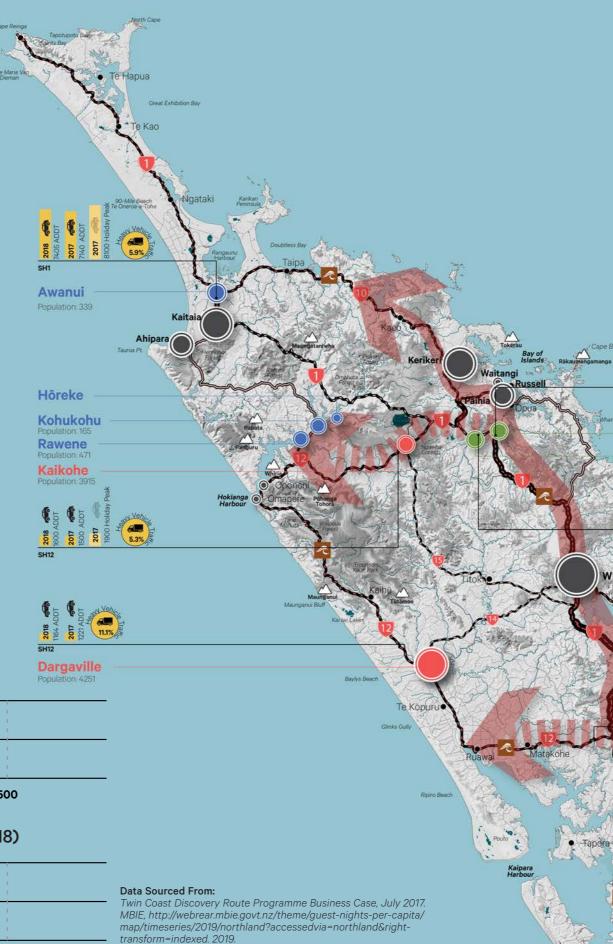


Problem Definition. The TCDR Programme **Business Case (PBC).**

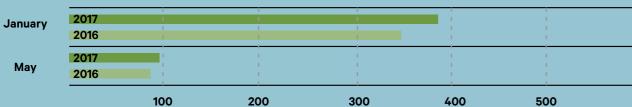
Legend.	
	10,000-50,000 Average Vehicle Count Per Day
	5,000-10,000 Average Vehicle Count Per Day
	<5,000 Average Vehicle Count Per Day
	High Volume Road - Road Classification
	National - Road Classification
	Regional - Road Classification
	Primary Collector - Road Classification
	Secondary Collector - Road Classification
	Arterial - Road Classification
	Highway - Road Classification

Twin Coast Discovery Route Programme Business Case, July 2017.

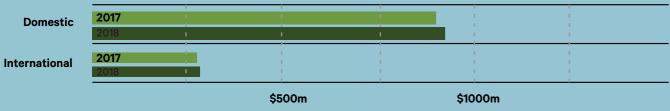
NZTA, State highway volumes by region, https://www.nzta.govt.nz/resources/statehighway-traffic-volumes/ October 2019.



Guest Nights - Quarterly in Northlands



MBIE Domestic vs International Expenditure in Northland (2018)





Twin Coast Discovery

Isthmus.

Kawakawa Moerewa 6 5 6 2018 3600 2017 7.6% WHANGAREI Matakana Varkworth

> -Whangaparaoa Kawakawa Township Plan | NZTA | November 4, 2019





Problem Definition. The TCDR Programme Business Case (PBC).

NEAP- Economic Growth Activity.

Currently Northland includes disparities between east and west, and in particular the low population and geographical remoteness of the western and northern part of Northland show high deprivation and unemployment, low income, population decline, and poorer educational outcomes. Communities are becoming fragmented as many young people are moving away to find long term opportunities in urban areas. Identifying transport as an enabler for visitor industry opportunities along the TCDR will help address Northland's current socio-economic outlook in response to the Tai Tokerau Northland Economic Action Plan (NEAP) by attracting visitors to the west and far north of Northland. Most importantly, the solutions for townships must embrace sustainable Māori cultural frameworks and cultural expressions that empower hapū and support whānau, and lead to mutual benefit in order for communities to thrive.

The TCDR Programme Business Case (PBC).

Two key problems are addressed in the TCDR Programme Business Case (PBC) and provide the context and overarching objectives for the Township Plans. The TCDR programme aims to tilt investment north and north-west, and provides an investment map for the types of options that holistically will provide the greatest benefit to the region, including walking and cycling networks, wayfinding and visitor information, and road network considerations such as stopping places, safety and resilience. The project improvements identified in the Township Plans contribute to this picture of investment, but do not singularly provide all the puzzle pieces.

Problem 1: Destination appeal

The destination appeal of Northland's visitor industry is focused in a few locations and only at some times of the year, which is a lost economic opportunity for all of Northland.

The evidence confirms;

- · Northland has a strong visitor economy with significant opportunity for additional economic growth
- Northland has regional dispersal issues and diminished destination appeal outside of key tourist areas of Whangarei, Kerikeri and Bay of Islands.
- Clear seasonality issues (*), which is a lost economic opportunity for the region.

*Visitor numbers are much lower than other regions outside of peak periods. Domestic tourists account for approximately 70% of the visitor spend, with the peak season coinciding with extended holidays throughout the Christmas and long weekends in January/February. Job opportunities in the off-peak season are low and it can be difficult for businesses to stay afloat in the winter.

Key considerations for the PBC:

- Focus on options that develop economic opportunities on the west coast and the far north outside of the key tourist areas and support the key Northland Journeys
- Focus on options that develop the visitor industry outside of peak seasons
- Add the visitor bar graph diagram here/ associated with this text if layout works

Problem 2: Transport level of service

of all users. The evidence base suggests:

- Resilience, safety and amenity issues are the key level of service parameters for TCDR customers
- The majority of the network has appropriate levels of service, but there are areas with localized issues that need to be addressed.

Key considerations for the PBC

- Develop a programme of transport initiatives that will directly support the parallel development of the visitor industry and improve the reliability, safety and road amenity of the route in a coordinated manner
- NZTA already has developed resilience and safety programmes for Northland; the PBC should focus on the gaps

One Network Road Classification (ONRC), traffic counts and heavy vehicles.

The TCDR routes through townships are defined under the One Network Road Classification (ONRC) as Primary Collector and Secondary Collectors. As defined in the PBC:

'SH12 connects Ohaeawai and Brynderwyn with the majority of the road located near Northland's West Coast. SH12 provides the main connection for towns such as Dargaville, Omapere, Opononi, Kaikohe, and the rest of New Zealand and also passes through the Waipoua Forest. The entire length of the route is identified as a primary collector road. In general, traffic volumes along this route are less than 5000 vehicles per day (vpd) with short sections near Kaikohe and Dargaville carrying between 5000 – 10,000 vpd. SH10 connects to SH1 at the northern and southern ends and extends between Pakaraka and Awanui. From the northern end (near Awanui), it is classified as a primary collector and carries less than 5,000 vpd. SH10 is prone to flooding, in particular near Kaeo.'

In many centres, the presence of a major highway can create severance, road and pedestrian safety, visual, emissions and noise effects, degrading the sense of place to these areas. However, passing traffic is important to the local economies, not only generating income for local service businesses but also presenting opportunities for further growth and the development of visitor attractions



Variability in the customer level of service of the TCDR and key Northland Journeys fails to meet the resilience, safety and road amenity expectations



Problem Definition. The TCDR Programme Business Case (PBC).

Township Plans- Overview of Problems and Objectives in Response to the PBC.

The Township Plans are focused on improvements that are mutually beneficial and sustainable for both communities and visitors. Generally. the towns have experienced historical lack of investment and are looking tired, which is resulting in reduced community pride, reduced confidence in business ventures, and reduced destination appeal for the important visitor sector. Severance and safety issues resulting from heavy vehicles and traffic speeds along state highways, byways and connector routes through towns, detract from sense of place and community. Lifting the 'baseline' standard of these townships, and linking cultural and natural advantages of townships to create authentic visitor experiences will create a more compelling and sustainable value proposition.

Key considerations for the Township Plans in response to problem 1: destination appeal relate to the visitor requirements outlined in the PBC as follows:

Accessibility: Movement between attractions, and opportunities to stop easily and safely within the townships are limited-particularly with towns on State Highways. Multi-modal connections and crossings, particularly for pedestrians and cyclists are often severed and unsafe. Most of these towns have become disconnected from the landscape and waterways, which have been degraded. The activities therefore have the dual role of reconnecting the community to their towns and the towns to the landscape, and encouraging visitors to "stop, stay and spend" in the townships.

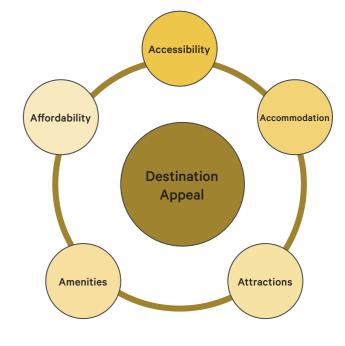
Accommodation: Options are currently limited in the townships, and difficult to sustain. With clusters of townships, there is usually one larger town which provides the majority of accommodation options for all. Options should be expanded to cater to increasing free independent travellers (FIT), for the domestic market, and to expand the international market. Low impact Freedom Camping opportunities should be promoted, while also focussing public space and transport improvements where they will benefit local businesses and increase investment confidence, including the potential for marae hosting.

Attractions: Attractions within towns are often scattered and dispersed which weakens their collective potential. Considerations include 'destination hubs' with co-location of existing and potential visitor attractions, and 'movement patterns' that join up a series of attractions as a street corridor, recreation trail or water based experience. This might include themed attractions linking townships. Improvements to the activation, amenity and function of public spaces will support attractions and movement between them. Cultural/ civic/ community destination hubs are likely to provide dual benefit for visitors that will help address seasonal fluctuations.

Amenities: Resting and stopping places for visitors are typically on the outskirts or inbetween townships which detracts from the stopping function of the townships themselves. They also cannot be found easily within the town, are typically unattractive, and lack supporting amenities. By improving civic and recreational assets for communities, and focussing on the natural assets of the township (e.g. waterways and waterfronts), the destination appeal for visitors will increased. Provision for shade and shelter, seating

and play, public toilets and bike/ changing facilities, water access etc will provide necessary mutual and communal benefits.

Affordability: There is generally a lack of fun, free experiences for visitors within the Townships and they are disconnected from the opportunities presented by the landscape setting. Free and/or affordable experiences are core to destination appeal for independent travellers, and can promote economic spin-offs within the townships. Landscape opportunities and environmental restoration projects are promoted in the Township Plans to enable walking and cycling, environmental education, identity and character, and water access.



Problem 1. **Destination Appeal**





Problem Definition. The TCDR Programme Business Case (PBC).

Key considerations for the Township Plans in response to problem 2: transport level of service, relate to the customer level of service requirements outlined in the PBC as follows:

Resilience: The townships are facing environmental challenges such as connected flooding issues, degradation of waterways with pollution and siltation, weed infestation and deforestation, reduced wetlands and indigenous ecology, and unstable seawalls from coastal inundation and historic reclamations. Flooding risks and occurrences have an impact on the resilience of the road network between townships. The township activities all have a focus on improving active modes through provision of new off-road infrastructure, improved connections and consistent infrastructure where there are currently gaps and missing linkages. This investment will encourage mode shift from private vehicle for short trips within towns and will catalyse environmental restoration projects that support a resilient network.

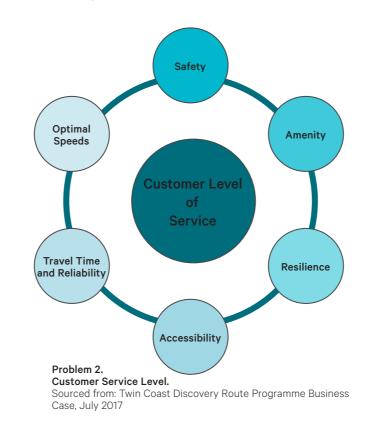
Accessibility: A high volume of heavy vehicles is experienced through all the townships. The traffic speeds and significant truck volumes create real and perceived safety and access issues through the townships. Creating a more accessible and thriving town needs to have the supporting infrastructure that will keep people safe. The township improvements support development of, and connection to, several premium tourism cycle trails including the Twin Coast Cycle Trail Great Ride, and the Kaihū Valley Rail Trail between Dargaville and Donnelly's Crossing. A cluster approach has been used to group towns geographically, and maximise activity based attracttions. The activities therefore address access issues both within the township as well as between townships, which reduces isolation of small townships and improves access to social facilities such as medical facilities.

Travel time reliability: Generally township improvements will create a negative impact on travel time in order to achieve safety, amenity and place function within the townships themselves.

Optimal speeds For cycling and pedestrian safety, the initiatives that provide better urban speed management will reduce speeds to help achieve safe and appropriate speeds for situations where vulnerable users are sharing the state highway and other roads with motorists.

Safety: For all the townships, the limited crossing facilities for pedestrians in conjunction with high speeds results in a serious safety concern and a severance effect for the communities and presents a high societal consequence risk for people going about their daily business. This impact on access to opportunities affects the ability of the towns to thrive. Given the traffic speeds, large numbers of trucks, and lack of pedestrian crossing facilities, the proposed improvements will reduce speeds and provide safer crossings which will help address the high perceived safety risk associated with walking and cycling within the townships.

Amenity: A lack of investment in roading, public infrastructure and maintenance over time contributes to perceptions that the townships are unsafe, uncared for, and unfriendly. For the communities there is consequently diminished pride and mana. If they are not self-sustaining, then they cannot adequately manaaki visitors. Temporary and low quality interventions often fail. A high quality visual experience is important to selfdrive tourists. For the townships, a focus on the amenity of the transport network- trails, destination hubs, mainstreet and streetscape upgrades and gateways will contribute to ecosystem services, identity and character, and visual cues to slow speed environments.



Kawakawa - Specific Considerations in **Relation to Land Transport Priorities.**

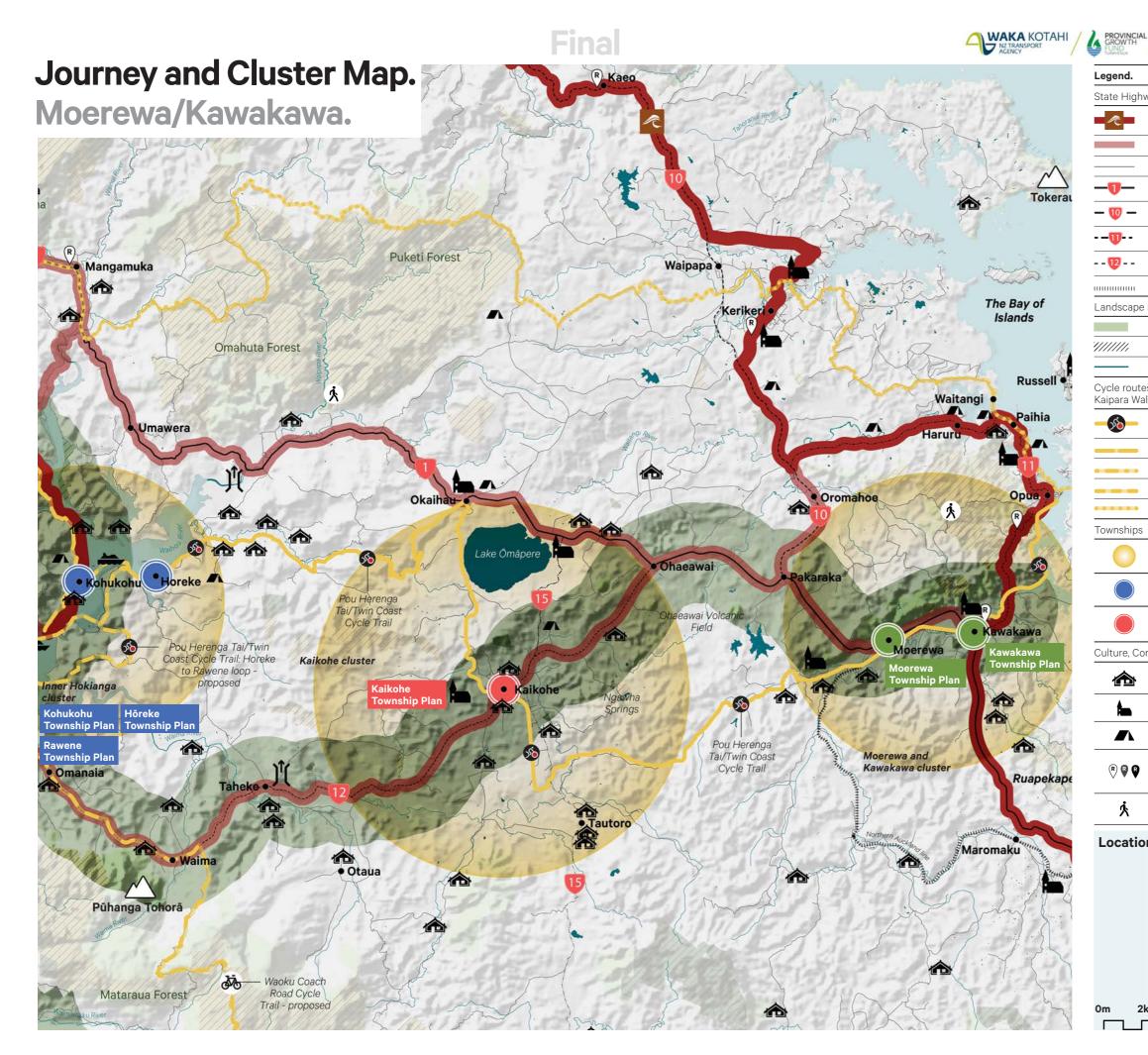
A Township IAF Assessment has been completed for the Northland Township Plans as a combined programme for all eight townships. This assesses the Townships for funding priority under the Local road improvements category. However given that the programme does have a significant walking and cycling investment, aspects of the assessment have also considered the safety criteria for that activity.

The following summarises some of the specific considerations for Kawakawa in relation to the Government Policy Statement (GPS) land transport priorities.

Safe transport system: Kawakawa is a located at the intersection of two state highways, and a high volume of heavy vehicles is experienced through the township. Traffic counts increase in holiday peak season, and this is most likely accounted for by its location as a stopping place on the journey to the Bay of Islands and Cape Reinga. High traffic and heavy vehicle volumes are uniquely compounded by the vintage rail on the mainstreet, and the Pou Herenga Tai Twin Coast Cycle Trail. Pedestrian destinations and movements across the corridor are increased by the attraction of the Hundertwasser toilets.

Access, resilience and transport choice: Road closures have been recorded on SH11 between Kawakawa and Paihia, including the Tirohanga bridge; SH1 between Kawakawa and Puketona, including Pakaraka and Moerewa; and SH1 south of Kawakawa. This indicates a high resilience risk for Kawakawa, most likely due to flooding issues. The implementation of larger landscape improvements such as the waterways and wetlands in Kawakawa and Moerewa provide opportunity for improving resilience and access as well as ancillary economic activities such as guided tours. Strengthened connections between the townships and cycle trails is needed to encourage visitors to stop in the townships and transfer economic benefits to the townships, and equally to create safe access to the cycle trails for community recreation and alternative travel between towns for employment and physical activity - such as Moerewa to Kawakawa.

Reduced adverse effects on the environment: Addressing flooding issues in Moerewa through restoration of waterways and unblocking 'choke' points will improve downstream effects for Kawakawa as well. Clearance around bridges, and the restoration of waterways, wetlands and trails will build resilience and alternative transport modes.



Twin Coast Discovery

Isthmus.

ighv	vays, roads and infrastru	cture	
	Twin Coast Discovery	Route	
	Tourism Byway		
_	Road (non-highway)		
-	SH 1	14	SH 14
-	SH 10		SH 15
-	SH 11	10	SH 16
-	SH 12		SH 18
П	Railway line		
аре	Features.		
	Outstanding Natural L	andscape	
	Protected Areas		
	River		Lake
oute: Wal	s and trails (refer Northl king and Cycling strateg	and Walking gy).	and Cycling Strategy,
-	Pou Herenga Tai/Twin	Coast Cycle	- Trail
-	Regional cycling route	s/trails: exist	ing
	Regional cycling route	s/trails: to be	e enhanced
	Regional cycling route	s/trails: prop	osed
	Te Araroa Trail		
ips			
	ULDF township clusters	\bigcirc	Other potential ULDF clusters
	Cluster 1 townships		Cluster 2 townships
	Cluster 3 townships		Other Northland townships
Cor	mmunity and Visitor feat	ures.	
ď	Marae	\bigtriangleup	Ngā Maunga o Ngāpuhi
	Church	FŮ	EV charging station
	Campground)^(Single lane bridge
₽	Rest stop: existing/ improvements/ proposed		Ferry connection

Short walks



Township Context.

Historic Context.

Ngāti Hine descend from Hineamaru a great granddaughter of Rāhiri who settled in the Waiomio Valley. Kawakawa is named after a sacred rock into which Kawakawa leaves were placed by travellers.

Kawakawa's development grew with the establishment of coal mining, which was discovered there in 1861. After the discovery of coal, the rangatira Kawiti decreed that the town should moved from Taumarere to its current location. A horse-drawn tramway was opened in 1868 to carry coal from the mines to the Taumarere wharf. In 1884 steam trains were used on the new railway line from Kawakawa to Opua. The town was originally built mainly on the hillside of the township but in 1899 a fire destroyed all but a few of the buildings. The town was rebuilt on the flat, alongside the railway tracks.

Landscape Catchments.

Kawakawa sits close to the inland end of a sequence of bush-clad hills that extend west to the Opua Forest on the inner reaches of the Bay of Islands harbour. These hills frame the inland portion of the north, and are prominent features in Kawakawa. They also serve as the landscape element which to links the center-north with the east coast.

The Kawakawa River flows predominantly eastward to Opua, where it joins the Waikare Inlet to flow into the Veronica Channel at the southern end of the Bay of Islands. The river is tidal up to Kawakawa where the river name changes to the Waiomio Stream, the Otiria Stream and the Waiharakeke Stream. The river is a significant landscape feature of the township as it wraps around the township toward the north, west and east.

Land Use and Township.

Kawakawa Township Plan | NZTA | November 4, 2019

Kawakawa originally had a strong flax milling industry and after the development of coal mining in 1861 the town became a service town for the coal mining industry as coal was transported by rail to Ōpua for shipment. However coal mining and freight rail has now ceased and agriculture is a major industry in the area.


Famously the Austrian artist Friedensreich Hundertwasser moved to the region in the 1970's and a unique public toilet was made to his design, featuring inset glass and tiles, sculptures, a living tree, and a grass roof.

Kawakawa is also the name of a medicinal plant that flourishes in the region, the plant has a few uses mainly for cleansing and pain relief.





Historic Context Sourced from: Nation Library, Digital Collection, 1955, 1947, 1973.



Landscape Catchment/Wider Context

Final



Township Context













Isthmus.

Kawakawa Township Plan | NZTA | November 4, 2019

Q.





Township Plan Process.

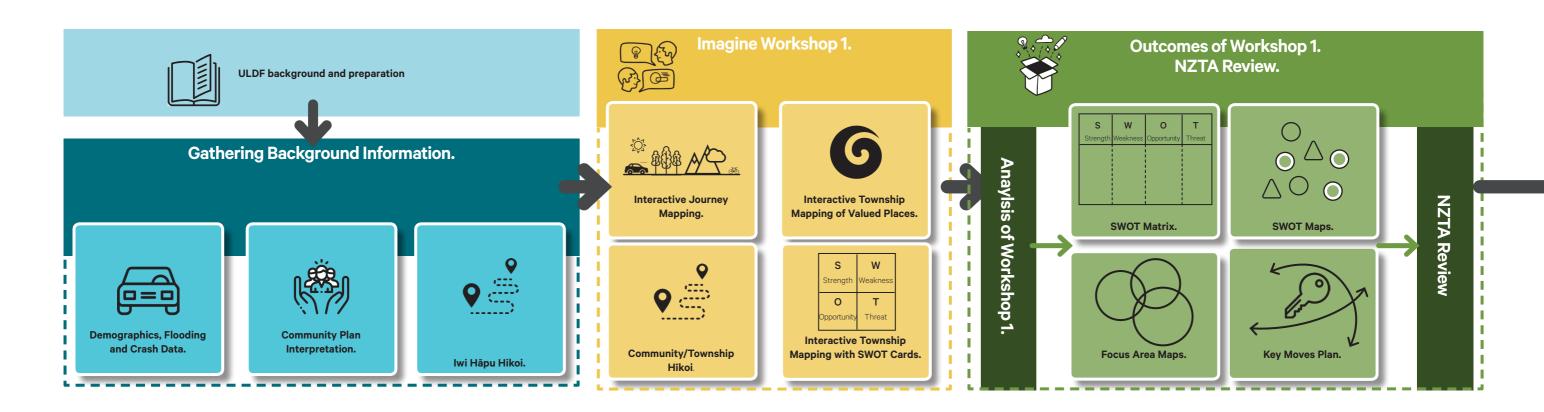
The Urban Landscape Design Framework (ULDF) establishes the principles and processes for the townships - the Kaupapa and design kawa that has shaped the Enquiry by Design process with Iwi Hapū, and the communities in each town.

The Enquiry by Design process is a 'ground up' approach, that builds on the community development and placemaking work already underway in each town. For Kawakawa, this is the Kawakawa Park NZ Management Plan 2014 & Kawakawa Community Development Plan (Under Development), which identifies the community aspirations as focus areas and objectives (refer to the appendices of this document for a summary). The infographic on this page sets outs the process that has determined what improvement projects are recommended for Kawakawa over the next 10 years, specifically to support uplift of the visitor industry with transport infrastructure as an enabler. The Enquiry by Design process is inherently a process of optioneering and prioritising with the community- it involves scenario testing and consensus building around the problems we are trying to fix, the opportunities we are trying to grab, the outcomes we are trying to achieve and the improvements that will lead to mutual benefit in each town. Each improvement is scoped as a project to take forward, which carries a degree of risk until full investigation is completed.

The Township Plan captures problems and potential solutions through the following steps;

Gathering Background Information.

Building the baseline and framing the challenge: Preparation of an Urban Landscape Design Framework (ULDF) to identify the broader opportunities that can be leveraged for towns by intersecting with the Twin Coast Discovery Route. Gathering background information, to build a baseline for problems and opportunities that are currently known, and framing the problems that are trying to be solved within the parameters of the project. Framing, testing and establishing the pūtake and design kawa with Iwi and Hapū is fundamental to this approach. Taking time to build an understanding of the project purpose, and seeking support for working in this way for mutual benefit through hikoī.





Final

WAKA KOTAHI

Imagine Workshop 1.

Exploring issues and options: 'Imagine' workshop session one, working with the Community Focus Group to: identify the places that are important to them as a community (to either change or protect); identify the issues and opportunities within the town's public spaces using SWOT analysis (strengths, weaknesses, opportunities and threats); hikoi to understand the experiential context; and work through options and scenarios from both community and visitor perspectives with interactive mapping.

Outcomes of Workshop 1.

Identifying focus areas and objectives: Spatial representation of potential improvement projects and priorities, collated into themes that are aligned with potential investment and delivery pathways. Identifying the vision and investment objectives as 'key moves' and focus areas.

Create Workshop 2.

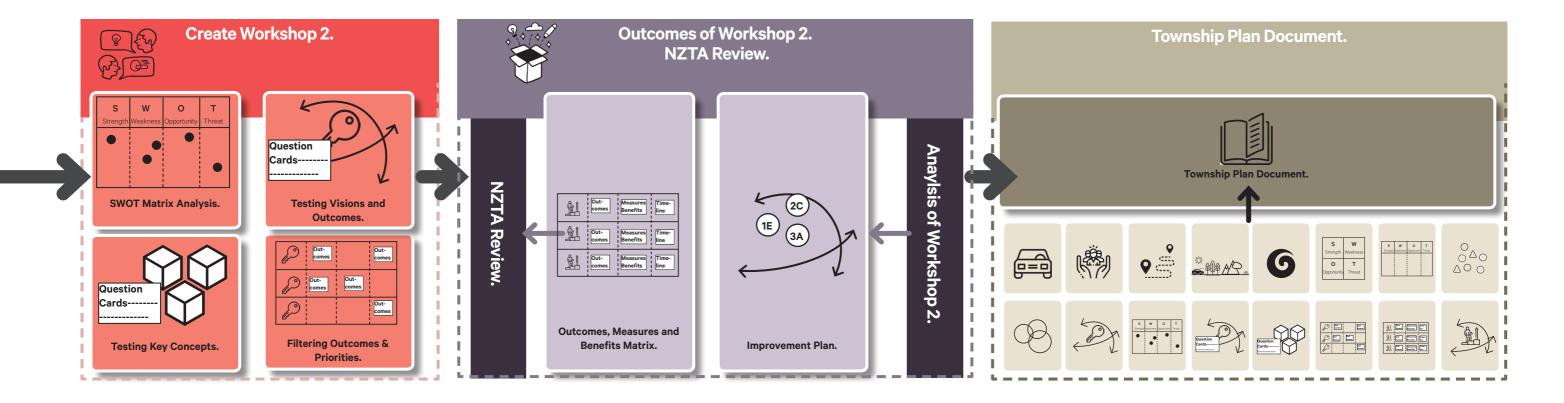
Testing and refining the objectives and measures: 'Create' workshop session two with Community Focus Group followed by an open community drop in session, confirming the measures for community wellbeing and economic uplift that are specific to the township, and using these to guide priorities, time frames and refinement of improvement project and interventions.

Outcomes of Workshop 2.

Refining Township Plan improvement projects: Refined, scoped, reviewed and measured for long term benefits. Technical and design interpretation helps to shape the parameters for what is possible, and how improvement projects can be packaged and delivered in a way that will contribute to the function, identity and attractiveness of the town over time.

Township Plan Document.

Compiling Township Document: Technical interpretation is part of the design shaping process with community. There is inevitably energy and attention around certain issues and locations in the community that capture a point in time. Opportunities and ideas are reinforced or thrown out through the process, and better alternatives are added in to provide a clear direction that delivers on the vision and objectives. Ultimately the improvement projects represent what would make a positive difference in the town.







Engagement Format and Structure.



- priorities

2.

3

4



Final









Twin Coast Discovery

Fina

Approach.

Enquiry by Design Approach.

Enquiry by Design invites communities and stakeholders into the design process. The format over a full day or multiple days enables deeper exploration of complex issues, and is used where development can have positive, regenerative effects on the community. This approach drives momentum and promotes community ownership through the development of shared vision and objectives, and reaching consensus for key outcomes. Interactive workshops bring together a technical team and community knowledge to develop a beneficial and feasible implementation strategy that fits with the broader goals of the community.

Workshop 1 - Imagine workshops: Vision and objectives, key concepts (spatial functioning)

Workshop Attendance - 20 people attended workshop one. Refer to appendices for detailed workshop attendance information.

This phase creates the vision and framework for development initiatives in each town. Key concepts for public spaces and connectors are mapped to identify the overlaps between 'lived experience' and 'visitor experience'. Each township has unique identifiers and distinctive qualities drawn out through this process.

Workshop 2 - Create workshops: Township Plan, Improvement project priorities

Workshop Attendance - 12 people attended workshop two and an additional 6 people registered for the drop in session, with more unregistered in attendance. Refer to appendices for detailed workshop attendance information.

This phase reflects back on how the input of each community has impacted on key concepts and priorities, and how this fits with both community values and TCDR programme objectives. Using 'mutual benefit' criteria to analyse and prioritise, a list of potential infrastructure improvement projects for each town is refined with the community.

1. **Framing Community Vision and** Values.



Session 1 Framing: A.Understanding the purpose and mutual benefit framework **B.** Establishing community vision and values

2.



Laying Foundations - Interactive

0

s

0 т

Session 2 Laying the Foundation:

A.Interactive mapping identifying

important/treasured natural, cultural

or historic places at a 'Journey' and


B. Establish what requires the most attention using SWOT cards

'Township' scale.

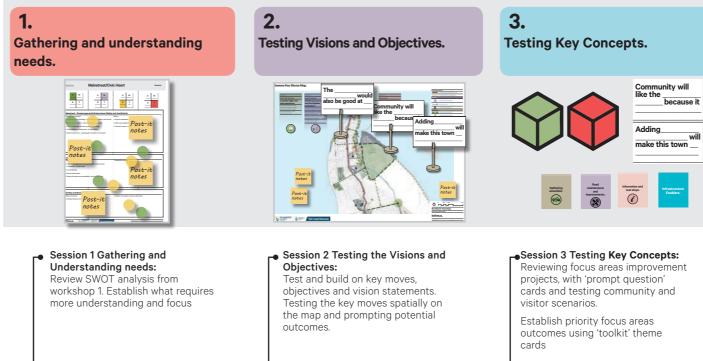


0

0 т



Workshop 1. Imagine.



Workshop 2. Create.







 Session 4 Filtering Outcomes and Priorities. Look at the sequence of improvement along a time line to enable key outcomes.



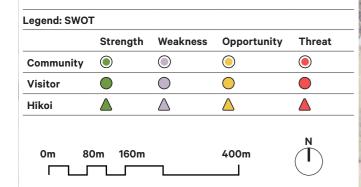


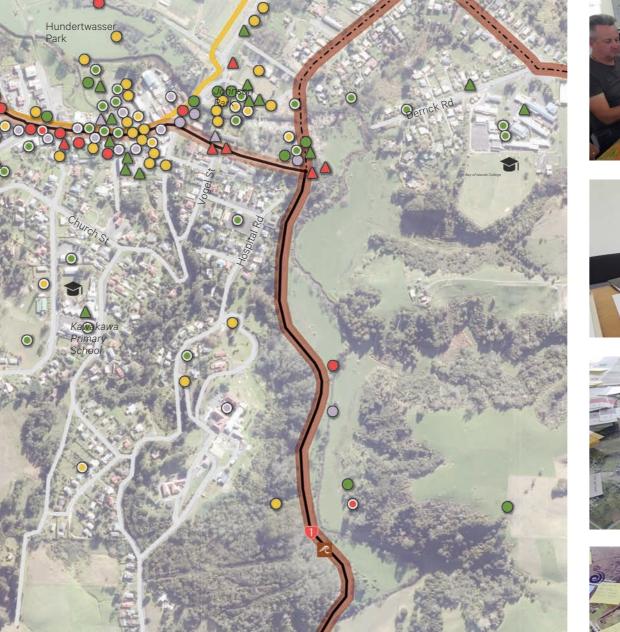
Note: This plan is based on workshop one outcomes and was tested in workshop two. It formed the basis of the community-led hikoi of the town.

s.

1. 10°

32







Twin Coast Discovery

Isthmus.











Kawakawa Township Plan | NZTA | November 4, 2019



Imagine.

The SWOT analysis (strengths, weaknesses, opportunities and threats), provides a snapshot of what is 'front of mind'. It highlights what is relevant to the community when considering how public spaces function within the town, and how the town connects to a broader network of opportunities. The SWOT analysis is compiled from the 'hands-on' and interactive mapping activities employed for the Enquiry by Design process. Issues and opportunities are captured spatially on the map as 'SWOT dots' and in the SWOT summary.





WAKA KOTAH

Twin Coast Discovery

lsthmus.



 Pedestrian Accessibility – No footpath to local swimming whole

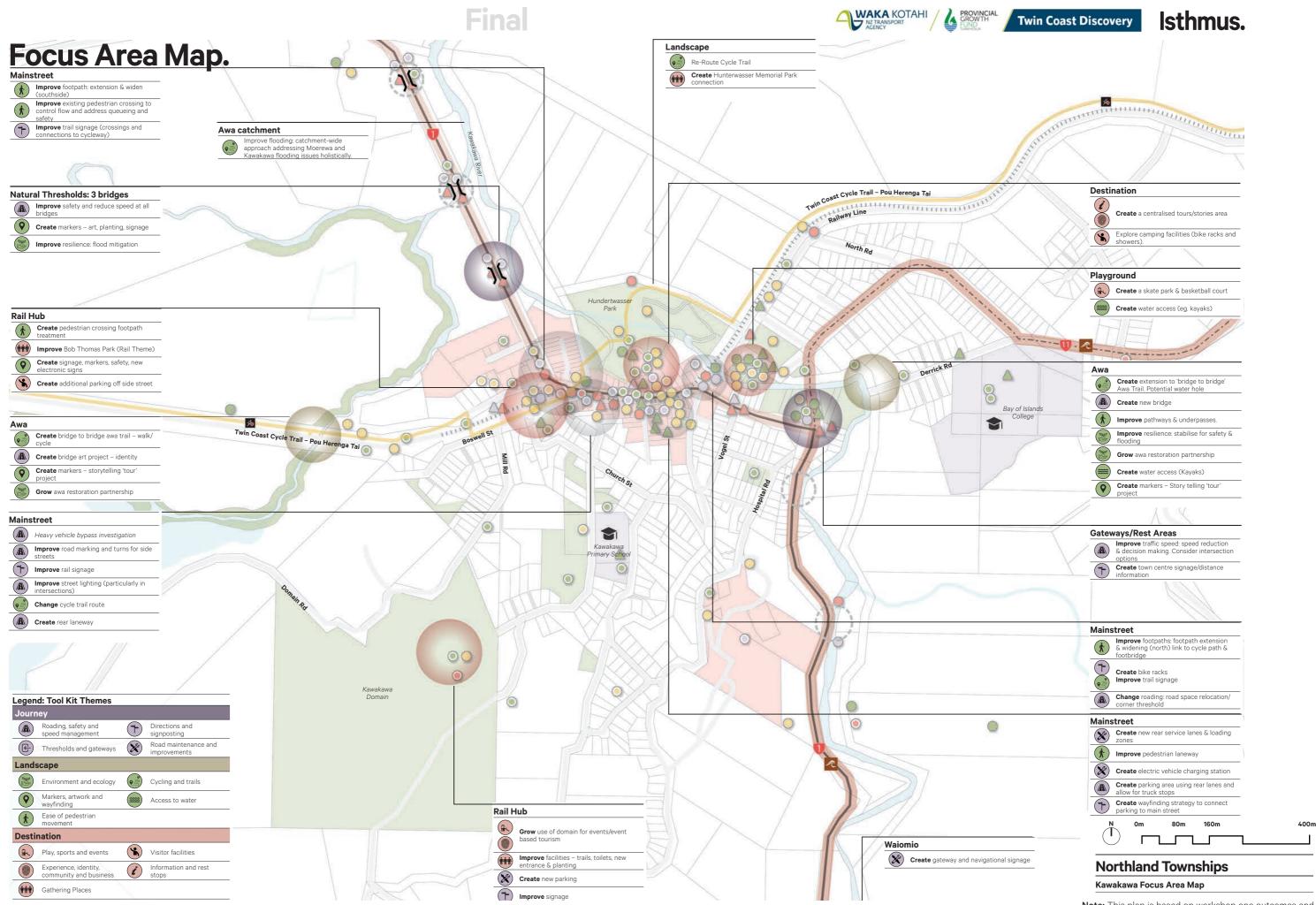
• Flooding Resilience and Erosions – Stop bank mitigation, stop and prevent further hillside erosion

• Cycle Conflicts – Mainstreet safety issues with trucks/cars/bus and cyclists. Issues crossing bikes the rail hub, currently dangerous

 Parking – Parking conflicts with main street and loading zones and driveway crossovers but no loss of parking wanted

• Traffic Speed – Speed limits on bridges is to high – should be 50km/hr

• Hospital Intersection - SH1 turnoff to hospital is dangerous and busy



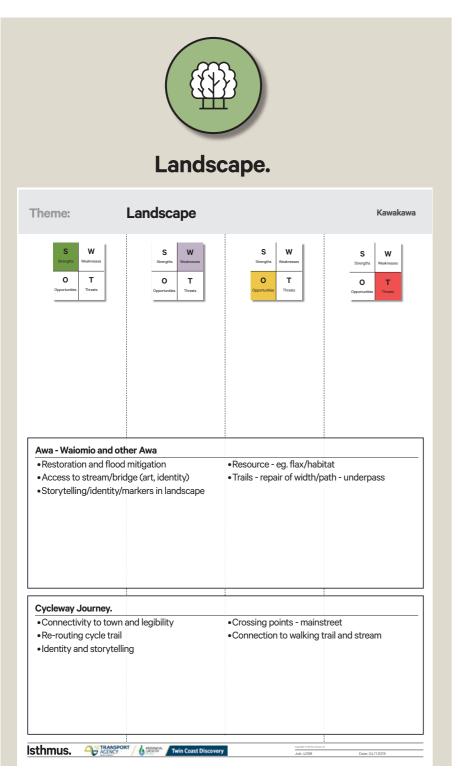
Note: This plan is based on workshop one outcomes and was tested in workshop two.

Kawakawa Township Plan | NZTA | November 4, 2019



Create.

The SWOT summary overlays (strengths, weaknesses, opportunities and threats) shown here capture the potential projects and interventions by theme, and identify how the SWOT analysis could be addressed through specific and tangible solutions.



For workshop 2, the SWOT cards were grouped by theme, with a trace overlay to start to identify potential improvements and projects. These projects and interventions are captured and spatially located on the Focus Area Map, and annotated by 'toolkit themes'. The Focus Area Map is produced as an 'interim plan' to test against the vision and key concepts (key moves plan), and ensure alignment between core projects and objectives. This interim step builds consensus on project priorities and informs the final Township Improvement Plans.

Journey.		Destination.		
Theme: Journey	Kawakawa	Theme: Mainstreet/Civic Heart	Kawakawa	
S W S W S Benrythe S Benrythe S Benrythe S Benrythe Count T Count T Count T Count Count <th>W Surveyfits T O Threads Torrants</th> <th>S W Brengths Weaknesses O T Opportunities Threads</th> <th>Strengths Westeress October Cyperturities Temes</th>	W Surveyfits T O Threads Torrants	S W Brengths Weaknesses O T Opportunities Threads	Strengths Westeress October Cyperturities Temes	
	gateway' - L/SL, identity, restoration speed reduction Id resilience	Parking. •Rear lanes. loading zones and service areas •Links to rear carparks (eg. pedestrian lanes and signs) •Reversing and conflicts - resolve •Ev charging in carparks		
Gateways/Play Areas •Speed reduction/conflicts - roundabout •Signage and decision making •Heavy traffic bypass		Conflicts - Trucks, Rail, Car, Cycle •Bypass options •Rail - signage		
Public Transport/Buses/Taxis •Guided tours bus parking •Community PT - less reliance on private vehicle		Pedestrian Experience. •Safe crossing and footpath extensions •Lighting •Beautification - planting?		
Sthmus.	1001ypt 1 11111 Target Jub 4038 Datz (04.11.2019	Isthmus.	1944 Diate: 04.11.2019	





Prioritisation Principles.

Improvement project priorities will vary from town to town, and 'principles' for prioritisation have been explored through the Enquiry by Design process specifically for Kawakawa.

A comprehensive and integrated approach is desirable because this will bring long term, sustainable benefit. However, long term initiatives are often more complex, require investigation, design and specific consultation, and perhaps a detailed business case as well. For this reason, priorities are considered not in terms of 'importance' but moreso in terms of sequencei.e. what needs to happen first to enable lasting positive change. All improvement projects have already been identified and filtered through the Enquiry by Design process for importance and relevance, and therefore the rationale for prioritisation is primarily intended to influence the proposed timeframes for delivery. The general prioritisation principles for all towns are to :

- promote 'mutual benefit' for visitors and community by applying the kaupapa of welcome/farewell, mana, manaakitanga and taurimatanga, and
- act as a catalyst for change and spark innovation that connects with place and identity, and/or
- carry momentum to grow existing initiatives, and/or
- change or improve the function of public infrastructure.

The priorities for Kawakawa have emerged through a 'card sort' activity, linking core values and desirable outcomes to timeline and sequence. Broadly speaking, the Kawakawa community would like to prioritise interventions that slow traffic speeds, reduce multi-modal transport conflicts on the mainstreet, and increase safety and ease of movement for pedestrians and cyclists. Slowing traffic will support pedestrian activity in the mainstreet and carry forward the momentum of the visitor centre/civic hub development (Te Hononga and Hundertwasser Park development). The community can also see the significant value in focusing on environmental restoration and trails that leverage the potential of the Twin Coast Cycle Trail, but also create an open opportunity for expression of Ngāti Hine identity. This will continue to develop the identity of the town, while maintaining its familiar and unusual guirks. Prioritization principles would contribute to:

- Landscape: Environmental initiatives that restore local ecology, habitat and access to the awa and enable safe, off-road pedestrian movement and cycle trail alternative routes with good wayfinding. This will support the visitor experience and outward expresion of Kawakawa history.
- Journey: Speed management and safety improvements- are top of the list, and need to be prioritised in order to support place function and identity within the township. Speed thresholds include the hump bridges and welcome signs.
- Destination: Gathering spaces- carrying the momentum of Te Hononga to build identity, information and opportunities for visitors. Create more opportunity for conferences, events, tours and youth activity, and develop tours that explore the history around the train.

These priorities suggest that the themes of journey, landscape and destination and the types of improvement projects associated with themwould run in parallel, with an emphasis on projects that promote road safety and pedestrian priority. The top three overall priorities in order are:

- 1. Roading, safety and speed management
- 2. Experience, identity, community and business
- 3. Environment and ecology

Priority locations include:

- 1. The whole environment (awa restoration planting and wetland)
- 2. Te Hononga visitor centre and enablers for this (e.g roads and crossings)
- 3. Johnson Park provision for youth and water access
- 4. The rail Hub and Bob Thomas Park upgrade

Prioritisation rationale (as identified with each community)

Kawakawa

Group 1

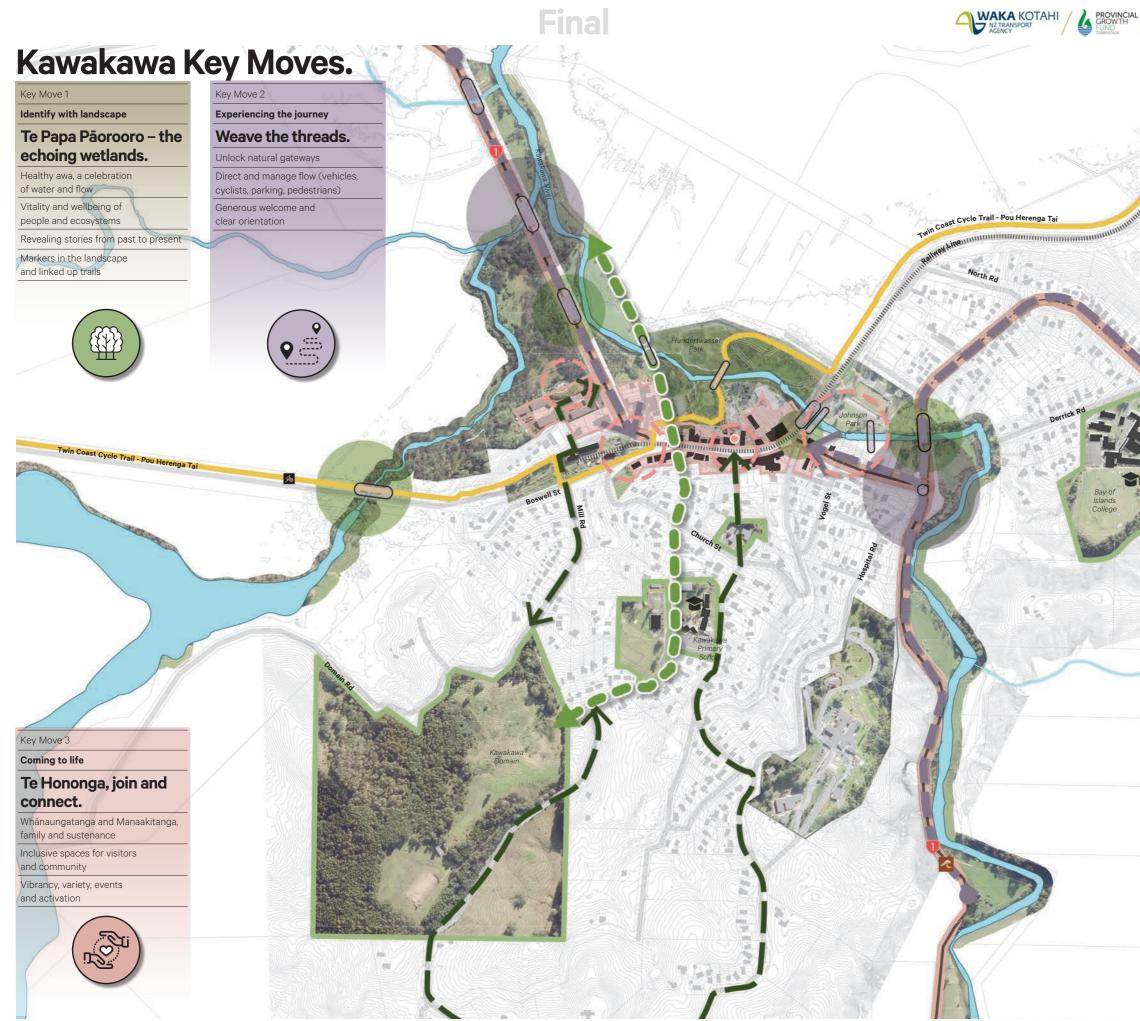
Landscape Priorities: 1. Environment and ecology 2. Cycling and trails 3. Access to the water 4. Ease of pedestrian movement 5. Markers, artwork and wayfinding 6. Gathering amenities

Journey Priorities: 1. Roading, safety and speed management 2. Thresholds and gateways 3. Directions and signposting 4. Road maintenance and improvements

Destination Priorities: 1. Experience, identity, community and business 2. Visitor facilities 3. Information and rest stops 4. Play, sports and events 5. Gathering places


Top Three Priorities: 1. Roading, safety and speed management 2. Environment and ecology 3. Play, sports and events

		Group 2	
1	Notes: Identity - stage 1 Iandscape Movement by awa, visitor experience, history and trading	Landscape Priorities: 1. Ease of pedestrian movement 2. Environment and ecology 3. Markers, artwork and wayfinding 4. Gathering amenities 5. Cycling and trails 6. Access to the water	Notes: Safety around public photography on main street
	Notes: Welcome signs Logging trucks off mainroad	Journey Priorities: 1. Roading, safety and speed management 2. Road maintenance and improvements 3. Thresholds and gateways 4. Directions and signposting	Notes: Crossing coming into town
	Notes: Identify placemaking - build on Te Honga Conferences, events and tours Youth play spaces	Destination Priorities: 1. Experience, identity, community and business 2. Gathering places 3. Play, sports and events 4. Visitor facilities 5. Information and rest stops	Notes: Open expression of identity Trains and toilets Wifi for youth
		Top Three Priorities: 1. Experience, identity, community and business 2. Roading, safety and speed management 3. Gathering places	



Twin Coast Discovery

Legend:	Key Moves
	Twin Coast Discovery Route/Tourism Byway
Journey	Twin Coast Cycle Trail - Pou Herenga Tai
Journey	Natural threshold and gateway
	Slowing the journey
	Journey nodes and markers
Landsca	ре
	Green spine or parkway stitch
	Landscape nodes and markers
	Complete loops and landscape trails
	Access the water
	Accessible healthy edge
	Landmarks and views
Destinat	tion
	Compact centre
	Attractors and hubs
17	ALE CONTRACTOR
	and the second se
S	
	See .
All and a set	
	and Change
	(*/)
	his la
	181
	×
	0m 80m 160m 400
\bigcirc	
North	nland Townships
	• wa Key Moves Map







Isthmus.

4. Kaupapa. Improvement Plans.

Mana Taurimatanga Manaakitanga

39

Farewell




Journey Scale.

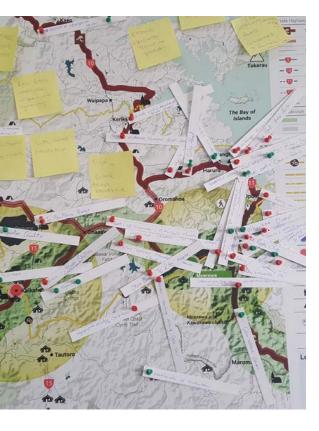
Broad Overarching Themes.

There are some broad overarching themes that are common to Northland townships, and some that are common to townships sharing the same geographical area and transport networks. These themes have been highlighted and reinforced through the 'Enquiry by Design' process, and give us further clues to the problems and opportunities for Kawakawa that might be addressed at different scales. All of these themes need to be considered holistically in order to achieve regenerative and sustainable outcomes for Kawakawa that contribute to self-sufficiency and wellbeing. **Final**





Isthmus.





Kawakawa Township Plan | NZTA | November 4, 2019



Journey Scale.

Economic

Problems and risks

For Northland, **destination appeal** is concentrated in a few locations and diminished for areas outside of those key tourist locations. Seasonal flux in the visitor industry is a real challenge, and is more pronounced in Northland outside peak periods than other regionsresulting in lost economic opportunity. Job opportunities in the off-peak season are low, and it can be difficult for businesses to stay afloat in the winter. Re-investment in privately owned buildings and infrastructure is limited and results in a tired appearance that suggests lack of pride and care. Absentee landlords contribute to the empty shops and lack of maintenance investment, and this is amplified by a low ratepayer base and lack of funding for repairing and improving public amenity and infrastructure. It is **difficult to** start a new business, in part due to regulatory barriers, complexity and cost. Digital connectivity is sporadic and limits the amount of 'spontāneous' trip planning that might lead to more enriched experiences in each town.

Opportunities

Because of its mild climate, Northland is often referred to as the 'Winterless North', suggesting that this should not be the main reason why tourism cannot survive with year round activities and attractions. Locals perceive the 'west' of Northland as a wild, authentic and immersive place, where, spiritually and culturally immersive opportunities abound. Health and wellness retreats could entice visitors into an experience of the 'true north

The branded 'Northland Journey' visitor maps produced by Northland Inc start to look at the landscape and place-based opportunities of geographic catchments. These rely on an integrated approach to environmental restoration, landscape and cultural values being supported and promoted. Small businesses need regulatory support and promotion, simplification of rules and the assistance of a 'navigator' or broker' to gain confidence and unlock innovative business ideas. This can also assist with built heritage advice for re-purposing heritage buildings to ensure their long term survival, and attracting micro-businesses and 'tribes' of interest around things like galleries and bike shops. Acquisition and divestment, and depreciation of council assets could fund better

communal investments in the interest of community growth.

Environmental

Problems and risks

Deforestation, agriculture, historic sawmills and non-sustainable industry practice has led to widespread environmental degradation in Northland. Siltation and pollution of the harbours and waterways is a significant issue, and aging or absent wastewater infrastructure compounds this issue in the townships. At the same time, climate change, flooding and sea-level rise contribute to resilience issues with frequent road closures and infrastructural damage. Kauri dieback is an example of a significant environmental threat that could impact irreversibly on the ecological and cultural values of Northland. It could be worsened by tourism, despite the attraction of Waipoua Forest and Tane Mahuta and its potential for sustaining economic benefits in the surrounding towns.

Opportunities

Working with Regional Council and Iwi hapū partners by taking an integrated 'whole of catchment' approach to restoring mauri and tourism initiatives founded on sustainable environmental principles is the key to unlocking economic potential in the Townships themselves. Mauri flows between townships, it does not stop at the edges. The process of returning to the land and the water is restorative for connected communities and an opportunity for education and employment, as well as being an interactive learning opportunity for visitors. Controlled tourism can educate people about our national taonga, such as the Te Roroa ambassadors in the Waipoua Forest who work with DOC to control kauri dieback. A proactive approach to climate change that engages communities might mean more access to the water or 'letting the water in' as a way to adapt, rather than retreating and stalling growth. The opportunity of awa, wetlands and coastal edge projects to uplift environment and connect community will also lever bigger opportunities for enriched visitor experiences.

Social

Problems and risks

Opportunities

The demographic has been shifting in Northland for some time, with aging populations and the 'urbanisation' of young people moving to the city for education and employment. This has a devastating impact on isolated communities which thrive on volunteerism and whānau support. Affordable housing, reliable rentals, and seasonal workers accommodation are hard to come by, and usually below acceptable standards. Northland residents travel long distances almost exclusively by private vehicle, and there are relatively few alternative routes that avoid sharing the road with heavy freight - particularly logging trucks. Reliable public transport is needed for Northlanders who travel a lot for services, shopping, work, health and education, but it is hard to make this work commercially without subsidies and community shuttles are too infrequent. Streets and public spaces are often severed by busy roads and fast moving traffic, making it difficult to socialise on the street and walk or cycle easily. Elderly and youth are the most vulnerable and disadvantaged.

Social enterprises for youth employment and education pathways have been successful in places like Kaikohe and Kawakawa, and this model could expand and grow. Positive 'good news' stories in each town would go a long way toward self-fulfilling uplift - particularly about home-grown innovations and social enterprise. A wananga learning environment associated with papakāinga would also help retain youth taught immersively with both modern and traditional maori cultural values. Locals and 'wider community' could support small businesses and eateries if there were more transportation options and in some cases 'mobility services' could travel between communities. Play and learning environments with digital connectivity and wi-fi hotspots increase social interactions and information exchange between visitors, locals and communities of interest, and provide something for people of all ages. Traffic calming and speed management is chicken and egg- street activation and the built environment help people pay attention to speed warnings and create a reason to slow down, whereas people will feel safer occupying the street when there are less traffic challenges. In reality both are needed.

Cultural

Problems and risks

Many visitors are seeking an immersive and authentic experience, but the full richness of these places is not readily available and remains untapped potential in Northland. However the presence of many marae and churches side-by-side in the landscape evokes genuine curiosity. The sites of first encounter between maori and pakeha hold complex and multi-layered stories. Today, many māori communities do not have the time and resource to engage with their communities beyond their papakāinga and marae, but still practice manaakitanga as part of their tikanga. Heritage is both a risk and an opportunity- signage clutter and cumulative impacts can impact on the authenticity of a heritage structure or area.

Summary

Problems and risks

- A historic lack of investment makes Northland look tired.
- Visitors often bypass towns that don't look inviting or cared for.
- Travel is largely by private vehicle on roads dominated by trucks.
- Jobs are predominantly seasonal.
- Environmental degradation is widespread.
- Cycle trails and water based transport are not well connected to the
- Speeding through towns is a widespread issue.

Some of the most impactful ideas that are the 'best fit' for the transformation of Northland towns are both small easy wins and significant collective efforts. Big and small interventions can enable towns to become more attractive to visitors and healthier for locals.

IDENTIFY WITH LANDSCAPE:

COMING TO LIFE AS A DESTINATION

- access



Twin Coast Discovery

Isthmus.

Opportunities

There is significant potential for hapū to host manuhiri (visitors) on marae in their rohe. For example Te Rito Marae in Moerewa is providing a hospitality pilot for the Pou Herenga Tai Twin Coast Cycle Trail. Iwi hapū and whanau owned businesses have potential to provide an authentic and immersive cultural experience, in a way that creates a new precedent for sustainable business models in Northland. There is opportunity for visible expression of mana whenua stories, heritage and art with signage in te reo, and colours and markers that connect journeys, landmarks and approaches to townships. Incorporate apps like 'Arataki' as a storytelling platform to access cultural information in the outdoors. Uncovering 'story gems' about early settlements could be through involvement of a local historian for story boarding, interpretation panels and digital mapping. Colour and texture has significant potential to transform towns and tell stories through colour palettes that connect to the landscape and history of a place- starting with painting landmark structures, and repurposing heritage buildings.

Opportunities

BIG IDEAS FOR NORTHLAND:

 The inhabitable map- mark the landscape, signal landmarks and town approaches with pou, tell local stories.

• Connect cycle and water based trails to the towns to pull people in, and conversely also send people out to the landscape for healthy recreation. Repeatable and recognisable parkway 'stitch'- follow the coloured line.

• Re-naturalise some of the protected edges as a response to resilience and climate change issues.

• Restore whenua (land) and wai (water) to support healthy communities and sustainable tourism.

• Place-based colour palettes. Spruce up Northland!

EXPERIENCING THE JOURNEY

• Diversify transport modes and separate the users (freight on rail and water, cyclists on trails, and public transport mobility for all)

· Facilitate more resilient business models and 'pop up' mobility services (where the service travels not the person)

· Roundabouts, raised zebras and road markings can go a long way toward slowing down towns on State Highways.

• More 'places become bases' for core free family experiences in the outdoors -loop trails and great walks, exploring and adventures, water

• Leverage the collective potential of townships to 'change the rulebook' and become more self-sufficient.

Build innovation hubs for new ways of doing things-e.g, housing models, learning experiences, co-located micro-businesses

· Lots of small things add up to big things- trails between towns can be invisible, i.e. festivals, events, and packaged tours.



Cluster Scale.

Kawakawa/Moerewa 'Cluster' Scale.

The volcanic landscape of central Northland comprises a grouping of landforms that are distinctive landmark features in the landscape. A whakataukī of prominent land marks metaphorically describes the sacred house of Ngāpuhi, by referencing mountains as wall pillars and the earth and sky as the roof and floor. This metaphor is intended to seek unity amongst Māori tribes of Tai Tokerau or Northland. Northland tribes distinguish proudly the ability to claim affinity to both the west and east coast or Te Tai Tama-tāne and Te Tai Tama-wāhine, respectively. The volcanic plateau is highly valued for the geothermal activity at Ngāwha Springs and the rich soils that enable food production, associated with the Ōhaeawai Volcanic Field between Kaikohe and Moerewa. This area is also known as the food basket of the north and it was an important growing area for gardens that supported Iwi and hapū.

The townships clustered on the 'Tourism Byway' in the heart of Ngāpuhi and Ngāti Hine rohe that interact with Pou Herenga Tai, Northlands Twin Coast Cycle Trail present some similar problems and opportunities. Kaikohe, Moerewa and Kawakawa have the potential to better support and enrich the journey experience of the cycle trail with Ngāpuhi and Ngāti Hine stories, services and attractions. The potential for significant volumes of heavy freight to move to a rail alternative could be a game changer for these towns, and investing in the railway will measurably contribute to the Government's land transport policy objectives for improving transport access and safety, improved modal choice and reduced negative effects of land transport (reductions in traffic congestion, crash risk, greenhouse gas emissions, and road maintenance- refer to the Ministry of Transport NAL Business Case). At the same time the services and community networks between these towns could be strengthened by improvements to multi-modal transport systems (i.e. the tourism byway, rail and the cycle trail). Housing, education and employment problems could be addressed collectively across these towns if supported by growth policy and infrastructure investment. The Twin Coast Cycle Trail provides significant latent potential for mutual benefit and uplift- contributing to both visitor industry and community recreation and wellbeing.

Problems and risks	Opportun
There is a risk that the mana of Ngāti Hine is not upheld because of a disconnect between the town, the people and the environment. The economy and the wellbeing of the people is inter-connected with the mauri of the whenua and the awa.	Catchment wetland, wat guidance an and schools, local employ
Visitors don't understand or connect with the wider landscape and stories of Ngāti Hine, and are not encouraged to stop and engage, or behave appropriately. This can lead to negative impacts rather than positive tourism benefits.	Lifting up th restore mana history, stori signage, man storytelling. built environ opportunitie and practice
The Twin Coast Cycle Trail is generally disconnected from the towns, or there is conflict between the Cycle Trail and other transport modes through the town. Wayfinding is difficult and the connections are uninviting. This is a missed opportunity for visitors to stop, and a safety issue for locals and visitors using the cycleway.	Building cycl informal pun for families, a trail. Extensio attractions a longer or not community.
There is not enough variety and choice for visitor accommodation, and visitors are unlikely to stay.	Freedom car adventure, c trips. It provi



lsthmus.

nities

wide partnership to uplift mauri- healthy waterways and ater quality, habitat and resilience, with mātauranga māori nd perspective. Riparian planting could involve community s, and restoration could stimulate social procurement and syment contracts.

he language, stories, art and identity of Ngāti Hine will na, and comission local people to contribute or research local ries and cultural narratives. These could be for information arkers, murals, colour schemes, artwork and digital . Co-design and placemaking could embed identity in the nment. Support hapū to develop authentic cultural tourism es that deepen awareness of tikanga and mātauranga māori, we whānaungatanga and manaakitanga.

cle-related attractions along the Cycle Trail such as imp tracks and skill/ balance trails provides playful interest , along with more rest and picnic stops along the cycle sion of the Cycle Trail into 'local loops' that build on local and history in the towns - creates more of a reason to stay ot miss sections of the cycleway. Local loops also benefit the

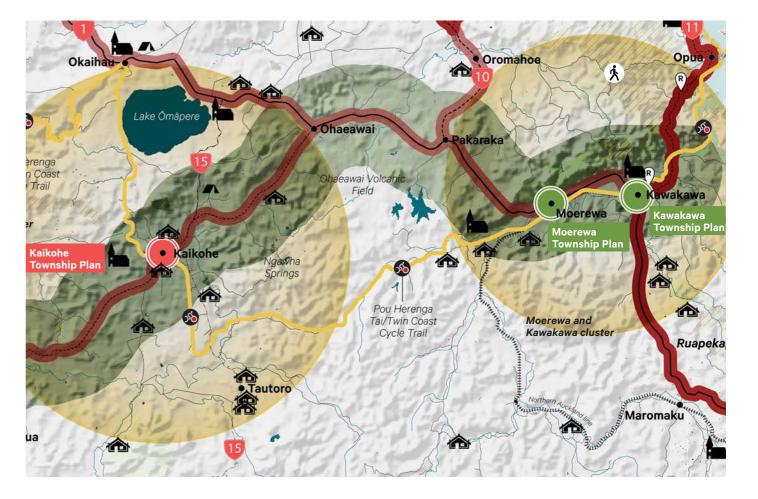
amping is a good way to bring people in to start their cycling cycle in either direction or use the town as a base for day vides an affordable option to offset visitor spend in the town.





Cluster Scale.

EXPERIENCING THE JOURNEY (ROADING INFRASTRUCTURE)		COMING TO LIFE AS A DESTINATION (PUBLIC AND COMMUNAL SP	ACE AND BU	
Problems and risks	Opportunities	Problems and risks	Opportu	
The impact of peak season holiday traffic varies from town to town. Alternative routes for dispersal of traffic congestion are not always available or feasible, and tourism traffic through towns is desirable for businesses.	Stopping places and rest areas should ideally benefit the towns. Directions to parking and rest areas, and walking routes to shops can help relieve pressure on the mainstreet.	Kawakawa is close to Moerewa, and provides most of the services that visitors need. Visitors are more likely to stop in Kawakawa or Kaikohe as the bigger service towns with more diverse offerings.	possibly re art gallery	
The impact of heavy freight vehicles varies from town to town, but	If a heavy freight rail alternative was pursued (subject to Government		that make regular ma	
generally disrupts safe pedestrian and cycle movement across the highway/ byway. A bypass is not always feasible or desirable, especially where this may impact on residential and school areas, and truck stops are generally desirable for business and trade.	review of freight logistics in Northland and Ministry of Transport review of freight movement to Northport via rail), it would take a significant volume of heavy vehicles off the roads and reduce conflicts and safety issues through the towns- particularly Moerewa and Kawakawa. Intermodal terminals that would be developed to service the rail network, would also generate modest employment uplift in strategic	There is a lack of accommodation and housing for families and a growing population in Kawakawa, whereas Moerewa is not identified as a growth area.	Moerewa i Some loca shortages infrastruct also a pote	
	points around the North Auckland Line such as Otiria-Moerewa.	Industrial landuse utilising geothermal energy (such as the proposed	Some indu	
igh vehicle speeds through towns on State Highways and Byways shift that favours cyclists and pedestrians. People out of th walking or cycling through towns will benefit local business		Business Innovation Park near Ngāwha) could provide local employment, but economic benefit should not compromise landscape values, social wellbeing and tourism opportunities.	rail termin e to outweig in close pr	
		There are not enough safe and inclusive youth spaces.	Outdoor s	



Isthmus.

BUSINESSES)

rtunities

ering towns as a 'cluster' when planning services enables ration for complementary rather than competing offerings, or reinforcement of an attraction in multiple locations (like an ery trail). There is an opportunity to build on the attractions ke locals stop, and make that attractive to visitors too- such as markets and convenience stalls.

va is only a 5 minute drive or 20 minute cycle to Kawakawa. cals cycle or run the Cycle Trail to Kawakawa for work. Housing es in Kawakawa could be met by building in Moerewa. Lack of ucture is a limitation (e.g. connected wastewater services) but otential investment opportunity.

ndustrial landuse would be logical near reactivated heavy freight ninals, but the economic benefits for the community would need eigh the potential impacts- such as the Ōtiria-Moerewa terminal proximity to Ōtiria marae.

Outdoor spaces should be busy, vibrant, well-lit and visible with active uses and whanau gathering spaces. Safe youth spaces could also include the library or an indoor community space, have wi-fi, and be mixed/ inter-generational spaces/ hubs in the town centre.





Township Scale.

Kawakawa Big Ideas and Themes

Kawakawa is a small town located at the junction of SH11 and SH1, servicing a population of approximately 1218 people (based on 2013 Census data) and identified as a growth area in the Far North District Plan. It is often referred to as the 'gateway to the Bay of Islands', and visitors travelling north typically stop at the rest area. Kawakawa is prone to flooding in places, which makes sense in the context of the extensive low lying wetlands that supported early flax trade in the area. It is a town of bridges- crossing the streams and wetlands on approach to the town, including the well known '3 hump bridges' at the western approach which are part of the identity of Kawakawa, as well as an obvious road safety issue.

The Hundertwasser toilets are an unusual visitor attraction that Kawakawa is well known for. Friedrich Hundertwasser was an Austrian-born New Zealand artist and architect who also worked in the field of environmental protection. He stood out as an opponent to "the straight line" which is expressed in his buildings. Hundertwasser's design influence has given Kawakawa a distinctive character and recognisable personality. His environmental philosophies are closely aligned with those of mana whenua, and this is expressed in the evolution of Te Hononga Kawakawa Hundertwasser Park- a community led project and partnership with Ngāti Hine for a new community hub and visitor centre in the heart of Kawakawa. Te Mirumiru is a Ngāti Hine run bi-lingual early childhood education centre, and an award-winning example of sustainable environmental design that supports the town's environmental values. In general, Ngāti Hine stories and identity are not expressed visibly in the town, and this has potential to grow.

Pou Herenga Tai- Twin Coast Cycle Trail, runs through the centre of Kawakawa. There is a growing concern that this is not ideal on State Highway One, combined with logging trucks and a rail line. The Bay of Islands Vintage Railway Railway is a heritage railway, and is uniquely the only working railway in New Zealand that travels down a State Highway and through the middle of a busy town. It became the North Island's first railway to be opened after the discovery of coal in 1864, and a rail line was built through to Opua leading to the development of a deep-sea port. The mainstreet railway is a unique attraction, but the multi-modal transport conflicts are a safety concern, particularly during peak tourism season when traffic queues through the mainstreet are common.

Ducklasse and stale	Our set un it is a	Drableme and ricks	Opportupition		
Problems and risks	Opportunities	Problems and risks	Opportunities		
There is a perception of too much open space when the town needs land for growth and development – (i.e. primarily housing and accommodation). Kawakawa is expected to have a population increase of 167 people by 2038. The Domain is not well utilised for recreation or community purposes and could become housing.	 and could support it. Density could increase when coupled with well-designed or restored open space with wider wellbeing benefits. The Domain is not well utilised for acreation or community purposes and could ecome housing. and could support it. Density could increase when coupled with well-designed or restored open space with wider wellbeing benefits. The Domain is Far North District Council owned. In accordance with the Reserves Policy it is managed by the Kawakawa Domain Committee who are elected by the Bay of Islands Community Board. They also manage the land used by the Bowling Club and the Rugby Football club. wawakawa is prone to flooding which can 		Could build a new section of path to bring people into town around the back from Kawakawa Park (where the Twin Coast Coast Cycle Trail currently enters town), via the planned Hundertwasser Memorial Park. People could leave their bikes at a new storage area at the back of the Te Hononga visitor centre and walk around town instead of riding through the main street. There still needs to be consideration given to connecting people from the back of the visito centre to the cycle trail which leaves town on Station Road.		
result in road closures on State Highways. The township is low lying at the base of the hill, and over time erosion and subsidence has occurred behind shops on the south side of the mainstreet.		The three 'hump' bridges are part of Kawakawa's identity, but they are also dangerous when travelling at speed. There are a number of road and footbridge crossings through Kawakawa, and an underpass under the State Highway.	The bridges form a gateway threshold sequence approaching Kawakawa from the west. Natural gateways can help manage speeds and signal the approaching town if designed with a safe systems approach. Bridges are a big opportunity for placemaking, wayfinding, slowing vehicles at gateways, character and identity in Kawakawa. The bridges call all be painted or distinct in some way.		
A significant amount of flood prone land cannot be developed around Kawakawa, particularly the flood zone of the streams and rivers that defines the town edges. The rivers and streams define and link movement through the town but they are weedy, eroding and under-utilised, and need funding and support to address the scale of environmental concern.	Environment, sustainability, health and wellness underpin the town ethos. Te Papa Pāorooro -Echoing wetlands project is gaining	A built edge is needed to create a visible reason for vehicles to low when approaching from the west, i.e. 'urban friction'.	Planning for growth to 'fill in' retail near the hump bridge needs to account for flooding and other restrictions.		
	momentum in partnership with Ngāti Hine and the Kawakawa Hundertwasser Park Charitable Trust (KHPCT) for the restoration of approx. Sha of wetland. This could create significant potential for Kawakawa tourism and community wellbeing. Extended trails and loops linking to Te Hononga could have potential for guided tours- on land and	Kawakawa has the only hospitals in the area. However there is a lack of public transport, shuttles or taxi services to support transport options to healthcare services.	There is the opportunity to expand on the 'Driving Miss Daisy' companion service model. A regular community shuttle within Kawakawa to the hospital and between towns would be supported. A regular bus service as part of FNDC regional transport network is also important.		
There are some innovative tourism initiatives and whānau run businesses that promote the natural and cultural history of the Kawakawa area, but they are not well connected or promoted. There is much more potential to build local loops and guided tours that extend the Cycle Trail experience and encourage visitors to stay another day.	possibly by kayak. are some innovative tourism initiatives hānau run businesses that promote the land cultural history of the Kawakawa put they are not well connected or ted. There is much more potential to ocal loops and guided tours that extend rcle Trail experience and encourage		Slowing all vehicles at thresholds is the starting point. For longer term resolution: the Government has commissioned a comprehensive Upper North Island logistic: and freight review to ensure New Zealand's supply chain is fit for purpose in the longer term. It will include their recommendations the priorities for investment in rail and road in Northland. A full paper is expected later 2019.		
		Vehicle traffic and queuing during peak holiday and tourist season on SH11 and SH1 through the mainstreet of Kawakawa. The existing zebra crossing opposite the Hundertwasser toilets is problematic as tourists use it to take photos and hold up traffic.	Under the Twin Coast Discovery Route (TCDR) Programme Business Case, a number of investigations are included. A Single Stage Business Case (SSBC) for State Highway 11 includes an investigation for the Kawakawa intersection upgrade. The Rest Area Strategy and Plan Business Case looks at the Kawakawa rest area in the same location. Mainstreet queuing is a consideration for the Township Plan to ensure pedestrian modal priority through the mainstreet.		
		Tai Tokerau residents from the wider area as well as visitors come to Kawakawa for the food and hospitality, galleries and shops, but parking and turning on the mainstreet are an issue with loading zones, truck and rail conflicts.	Vehicles could be directed to carparks on side streets and behind the mainstreet via service lanes to disperse traffic. Parking on the mainstreet could be prioritised for disability parking.		

isthmus.

 (\mathbf{T})



Overarching Themes.

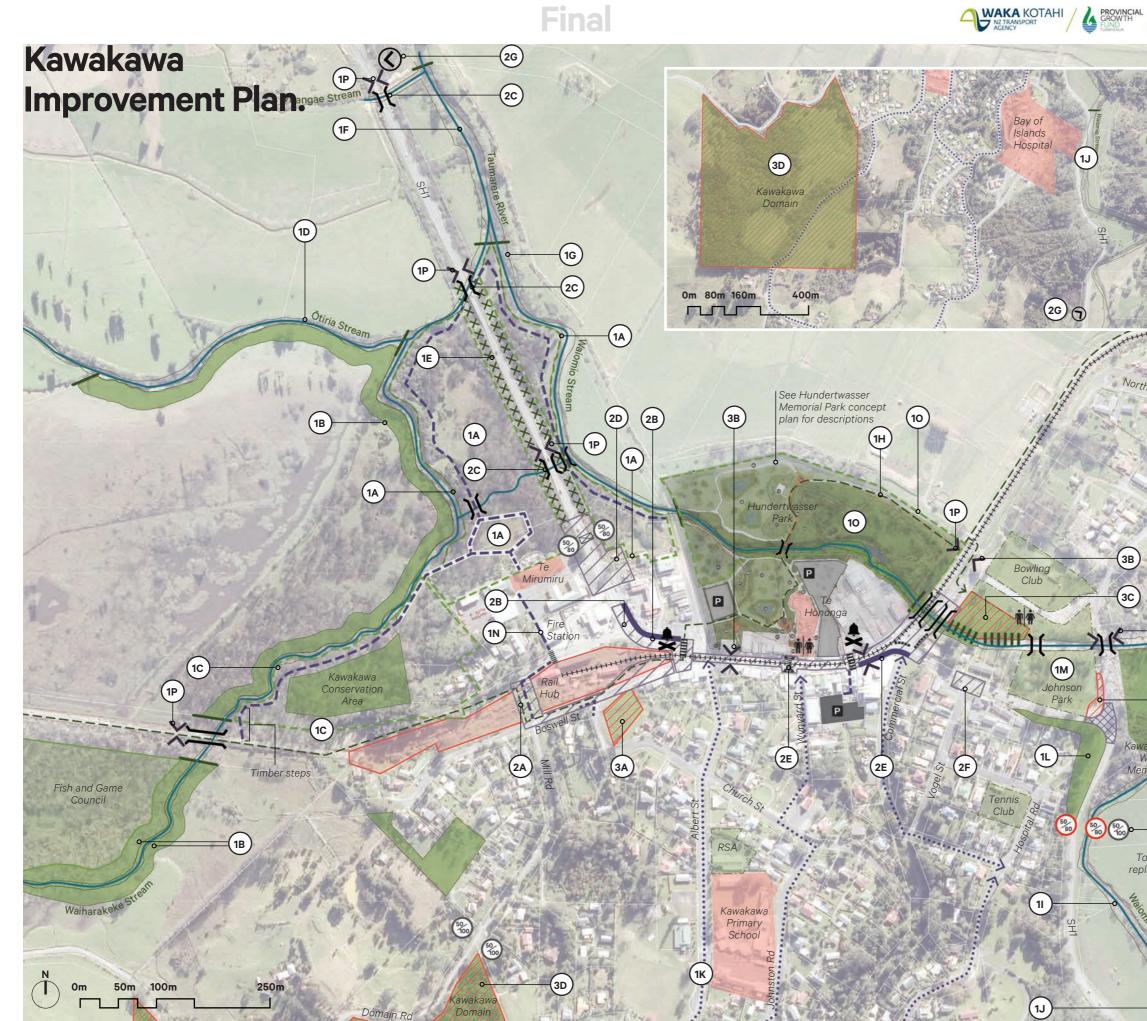
Township Scale.

Problems and risks	Opportunities
It is not obvious where visitors go to seek information	Kawakawa is a mobilised, organised community with big momentum around the new Hundertwasser Park and Te Hononga visitor centre initiatives. The Kawakawa Hundertwasser Park Charitable Trust (KHPCT) is leading the development with the Far North DC as partners. Once completed in 2019, this will provide a central location for 'the joining of people' (Te Hononga). There are multiple potential tourism potential spinoffs from cycleway and rail recognised as part of te hononga and to be harnessed- e.g. trail tours and kayak etc.
Kawakawa is not maximizing its potential for events, conferences, festivals, and other 'programmatic' use of space.	There is an opportunity for conferencing through Te Hononga or similar, and a Ngāti Hine festival on the domain. The Domain could be much better utilized for events and trails- possibly mountain bike trails and loops
The 'Hundertwasser influence' is the distinct personality of Kawakawa, but how could Ngāti Hine stories, te reo, and values shine through and connect people to place?	Rongoā is a potential point of difference- by building on the Kawakawa name and plant reference as a basis for natural indigenous remedies as well as wellness retreats, yoga, Hospital, Ngāti Hine Health Trust.
Places for youth and play are limited, and the proposed skate park in Johnson Park does not have full funding.	Kawakawa could expand on its offering for children and youth, particularly clustered around existing attractions and activities- like the cycle trail and rest areas- Johnson Park and the Vintage Railway. Te Hononga is also likely to offer wi-fi and other interactive opportunities. The indoor heated swimming pool at Bay of Islands College is a drawcard.





	Demograph 1218	Pepulation
		588 633
	45-65 Yrs: 50	<15 //s. 00 Median Age: 33.1 00 05* 11 ⁶
	Ethnic Gro	
	70.9 %	Māori
	41.9 %	European Pacific Peoples
	7.3 % 5.2 %	Pacific Peoples Asian
	1.2 %	Other Ethnicity
	0.3 %	Middle Eastern, Latin American, African
	*Reported as c	counted. Percentages do not add to 100
	Sourced fro	om Stats NZ - 2013 Census Data
	Hazards M	
~	Crash data Analysis Sy	sourced from NZTA - 2019 Crash /stem
	Legend.	
	Flooding	Divers 10 years 8 - 1 - 1 - 1
		River 10 year flood extent River 100 year flood extent
	Crash Fatal	
		Fatal
	•	Serious
	-	
		Minor Non-injury



То

Twin Coast Discovery

Isthmus	
----------------	--

	Legend.	
100	1. Landscape	Improvements.
		Existing reserve
1		Environmental restoration/planting area
1000	××××	Road edge restoration/planting
	11111	Water access
		Pou Herenga Tai - Twin Coast Cycle Trail
	2. Journey Im	provements.
	\times	Pou markers
	(Welcome signage
1	$\langle \cdot \cdot \rangle$	Walkway and cycleway links
10		Road lane surface friction (NZTA P25 & P33 Stds)
H		Roll over or standard kerbs
IE		New footpath connections
		Boardwalk
oad		Existing zebra crossing
Dad		New rasied zebra crossing
		New raised table
1.86		Road corridor upgrades
A.	<u>KXXX</u>	Intersection upgrade (by options)
and I	Ť Ť	Existing public toilets
3	30	Existing speed signage
10	30	Proposed/relocated speed signage -
23		subject to necessary approvals Railway
	A	Proposed railway bells
De.	3. Destination	Improvements.
P)		Park upgrade/play activity
		School/campus/community
1	TITI	Parks/recreation areas
M)	P	Proposed off street parking
	P	Existing off street parking
0	10-100	
		No.31515
wa	- 1.3	
jal		
		A Company and the second se
		2 2 2 2 2 1 1 1 1 1 1 1 1 1 1 1 1 1 1 1
	10 mil	Judan
		Were and
e ed		
ed		
ed		
ed		
ed		

Kawakawa Township Plan | NZTA | November 4, 2019

11/ Land





Delivery Plan Summary.

Plan reference	e	Project Type	Project	Phase/Timeline	e Summary									III Score of
		ecology Markers artwork		Roading, safety and speed management		Destination Play, sports and events Visitor facilities events				Investigate Desi Investigate Desi			ures, Outcomes enefits	
Number	Name	Ad wayfinding	thering amenities	Generation Thresholds and gateways	Road maintenance and improvements	identity, commun and business Gathering Places	ity Information and restors	est			Investigate Desi	gn Build	Low	Medium High
LANDSCAPE			Short Ter	m (1-3 Years)		Mid Term (3-5			Long Term (5-	10Years)				
1A	Wetland Restoration	Q X X Q												
1B	Wetland Restoration													
1C	Wetland Restoration	Ť.												
1D	Stream Restoration	Solution												
1E	SH1 Corridor Three Bridges – enhancement planting.													
1F	Stream Restoration													
1G	Stream Restoration													
1H	Hundertwasser Pk (excluding cycleway)	S À O &												
11	Stream Restoration													
1J	Stream Restoration	(A)												
1K	Domain Hikoi/Street Walk -wayfinding.													
1L	Bank Planting SH1/SH11 Intersection.													
1M	Johnson Park – exotic tree removal and native replanting.													
1N	Te Mirumiru to Station Road Fire Station rear yard walkway.	K C												
10	Cycle Link Hundertwasser Park	× · · · · · · · · · · · · · · · · · · ·												
1P	Pou Markers													
JOURNEY														
2A	Cycleway Rail Crossing, Boswell St and Gillies St to SH1 walkway establishment and upgrade.	A K												
2B	Old Whangae Road SH1 intersection adjustment, Pedestrian and cycle crossing, south bound surface treatment.						_							
2C	treatment. Three Bridges speed management – Hundertwasse themed painting or similar treatment.	er												
2D	Speed management – provide edge definition – planting and/or buildings, signs – raised threshold.													
2E	Existing Pedestrian Crossing dis-establishment, new crossing, bus parking area upgrade.	(A) (Ż												
2F	Vogel St/SH1 turning to/from hospital - road marking/surface treatment.													
2G	North and South gateway signage – before Three Bridges and Waiomio (near Oyster Shop) .	†©?												
DESTINATION														
3A	Bob Thomas Park and play space upgrade.													
3B	Mainstreet Pou and bridge artwork expressing Ngāti Hine through art.													
3C	Johnson Park youth focus upgrades – establish skatepark and youth 'play' space.													
3D	Kawakawa Domain destination upgrades – walking, cycle trail, sports, events.													47



Improvement Projects.

Reference Images.



Final





Improvement Projects.

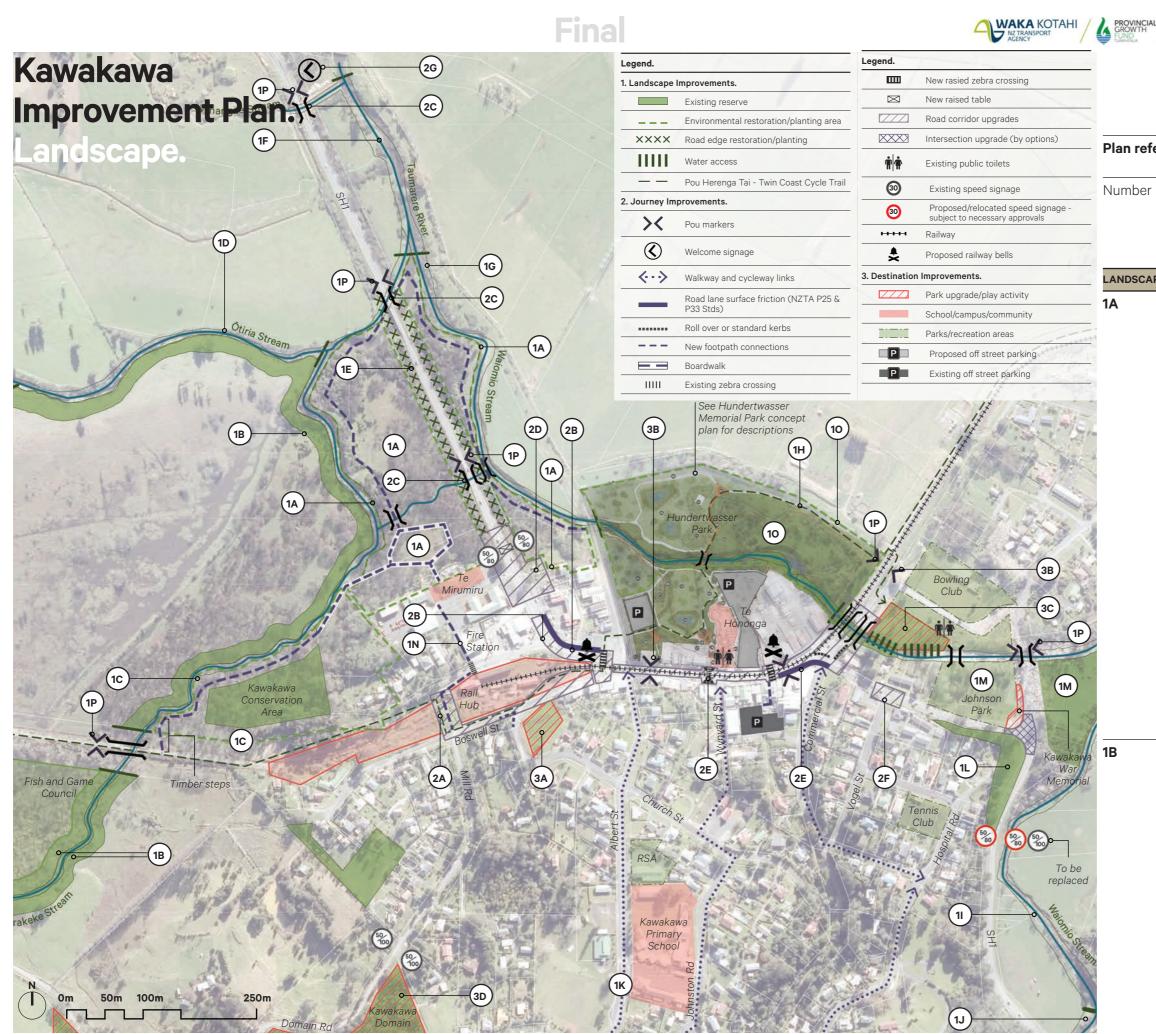
Reference Images.



Final



ape Im	pe Improvements.					
	Te Papa Pāorooro Wetland and Stream Restoration					
\mathbf{D}	Te Papa Pāorooro Stream Restoration – Waiomio Stream - Hundertwasser Park to Hospital.					
	Johnson Park – exotic tree removal and native replanting.					
/ Impro	ovements.					
3	Old Whangae Road SH1 intersection adjustment, Pedestrian and cycle crossing, south bound surface treatment.					
\geq	Speed management – provide edge definition – planting and/or buildings, signs – raised threshold.					
	Existing Pedestrian Crossing dis-establishment, new crossing, bus parking area upgrade.					
tion Im	provements.					
	Bob Thomas Park and play space upgrade.					
\rightarrow	Johnson Park youth focus upgrades – establish skatepark and youth 'play' space.					









reference		Vision statement	Key design move		
Der	Name	Experiencing the Journey, Identify with landscape, coming to life			
CAPE					
Wetland Restoration		Identify with Landscape. Te Papa Pāororo - the echoing	Healthy Awa. Repairing edges and connections		

wetlands

Wetland Restoration Identify with Landscape. Te Papa Pāororo - the echoing wetlands

Healthy Awa. Repairing edges and connections

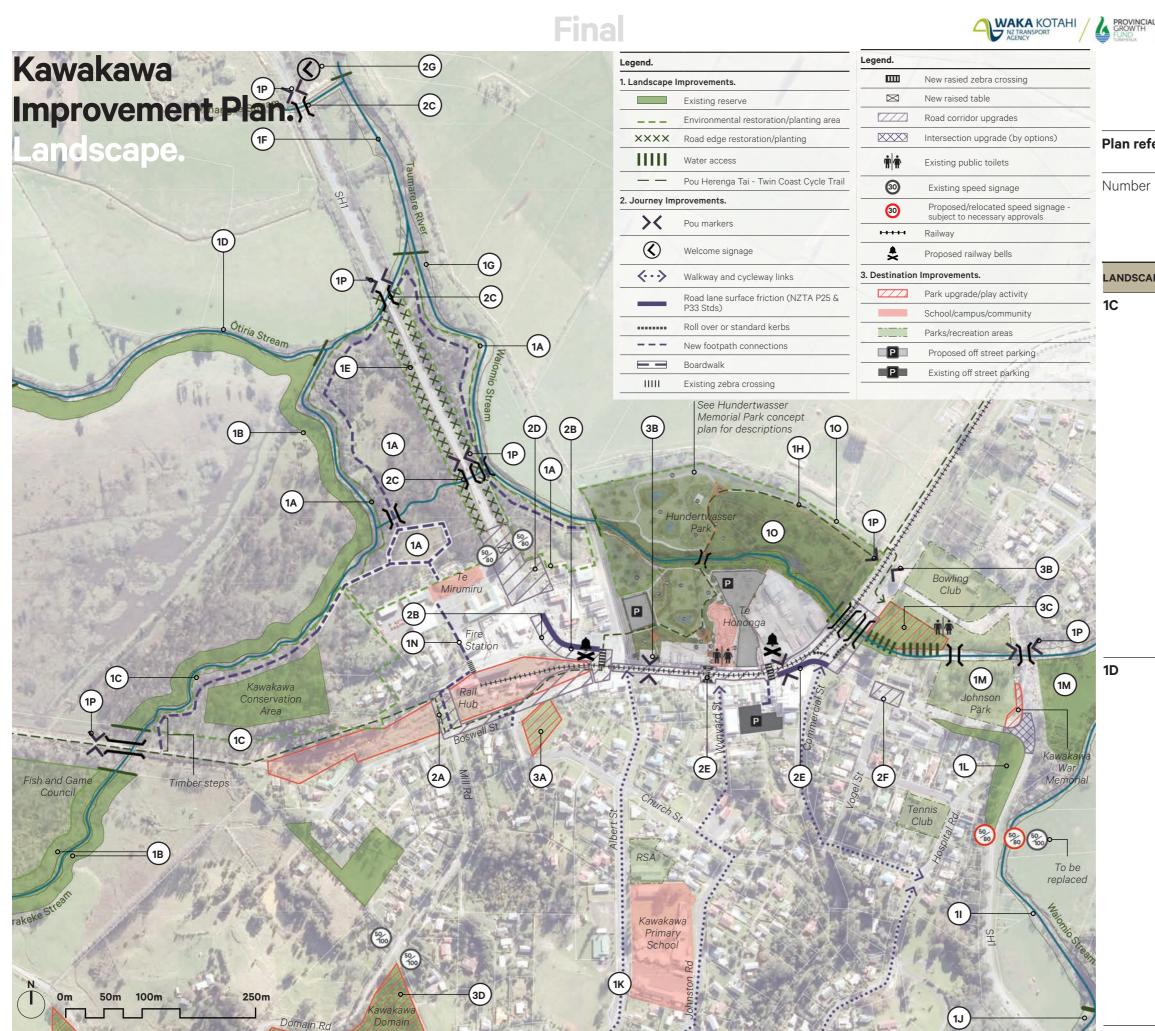


Improvement Plan.

Landscape.

Project type	Intended outcome	Project location	Description	Project inter-dependency	Delivery Timeframe			Key risks
Journey, Destination, Landscape	Create Grow Change Improve			Improvement project reference	Short (1-3 years)	Mid (3-5 years)	Long (5-10 years)	
Landscape Environment and ecology, Markers artwork and wayfinding, Ease of pedestrian movement Destination Experience, identity, community and business	Improve	Ngâti Hine land North Bridge through to Te Mirumiru	Restoration of approx 5 Ha wetland owned by Ngāti Hlne (Northcorp) as significant component of Te Papa Pāorororo and consistent with that project including willow and other weed removal, replanting (assume 1ha/20%) and managed natural regeneration to remainder. Provision of timber boardwalk and formed aggregate paths (approx 500m of each), including boardwalk under middle bridge (30m) and bridge (20m) near south bridge connecting walking access to Hundertwasser Park (via 1G), Te Mirumiru and railway embankment/cycleway (via 1c) (Boxed gravel steps (20m) artworks and interpretation. Ongoing animal and pest management. Assumed no fencing is required. Artificial habitat creation where potential educational benefits seen e.g weta homes		Establish Partnerships - Investigate Coordinate with Ngāti Hine Health Trust and wider Kawakawa community to confirm appropriate kaupapa. Develop partnerships other parties NRC, FNDC and Northland Fish and Game Council. Design Prepare Masterplan and engage ecological + cultural expertise e.g. Mauri model. Confirm timing for future Taumārere River Flood Management - identify restoration opportunities outside potential flood works (if any) zone. Prepare maintenance and management strategies. Detailed design for boardwalk and aggregate path sections (with reference to flood scheme works). Kaumatua kõreo to inform artwork briefs. Implement Ensure NRC Tāumarere Flood works do not conflict before commencing physical works (planting, fencing). Undertake willow and other weed removal to entire 1a area. yr 1+ Undertake animal pest control to entire 1a area (ongoing). yr1+ Planting to 3000m ² Form Te Mirumiru boardwalk link Yr3 325m x 2.5m (avoid future flood protection works) Artwork 2x pou in association Te Mirimiru boardwalk section	accomodate natural regeneration patterns. Implement Ongoing weed and and pest control. Planting to 3000m ²	Partner, investigate Coordinate with Tāumarere floodworks Adapt restoration management to accommodate natural regeneration patterns Implement Ongoing weed and and pest control. Planting to 4000m ² Yr 6 - assumed Tāumarere Flood works completed. Construct boardwalk under middle bridge 50mx 2.5m Construct bridge over Waiomio tributary at South Bridge 20m. Construct bridge over Waiomio tributary at South Bridge 20m. Construct second 20 m x 2.5m timbe bridge across tributary north of Te Murumiru boardwalk Construct boardwalk 75m x 1.5m connection Te Murimuru boardwalk to 1C. Construct 1.5m wide aggregate path connecting Te Murimuri boardwalk to middle bridge boardwalk 350m Construct 1.5m wide aggregate path from middle bridge boardwalk along west back Waiomio within 1A 350m. Artwork roll out. Public opening of stages. Monitoring of Mauri outcomes/ ecological health. Postgraduate study opportunity Ongoing cultural and ecological tourism opportunity development where appropriate.	Costs associated with planting are high/ prohibitive. Portion of existing native vegetation may be greater, potential for natural regeneration may be greater reducing overall costs (opportunity)
Landscape: Environment and ecology. *Items excluded fron Kawakawa Townshi	Ū	Crown Land/ Esplanade Reserve west side of Otiria Stream - Waiharakeke Stream	Crown Land (FNDC zone Conservation) - riparian land parcel. Restoration of (A) 1120m by nom 20m width (22400 m ²) west side of Ōtiria Stream - Waiharakeke Stream confluence (to rail embankment). (B) 2000mx 40m (80000m ²) wide Waiharakeke Stream both sides from Railway embankment to Taumatamakuku Settlement Road. Weed removal, pest control and appropriate planting. Waterway (awa) access by kayak as part of larger cultural and/or ecological experience. Opportunity for coordination across stakeholders such as Ngāti Hine, NRC, FNDC and Fish and Game. Assumed to be fenced. Cultural and ecological tourism opportunities initiated by Ngāti Hine and local community as part of a wider package. Monitoring of Mauri outcomes/ecological health. Postgraduate study opportunity	1B, 1C, 1D, 1F, 1G	Investigate/Partner Coordinate with Ngāti Hine, DOC, FNDC , Kawakawa/Moerewa communities. Undertake ecological and cultural assessments. Design Prepare masterplan to guide weed removal, planting and maintenance and plan natural regeneration management strategies. Implement Undertake weed management substantially willow poisoning and cutting (allow to 1/3 area = 35000m ²). Assume native regeneration therefore minor planting nom 10% = 10000m ² . Commence staged plantings 2000 m ² Yr 1, 4000 m ² yrs 2 and 3. Undertake post summer and post winter invasive weed control - walk through cut regrowth and apply herbicide. Undertake ongoing animal pest management all area - allow to contract out -economies of scale where combined with 1A, 1B,1C,1D,1F, 1G. Allow 100m fence repair.	Partner, Investigate Coordinate with Tāumarere floodworks Adapt restoration management to accommodate natural regeneration patterns. Implement Ongoing weed and and pest control -modify restoration and pest control approach where necessary. Undertake 3000m ² restoration planting	accommodate natural pattern Implement	Extent of future flood mitigation works limit area available to progress project Background information may be lacking e.g cultural heritage assessments, ecological studies and background information may be lacking - equally may be present Timeframe for delivery does not allow for scale and is delayed. Costs associated with planting are high/ prohibitive. Portion of existing native vegetation may be greater, potential for natural regeneration may be greater reducing overall costs (opportunity)











reference		Vision statement	Key design move		
ber	Name	Experiencing the Journey, Identify with landscape, coming to life			
SCAPE					

Wetland	
Restoration	

Identify with Landscape. Te Papa Pāororo - the echoing wetlands

Healthy Awa. Repairing edges and connections

Stream Restoration

Identify with Landscape. Te Papa Pāororo - the echoing wetlands

Healthy Awa. Repairing edges and connections



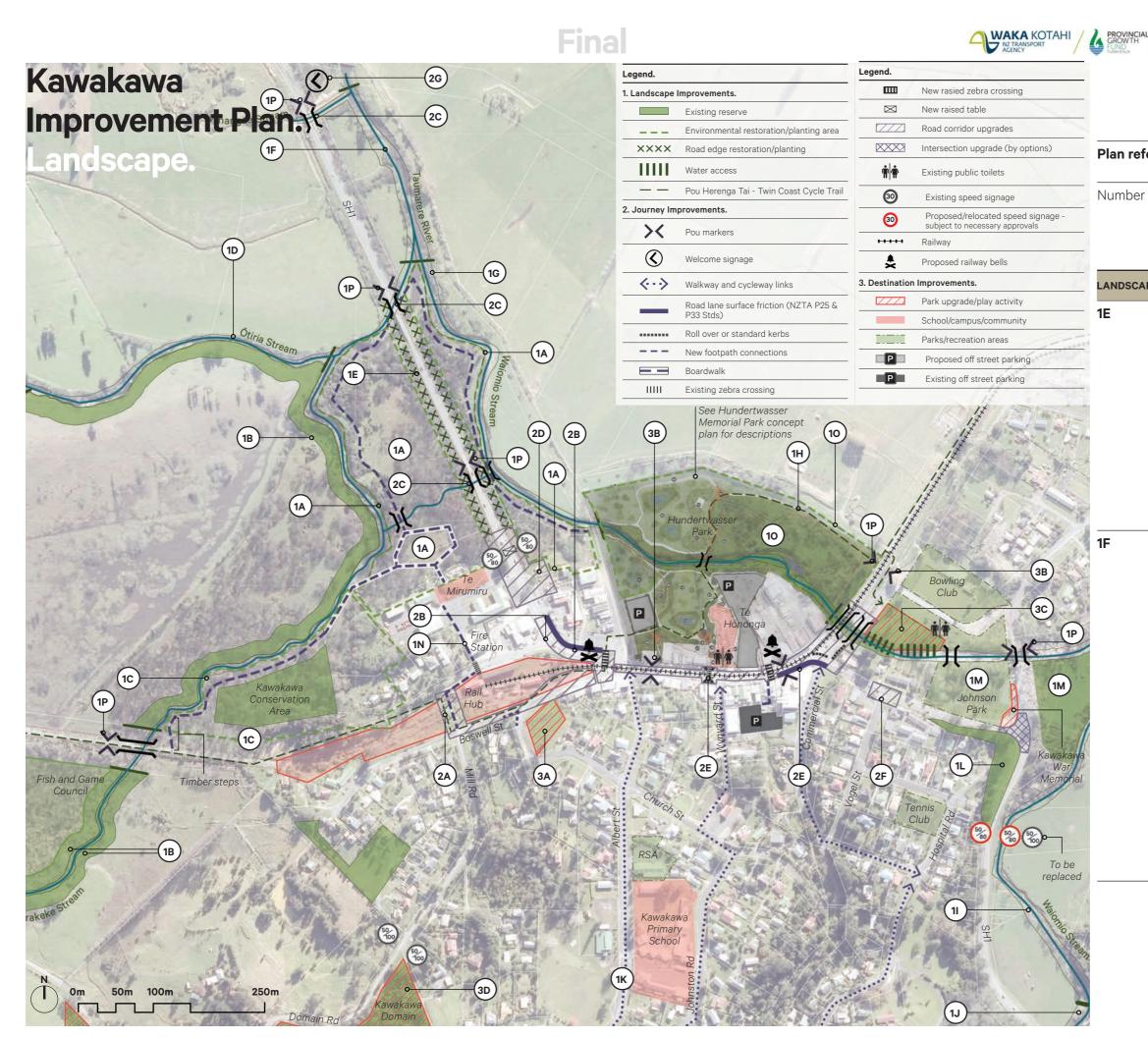
Improvement Plan.

Landscape.

Project type	Intended outcome	Project location	Description	Project inter-dependency	Delivery Timeframe			Key risks
Journey, Destination, Landscape	Create Grow Change Improve			Improvement project reference	Short (1-3 years)	Mid (3-5 years)	Long (5-10 years)	
Landscape Environment and ecology, Ease of pedestrian movement	Improve	Waiharakeke Stream between railway embankment and Otiria Stream	Land Parcels - River FNDC District Plan + Station Road paper road Restoration of 800m by 10m width (8000m ²) (all measures nominal) being the east bank of the Waiharakeke Stream. Weed removal, pest control, and 20% planting 160m ² . Planting 'best practice' 10m each side of stream edge (NRC publication - Clean Streams, A Guide to Riparian Management in Northland - reprinted June 2018) Waterway (awa) access by kayak as part of larger cultural and/or ecological experience. 1.2 m wide boxed aggregate path connection from Ngāti Hine land (1A) to cycleway rail embankment at bridge via Station Road paper road (305 m), shorter length of boardwalk (70 m) via two small crown land parcels and the riverbank (these sections likely boardwalk). Opportunity for coordination across stakeholders such as Ngāti Hine, NRC, FNDC DOC, Fish and Game and private landowners.	1A, 1C, 1D, 1F, 1G	Partner, Investigate Coordinate with Ngâti Hine,NRC, FNDC, DOC. Kawakawa/Moerewa communities. Undertake ecological and cultural assessments. Design Prepare masterplan to guide planting and maintenance strategy. Implement Ensure NRC Täumarere Flood works do not conflict before commencing physical works (planting, fencing). Undertake weed management as per strategy. Undertake stock exclusion fencing where non existent or in need of repair (100m). Commence staged plantings and 5yr maintenance, adapt management based on natural patterns of regeneration.	Partner, Investigate Coordinate with Taumārere floodworks Adapt restoration management to accommodate natural pattern Implement Ongoing weed and and pest control. Artificial habitat creation where benefits seen (potential tuna habitat, specific bird habitat -study identify opportunities). Adapt management strategies to modify restoration approach where necessary Public opening of stages. Cultural and ecological tourism opportunities initiated by Ngāti Hine and local community as part of a wider package.	Partner, Investigate Coordinate with Taumārere floodworks Adapt restoration management to accomodate natural pattern I Implement Ongoing weed and and pest control - modify restoration and pest control approach where necessary. Establish 70m boardwalk connection (though 1c) and 305m x1.2w boxed aggregate paths to railway embankment include 20m timber steps to make approx 5m elevation change to railway embankment 2x Pou (or similar) to railway embankment/cycleway connection. Monitoring of Mauri outcomes/ ecological health. Postgraduate studi opportunity Ongoing cultural and ecological tourism opportunity development where appropriate.	heritage assessments, ecological studies and background information ma be lacking Timeframe for delivery doe not allow for scale and is delayed. Cost associated with boardwalk construction Costs associated with planting are high/ prohibitiv portion of existing native
Landscape Environment and ecology	Improve	Otiria Stream from confluence with Waiharakeke north -west to SH1	Identified as River FNDC District Plan. Passes through privately owned land (1700 m) Establish appropriate weed removal and retention of native plant species (assumed substantially weeds pending assessment), pest control, fencing and appropriate planting (best practice- min 10m each side of stream therefore 34000m refer NRC publication - Clean Streams, A Guide to Riparian Management in Northland - reprinted June 2018) Opportunity for coordination across stakeholders such as Ngāti Hine, NRC, FNDC, Fish and Game, Landowner and Moerewa/Kawakawa community.	1A, 1B, 1C	Partner and Investigate Coordinate with Owners. Coordinate with NRC Tāumarere future flood works, and with other potential partners/ stakeholders Undertake ecological (review of existing native plant component) and cultural assessments. Design Prepare high level planting plan and fencing plan (if not already fenced) to guide stream planting. Implement Ensure NRC Tāumarere Flood works do not conflict before commencing physical works (planting, fencing). Undertake weed management as per strategy. Assumed fence (Google Earth) allow stock exclusion fencing where non existent or in need of repair. Commence staged plantings (3400m ² per year) and 3 yr maintenance. Adapt management based on performance of restored areas, encourage natural regeneration where it occurs.	year) and 3yr maintenance and adapt management based on performance of restored areas.	future flood works, and with other partners/stakeholders. Ensure NRC Tāumarere Flood works do not conflict before commencing physical works (planting, fencing). Undertake ongoing weed management	heritage assessments, ecological studies and background information ma be lacking - equally may be

Landscape Environment and ecology	Improve	Otiria Stream from confluence with Waiharakeke north -west to SH1	Identified as River FNDC District Plan. Passes through privately owned land (1700 m) Establish appropriate weed removal and retention of native plant species (assumed substantially weeds pending assessment), pest control, fencing and appropriate planting (best practice- min 10m each side of stream therefore 34000m refer NRC publication - Clean Streams, A Guide to Riparian Management in Northland - reprinted June 2018) Opportunity for coordination across stakeholders such as Ngāti Hine, NRC, FNDC, Fish and Game, Landowner and Moerewa/Kawakawa community.	1A, 1B, 1C	Partner and Investigate Coordinate with Owners. Coordinate with NRC Tāumarere future flood works, and with other potential partners/ stakeholders Undertake ecological (review of existing native plant component) and cultural assessments. Design Prepare high level planting plan and fencing plan (if not already fenced) to guide stream planting. Implement Ensure NRC Tāumarere Flood works do not conflict before commencing physical works	Implement Coordinate with Owners. Coordinate with NRC Tāumarere futu works, and with other partners/stake Ensure NRC Tāumarere Flood works conflict before commencing physica (planting, fencing). Undertake ongoing weed manageme Commence staged plantings (3400r year) and 3yr maintenance and adapt management based on perform restored areas.
---	---------	--	---	------------	---	--











reference		Vision statement	Key design move		
Der	Name	Experiencing the Journey, Identify with landscape, coming to life			
SCAPE.					
	SH1 Corridor Three Bridges – enhancement planting.	Identify with Landscape. Te Papa Pãororo - the echoing wetlands	Healthy Awa. Repairing edges and connections		

Stream Restoration Identify with Landscape. Te Papa Pāororo - the echoing wetlands

Healthy Awa. Repairing edges and connections



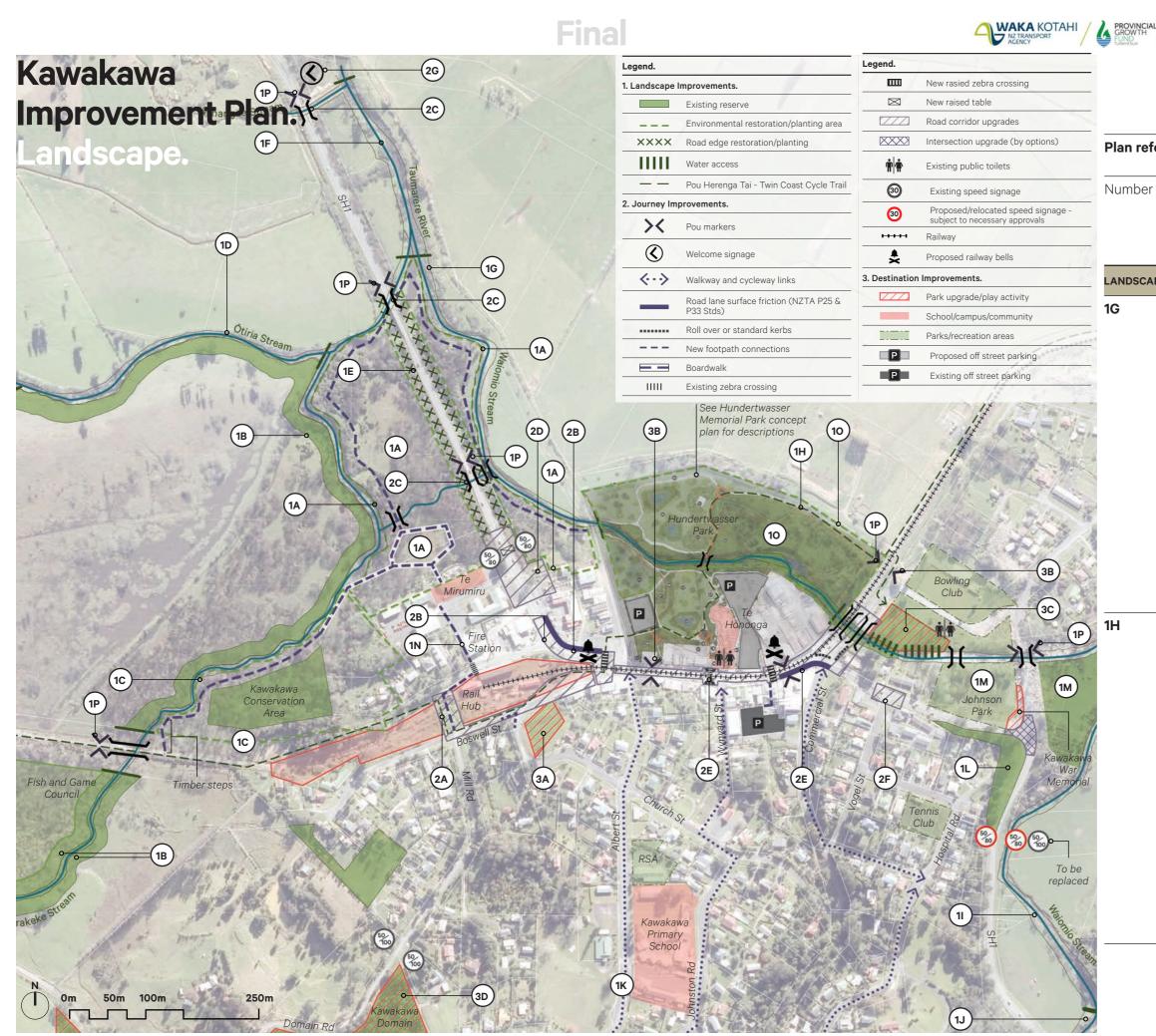
Improvement Plan.

Landscape.

Project type	Intended outcome	Project location	Description	Project inter-dependency	Delivery Timeframe	
Journey, Destination, Landscape	Create Grow Change Improve			Improvement project reference	Short (1-3 years)	Mid (3-5 years)
Landscape: Environment and ecology. Journey Roading, safety and speed management, Thresholds and gateways	Improve Grow (restorative partnerships)	SH1 Three Bridges area	SH1 designation. From Middle Bridge to Te Mirumiru. Nom 5m strip and approx 380m each side - assume 40% replanting once weeds removed (1520m ²). Weed Removal and planting to support wetland restoration and Kawakawa identity	2D, 3B	Investigate Coordinate with Ngâti Hine, NZTA Kawakawa/Moerewa communities. Undertake ecological assessment. Design Prepare planting drawings to guide planting and maintenance strategy. Implement Undertake weed management (3800 m ²) Undertake planting and maintenance (1520 m ²)	Implement Undertake weed management and p maintenance.
Landscape Environment and ecology	Improve	Taumarere/ Kawakawa River from North Bridge to Waiomio Stream and Waiharakeke Stream confluence	Identified River FNDC District Plan plus private land holding Approx 275m x 20m (5500m ²) Taumārere riparian corridor from confluence of Waiomio and Waiharakeke Streams to Whangae Stream confluence with Taumārere River (including Whangae Steam under North Bridge. Planting 'best practice' 10m each side of stream edge (NRC publication - Clean Streams, A Guide to Riparian Management in Northland - reprinted June 2018). All measurements approximate. Weed removal, fencing, replanting and maintenance. Coordinate with Ngāti Hine, NRC, FNDC and Kawakawa community. Investigate ecological tourism opportunities such as guided kayak tours.	1A, 2B, 3C	Partner and Investigate Coordinate with landowners, Ngāti Hine, FNDC, Kawakawa/Moerewa communities. Undertake ecological and cultural assessments. Design Prepare masterplan to guide planting and maintenance strategy. Implement Ensure NRC Tāumarere Flood works do not conflict before commencing physical works (planting, fencing). Undertake weed management as per strategy. Undertake fence repair (7 wire) where non existent or in need of repair (allow 100m). Commence staged plantings (approx 1800m3 per period or 550m ² per year) nominally and 5yr maintenance. Consider planting more extensively where resources or engineering works allow. Adapt management approach based on performance of restored areas and the degree of natural revegetation.	Implement Coordinate with Landowners, Ngāti Hine, DOC, FNDC, Kawakawa/Moerey communities. Undertake weed management as per strategy. Continue staged plantings nominally 1800m ² per period or 550m ² per year 5yr maintenance Consider planting more extensively v resources or engineering works allov Adapt management approach based performance of restored areas and th degree of natural revegetation.



		Key risks
	Long (5-10 years)	
d plant		Limited access for weed clearance and maintenance.
		Site investigation may indicate higher portion of weeds than estimated.
		May require Cultural Heritage, Archaeological and ecological assessments in the vicinity of the bridge
iti prewa per	Implement Coordinate with landowners, Ngāti Hine, DOC, FNDC, Kawakawa/Moerewa communities. Undertake weed management as per strategy.	Significant deposition in Whangae Stream channel evident in Google Street View photos - permanent excavator access my be required.
ally 'ear) and ly where llow.	Continue staged plantings (nominally 1800m ² per period or 550m ² per year) and 5yr maintenance Consider planting more extensively	NRC Taumārere Flood protection works may effect timing and design.
sed on d the	where resources or engineering works allow. Adapt management approach based on performance of restored	Flooding causes recurring fence blow out in vicinity Whangae Stream
	areas and the degree of natural revegetation. Monitoring of Mauri outcomes/ ecological health. Postgraduate study opportunity in conjunction with adjacent stages. Ongoing cultural and ecological tourism opportunity development where appropriate.	Costs associated with planting are high/ prohibitive. The portion of existing native vegetation may be greater, potential for natural regeneration may be greater reducing overall costs
		May require additional Cultural Heritage and Archaeological assessments









reference		Vision statement	Key design move	
Der	Name	Experiencing the Journey, Identify with landscape, coming to life		
SCAPE.				

Stream	
Restoration	

Identify with Landscape. Te Papa Pāororo - the echoing wetlands

Healthy Awa. Repairing edges and connections

Hundertwasser Identify with Pk (excluding cycleway)

Landscape. Te Papa Pāororo - the echoing wetlands

Healthy Awa. Repairing edges and connections

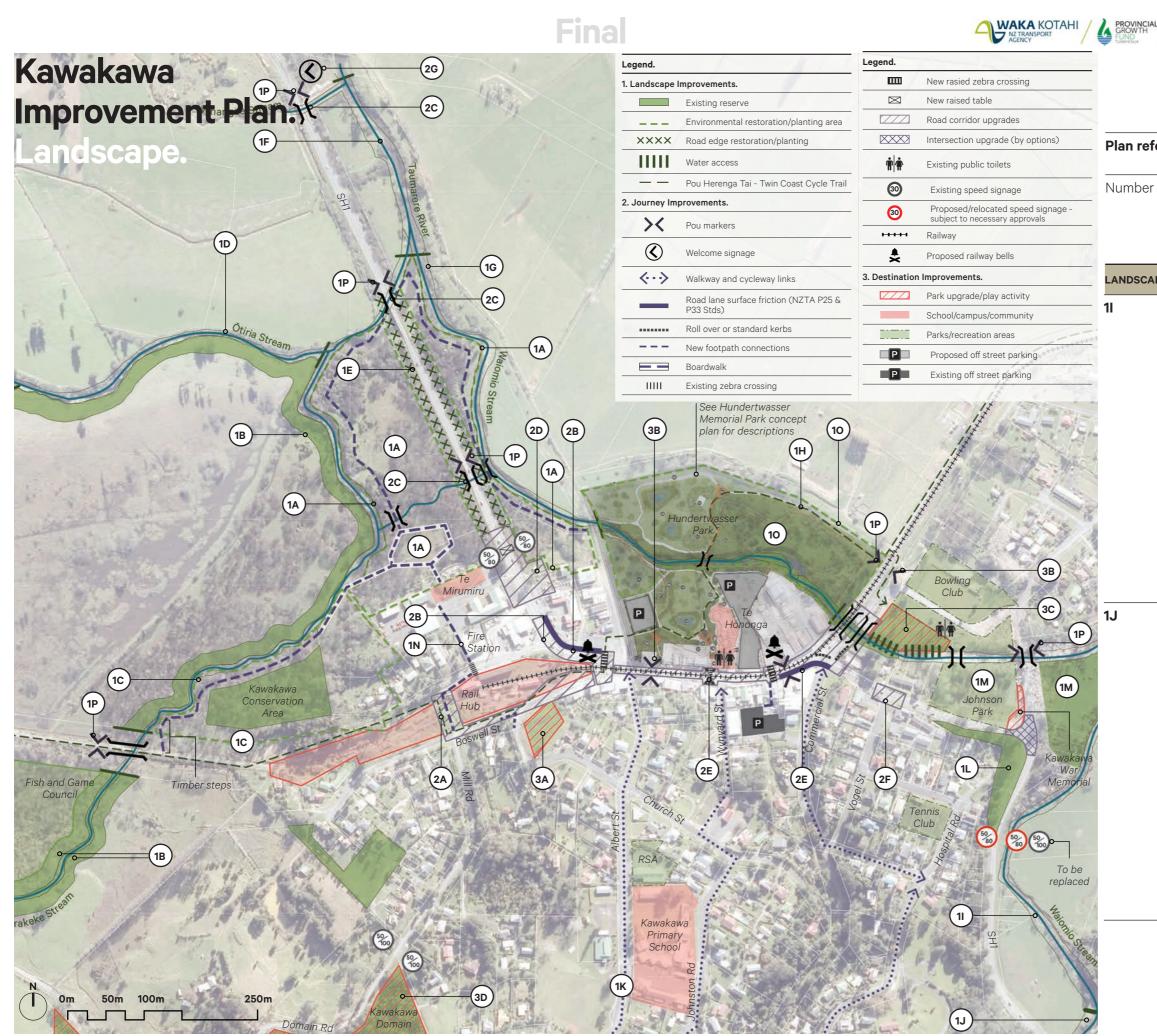


Improvement Plan.

Landscape.

Project type	Intended outcome	Project location	Description	Project inter-dependency	Delivery Timeframe			Key risks
Journey, Destination, Landscape	Create Grow Change Improve			Improvement project reference	Short (1-3 years)	Mid (3-5 years)	Long (5-10 years)	
Landscape Environment and ecology	Improve	Waiomio Stream from confluence with Waiharakeke Stream through to Hundertwasser Park	Identified River FNDC District Plan plus private land holding Waiomio/Waiharakeke confluence to boundary Hundertwasser Park. Nom 500 m length x 10m wide (5000 m ²) NOTE this is east side of the stream only against 1A and a further 2000m ² (100 m both sides) 1A to Hundertwasser Park (see NRC publication - Clean Streams, A Guide to Riparian Management in Northland - reprinted June 2018). All measurements approximate. Weed removal, animal pest control fencing maintenance, replanting and maintenance. Coordinate with Ngâti Hine, NRC, FNDC and Kawakawa community. Investigate ecological tourism opportunities such as guided kayak tours.	1A, 1F, 1H	Investigate Coordinate with Landowners, Ngāti Hine, FNDC , Kawakawa/Moerewa communities. Undertake ecological and cultural assessments. Design Prepare masterplan to guide planting and maintenance strategy. Implement Ensure NRC Taumārere Flood works do not conflict before commencing physical works (planting, fencing). Undertake weed and pest management as per strategy to all areas. Undertake stock exclusion fencing (existing permanent 3 wire electric) where non existent or in need of repair (allow 100m repairs). Commence staged plantings 700m ² per year (2100m ² per period) and 5yr maintenance where not affected by NRC Tāumarere Flood works. Consider planting more extensively where resources or engineering works allow. Adapt management based on performance of restored areas and natural regeneration patterns emerging.	 Hine, DOC, FNDC, Kawakawa/Moerewa communities. Undertake weed and pest management as per strategy. Commence staged plantings 700m² per year (2100m² per period) and 5yr maintenance where not affected by NRC Taumārere Flood works. Consider planting more extensively where resources or engineering works allow. Adapt management based on performance of r restored areas and natural regeneration patterns emerging. 	Implement Coordinate with landowners, Ngāti Hine, DOC, FNDC, Kawakawa/ Moerewa communities. Undertake weed and pest management as per strategy. Commence staged plantings 700m ² per year (2100m ² per period) and 5yr maintenance where not affected by NRC Taumārere Flood works. Consider planting more extensively where resources or engineering works allow. Adapt management based on performance of restored areas and natural regeneration patterns emerging. Monitoring of Mauri outcomes/ ecological health. Postgraduate study opportunity in conjunction with adjacent stages. Ongoing cultural and ecological tourism opportunity development where appropriate.	NRC Täumarere Flood works have high likelihood of impacting on replanting timing requiring adjustments across years. Planting costs where large areas are proposed impact on funding or the ability of community nurseries to provide. Costs associated with planting are high/ prohibitive. However the portion of existing native vegetation may be greater. Potential for natural regeneration may be greater reducing overa costs (opportunity).
Landscape Environment and Ecology, Markers artwork and wayfinding, Ease of pedestrian movement Destination Play sports and events, Experience, identity, community and business, Gathering places	Improve	Rural production land parcels bounded by (least) SH1, (West) Rail corridor, (South) existing commercial area (North) and/including Bridge Street paper road. Refer Hundertwasser Park Concept masterplan	Weed removal, nursery construction, riparian planting 375m by 10m each bank (7500m ²) (see NRC publication - Clean Streams, A Guide to Riparian Management in Northland - reprinted June 2018), community orchard, park furniture, gravel car parking (1200m ²), raised earth stage platforms, timber and earth terraces to Waiomio Stream, purpose built stormwater water filtration wetland, bush restoration planting (approx 25000m ²), 750m x 3m (width varies) wide compacted aggregate paths (excluding cycleway paths, bridge, boardwalk- see 10), concrete staircase (4m elevation x 3.5m wide), 250m ² timber deck(below 1m in height). Also excluded are hard works in the vicinity of Te Hononga to avoid overlap with Building works associated budget - these include plaza connections to street and around new building perimeter, furniture in these areas including waharoa, and carparking associated with the building. Provision for artistic input into design recognising Ngāti Hine narrative and Hundertwasser philosophy in works execution.		Investigate/Partner Assumed to be completed by KHPCT and Ngāti Hine. Design Prepare detailed design drawings for all elements to guide planting and maintenance strategy. Implement Trimming and shaping earthworks to form park levels (40000m ²) mounding and platforms, carpark formation (gravel in short term) - sensitive reforming of existing levels. Commence parkland planting where sites available,- including community orchard (30 fruit trees) and specimen trees (100 no. 451). Restoration weed removal/planting of Waiomio Stream (750m ² per year or 2500m ² per period) where confirmed as outside Taumārere flood protection works. Establish stormwater wetland 400m ² including rush planting (400m ²). Create 150m gravel path connection to Old Whangae Road carpark. Provision for artistic input into design recognising Ngāti Hine narrative and Hundertwasser philosophy in works execution.	inputs for any elements held over Implement Timber and earth terraces to Waiomio Stream. Create remaining gravel path connections 600m x nom 3m (width varies) (note excludes 10 below). Install	hard surface - bespoke concrete 200m ² . Provide art and sculptural elements, provide wayfinding and interpretative signage. Complete	differing estimates. Planting costs where large areas are proposed impac on funding or the ability of community nurseries to provide.











reference		Vision statement	Key design move	
Der	Name	Experiencing the Journey, Identify with landscape, coming to life		
SCAPE.				

Stream	
Restoration	

Identify with Landscape. Te Papa Pāororo - the echoing wetlands

Healthy Awa. Repairing edges and connections

Stream Restoration

Identify with Landscape. Te Papa Pāororo - the echoing wetlands

Healthy Awa. Repairing edges and connections

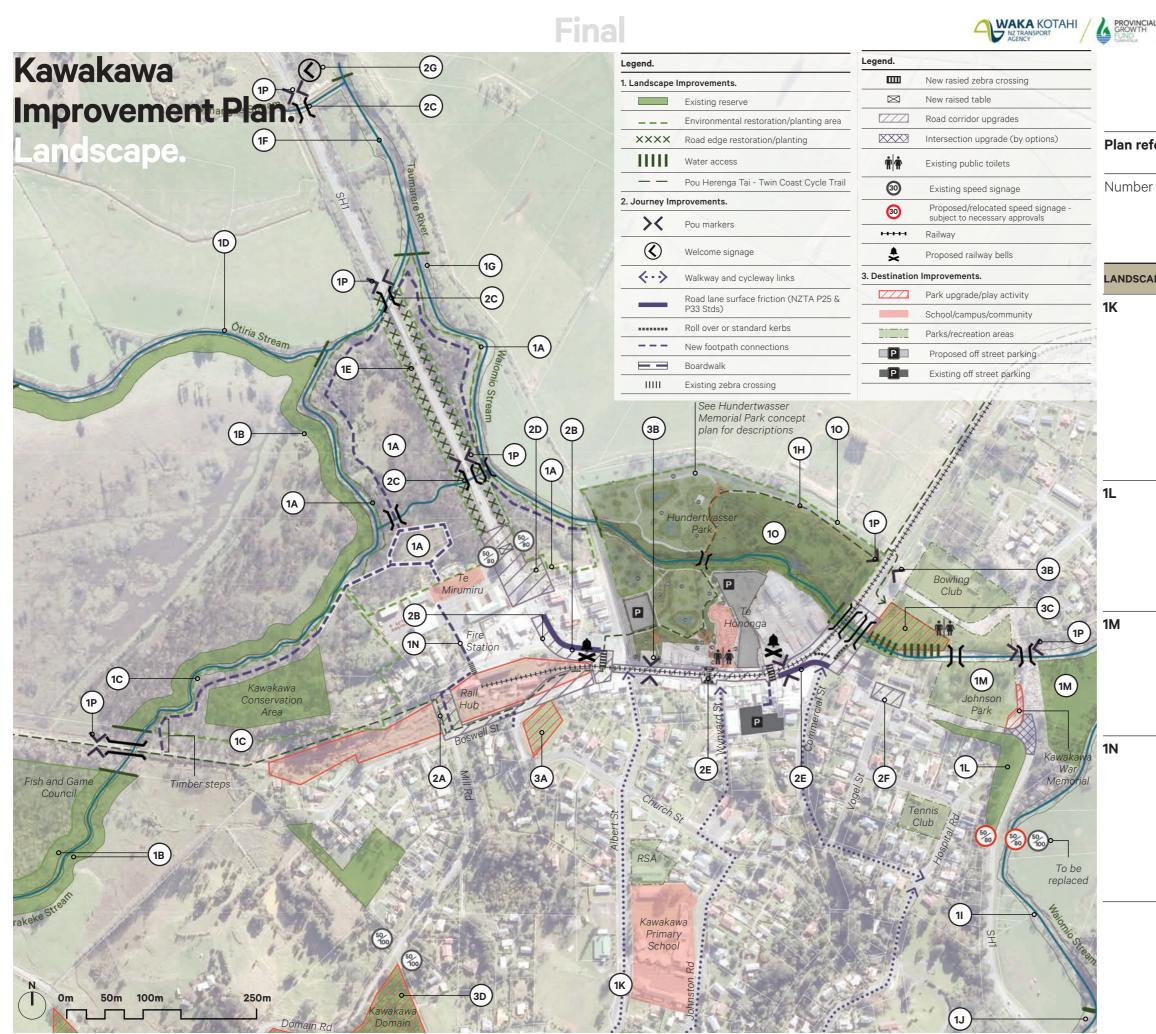


Improvement Plan.

Landscape.

Project type	Intended outcome	Project location	Description	Project inter-dependency	Delivery Timeframe			Key risks
Journey, Destination, Landscape	Create Grow Change Improve			Improvement project reference	Short (1-3 years)	Mid (3-5 years)	Long (5-10 years)	
Landscape Environment and ecology, Access to water	Improve	Waiomio Stream Johnson Park through to adjacent Hospital (in plan view)	Identified as River FNDC District Plan Private Owners, FNDC (Johnson Park). Coordinate with Ngāti Hine, NRC, and Kawakawa community. Investigate ecological tourism opportunities such as guided kayak tours.Waiomio Stream from Hundertwasser Park east boundary through Johnson Park to SH1 at approx Hospital (in plan). Nom 1050m length x 20m wide (21000 m ²). All measurements nominal. Planting 'best practice' 10m each side of stream edge (NRC publication - Clean Streams, A Guide to Riparian Management in Northland - reprinted June 2018). Weed removal, fencing south of Johnson Park (1500m permanent timber post 3 wire electric), replanting to 90% area (18900m ²) Base replanting on 1890m ² per year for 10 yrs, alter as funds/resources allow. Maintenance 5yrs post planting stage. Investigate ecological tourism opportunities such as guided kayak tours (where sufficient stream depth). Ensure NRC Tāumarere Flood works do not conflict before commencing physical works (planting, fencing).	1H, 1J	Investigate Coordinate with Landowners, Ngâti Hine, FNDC , Kawakawa/Moerewa communities. Undertake ecological and cultural assessments. Design Prepare masterplan to guide planting and maintenance strategy. Implement Ensure NRC Tāumarere Flood works do not conflict before commencing physical works (planting, fencing). Undertake weed and pest management as per strategy. Undertake stock exclusion fencing to length of planting, except where directly abutting road, and seal with temporary planting Commence staged plantings 1890m ² per yr (nominally 100m each side per year and 5yr maintenance Consider planting more extensively where resources or engineering works allow. Adapt management based on performance of restored areas and natural regeneration patterns emerging.	DOC, FNDC , Kawakawa/Moerewa communities. Undertake weed and pest management as per strategy. Continue staged plantings 1890m ² per yr and 5yr maintenance Consider planting more extensively where resources or engineering works allow. Adapt management based on performance of restored areas and natural regeneration patterns emerging.	Implement Coordinate with Landowners, Ngāti Hine, DOC, FNDC , Kawakawa/Moerewa communities. Undertake weed and pest management as per strategy. Continue staged plantings 1890m ² per year and 5yr maintenance. Consider planting more extensively where resources or engineering works allow. Adapt management based on performance of restored areas and natural regeneration patterns emerging. Monitoring of Mauri outcomes/ ecological health. Postgraduate study opportunity Ongoing cultural and ecological tourism opportunity development where appropriate.	 NRC Taumārere Flood works have high likelihood of impacting on replanting timing requiring adjustments across years. Planting costs where larger areas are proposed impact on funding or the ability of community nurseries to provide. Fencing costs are prohibitive and preclude fencing. Costs associated with planting are high/ prohibitive. However the portion of existing native vegetation may be greater. Potential for natural regeneration may be greater reducing overall costs.
Landscape Environment and ecology	Improve	Waiomio Valley approx Hospital to Miria Marae	Identified as River FNDC District Plan FNDC plus private landowners. Hopital to Miria Marae. Section A private land Hospital/SH1 to FNDC Paper Road 1250m Section B FNDC Paper Road (TBC) 1650m ² (FNDC land TBC) Section C to Miria Marae - Private land 1050m ² approx 4000 m length x 20m wide 80000m ² of which consevatively 90% requires planting (72000m ²). All measurements estimates only. Planting 'best practice' 10m each side of stream edge (NRC publication - Clean Streams, A Guide to Riparian Management in Northland - reprinted June 2018). Weed removal, Planting, Natural Regeneration where possible, Adapt Management and Maintenance to support natural regeneration. Fencing where not existing - permanent timber post 3 wire electric fence. Provide temporary fencing to secure extents/ ends per year. Investigate ecological tourism opportunities such as guided kayak tours (where water depth allows).	11	Investigate Coordinate with Landowners, Ngāti Hine, FNDC , Kawakawa/Moerewa communities. Undertake ecological and cultural assessments. Design Prepare masterplan to guide planting staging and maintenance strategy. Implement Ensure NRC Taumārere Flood works do not conflict before commencing physical works (planting, fencing). Undertake weed management as per strategy. Undertake weed management as per strategy. Undertake stock exclusion fencing where non existent or in need of repair to match planting yearly planting areas nominally 800lm/yr Commence staged plantings nominally 7200m²/ yr and 5yr maintenance period. Consider planting more extensively where resources or engineering works allow. Adapt management based on performance of restored areas and natural regeneration patterns emerging.	DOC, FNDC , Kawakawa/Moerewa communities. Undertake weed management as per strategy. Undertake stock exclusion fencing where non existent or in need of repair to match planting yearly planting areas nominally 800lm/yr Continue staged plantings nominally 7200m ² per year and 5yr maintenance Consider planting more extensively where resources or engineering works allow. Adapt management based on performance of restored areas and natural regeneration patterns emerging.	Implement Coordinate with Landowners, Ngāti Hine, DOC, FNDC, Kawakawa/Moerewa communities. Undertake weed and pest management as per strategy. Undertake stock exclusion fencing where non existent or in need of repair to match planting yearly planting areas nominally 800m/yr Continue staged plantings nominally 7200m ² per year and 5yr maintenance Consider planting more extensively where resources or engineering works allow. Adapt management based on performance of restored areas and natural regeneration patterns emerging. Monitoring of Mauri outcomes/ ecological health. Postgraduate study opportunity Ongoing cultural and ecological tourism opportunity development where appropriate.	NRC Taumārere Flood works have high likelihood of impacting on replanting timing requiring adjustments across years. Planting costs where larger areas are proposed impact on funding or the ability of community nurseries to provide. Fencing costs preclude fencing







refere	nce	Vision statement	Key design move	
Der	Name	Experiencing the Journey, Identify with landscape, coming to life		
SCAPE.				
	Domain Hikoi/ Street Walk -wayfinding.	Identify with Landscape	Markers in landscape and linked up trails	
	Bank Planting SH1/SH11 Intersection.	Identify with Landscape	Vitality and wellbeing of people and ecosystems	
	Johnson Park – exotic tree removal and native replanting.	Identify with Landscape	Vitality and wellbeing of people and ecosystems	
	Te Mirumiru to Station Road Fire Station rear yard walkway.	Identify with Landscape. Te Papa Pãororo - the echoing wetlands	Markers in landscape and linked up trails	

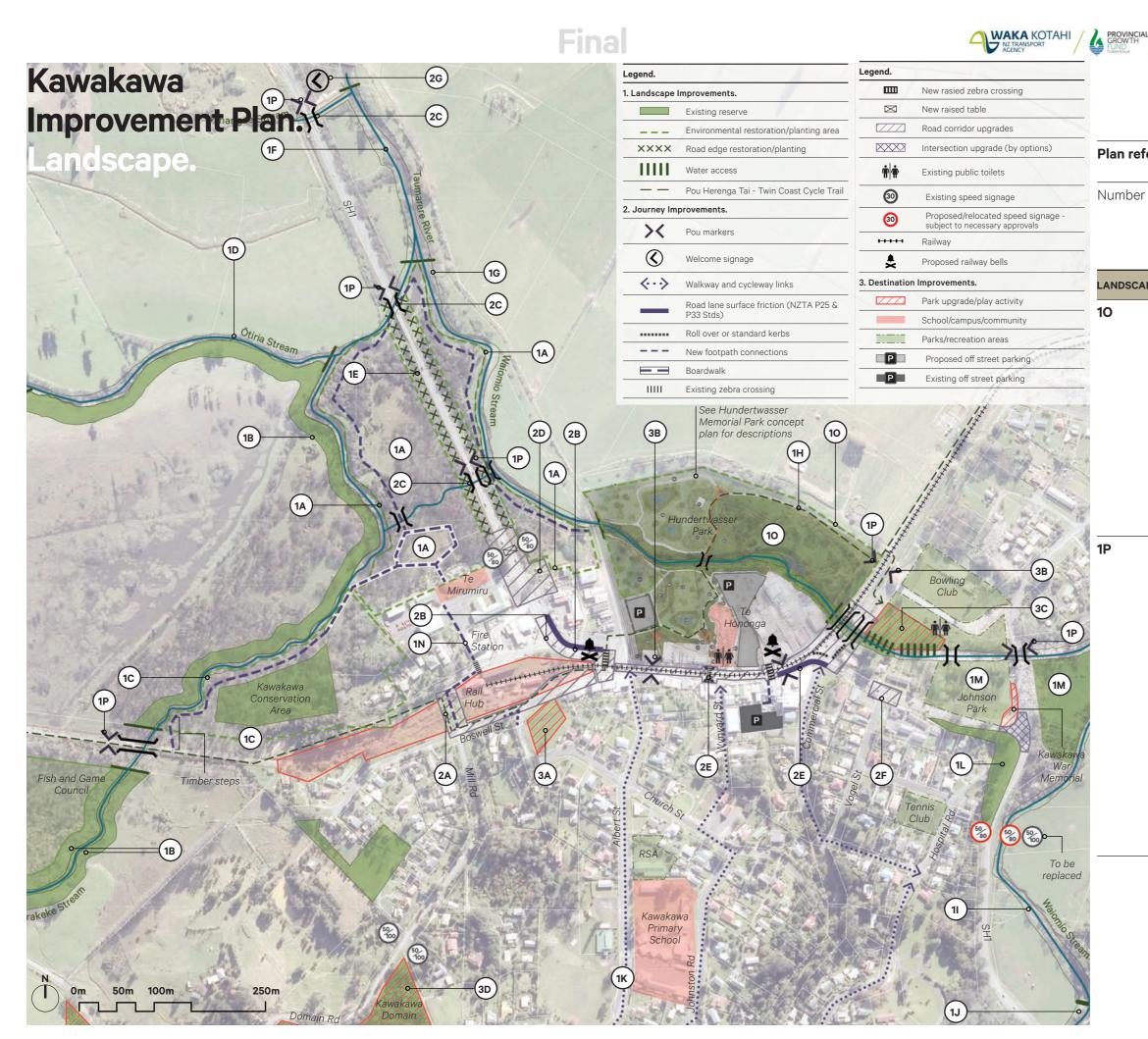


Improvement Plan.

Landscape.

Project type	Intended outcome	Project location	Description	Project inter-dependency	Delivery Timeframe			Key risks
Journey, Destination, Landscape	Create Grow Change Improve			Improvement project reference	Short (1-3 years)	Mid (3-5 years)	Long (5-10 years)	
Landscape Environment and ecology, Markers artwork and wayfinding, Ease of pedestrian movement, Cycling and trails.	Improve	Street walk south side of Kawakawa - various streets including Albert St, Domain Rd, Settlement Road, Greenacres Dr, Johnson St, Wynyard St, Commercial St, Hospital Road, Bowen St, Commercial St.	Approx 4.5km walk on roads south of Mainstreet. Wayfinding signage and key intersections (allow 20 wayfinding bollards) Interpretative signage x 4, furniture 4 x seats, Signage indicating route is shared with pedestrians (Allow 10, 1 per road). Allowance for weed maintenance and planting (100m ²) to terms associated with wayfinding signage.	3C	Investigate/Design Prepare concept plan for walkway linkages, wayfinding marker locations, areas where specific off road refuges are required (if any), weed management and minor planting (allow 100m ² ground covers and 20 no 150l specimen trees). Design for wayfinding, online and physical brochures for distribution. Implement Install 50% of wayfinding suite and all planting described above.	Implement Install remaining wayfinding suite. Weed maintenance.		Potential safety risks from walking on road - however roads are low volume and semi- formalise existing community walking routes
Landscape: Environment and ecology" Journey Roading safety and speed management	Improve	SH1/SH11 intersection	Weed clearance and bank planting. High level estimate only nom 2125m ² . weed clearance, replanting, maintenance. Coordinate with NZTA upgrades of SH1/SH11 intersection if/where intersection project moves forward.	1m	Partner Form stakeholder partnerships - NZTA, Ngāti Hine, Kawakawa residents. Investigate Cultural narratives and ecological background potentially guiding planting design and informing brief for NZTA designers should intersection upgrade go ahead	Pending NZTA timeframe if any	Pending NZTA timeframe if any	NZTA funding for intersection upgrade - required to supply engineering expertise addressing bank stability issues and funding for soil remediation and planting.
Landscape: Environment and ecology, access to water Destination Play, sports and events, visitor facilities	Improve	Johnson Park SH1/SH11 intersection	Removal of large exotic trees in primarily War Memorial Park and replanting with appropriate native specimen trees. Allow to remove up to twenty no. approx 25m high poplar or similar species	11	Investigate/Design Prepare landscape concept plan indicating trees to be removed and proposed replanting plan. Undertake arboricultural assessment Implement Remove trees 10 no. (felling/chipping) to Johnson Park area abutting Kawakawa War Memorial Car Park. Replant.	Implement s Remove 5 trees (felling/chipping) to Johnson Park area Bowling Club side Waiomio Stream Replant.	Implement Remove 5 trees (felling/chipping) to Johnson Park east of SH11. Replant.	Health and safety related to tree removal. Community reaction to change Loss of summertime shade
Landscape. Ease of pedestrian movement, Cycling and trails	Create - Improve	Fire Station, Station Road. Ngāti Hine (Northcorp Land). Rear yard.	Build on rail yard cycleway crossing. Establish connection through rear of fire station to Ngāti Hine building rear car park. Designate walkway through car park and connect to Te Mirumiru. Requirements: Pedestrian crossing Station Road from existing footpath to rear of Fire Station, path connection 56m to Ngāti Hine Hineamaru car park (earthworks/formation, base course, concrete path 500mm high retaining wall, shallow doc type timber drain to path edge connexting to approx 5mx5m planted soakage in grassed area by Hineamaru carpark), painted surface NH car park 50mx2.5m through to Te Mirumiru connection. include 4m x 2.5m concrete path through existing Te Mirumiru garden bed to contect to existing path.	2A, 1A	Partner/Investigate Stakeholder discussions FNDC, Ngāti Hine, Fire and Emergency NZ (Kawakawa). FNDC traffic assessment and crossing from existing footpath to Firestation rear yard. Health and Safety assessment addressing impacts on fire operations including any mitigations. Design Preliminary design - stakeholder review and signoff Landowner approvals Detailed design	Implement Construction of pedestrian crossing Station Road from existing footpath to rear of Fire Station, path connection 40m to Ngāti Hine Hineamaru car park (earthworks/formation, base course, concrete path), painted surface NH car park 50mx2.5m through to Te Mirumiru connection.		Health and safety issues relating to fire station operations make proposal unfeasible Traffic assessment precludes road crossing location











nce	Vision statement	Key design move	
Name	Experiencing the Journey, Identify with landscape, coming to life		
Cycle Link Hundertwasser Park	Identify with Landscape. Te Papa Pãororo - the echoing wetlands	Healthy awa, a celebration of water and flow	
	Name Cycle Link Hundertwasser	Name Experiencing the Journey, Identify with landscape, coming to life Cycle Link Identify with Landscape. Te Papa Park	

Pou Markers

Identify with . Landscape. Te Papa Pāororo - the echoing wetlands

Markers in landscape and linked up trails



Improvement Plan.

Landscape.

Project type	Intended outcome	Project location	Description	Project inter-dependency	Delivery Timeframe	
Journey, Destination, Landscape	Create Grow Change Improve			Improvement project reference	Short (1-3 years)	Mid (3-5 years)
Landscape. Environment and ecology, Ease of pedestrian movement, cycling and trails	Momentum	Rural production land parcels bounded by (least) SH1, (West) Rail corridor, (South) existing commercial area (North) and/including Bridge Street paper road. Refer Hundertwasser Park Concept masterplan	Cycle Link Connection to Pou Herenga Tai / Twin Coast Cycleway. Compacted aggregate cycle path to match Kawakawa - Opua cycleway paths -240mx3m timber boardwalk 575m ² 125m ² bridge (seamless with Boardwalk Concrete Path - 175mx3m. this route connects to cycle parking and then to Old Whangae Road. Deck landing area not included. All other paths shown on HWMP Concept Masterplan not included. Soft works and furniture bike stands not included.	1Н, 2В,	Partner/ Investigate/Design Design development of cycleway connection as component of the masterplan. Detailed design and building consent (resource consents where necessary), structural design boardwalk, and bridge. Implement Establish permanent aggregate path connection from cycleway/rail corridor to boardwalk. Consider extension to Old Whangae Road (this section not included in estimates).	Implement Timber boardwalk/bridge physical v Concrete path connection to Te Ho and Old Whangae Road
Landscape: Markers, artwork and wayfinding Journey: Thresholds and gateways	Create	Three Bridges SH1, SH11 bridge at Johnson Park, Cycleway Bridge Waiharakeke Stream, Cycleway Entrance to Hundertwasser Park	Pou acknowledging Te Papa Pāororo - the echoing wetlands as a traditional foodbasket of the Kawakawa area, its connection to Taumārere and therefore to the wider landscape of Northland. Pou at road and cycleway entrances in conjunction with the waterways reiterate the ahi ka-roa (long living presence) of Ngāti Hine in Kawakawa and could reference the origins of the town and the association with Kawakawa rock after which the town is named. Pou on the State Highway contribute to speed management through providing edge definition. Pou should be sensitively located with consideration to bridges and other structures and should be of sufficient scale to provide the intended presence and identity of place. It is envisaged that State Highway pou will be placed behind existing armco W barriers.	2G, 3B	Partner/Investigate Ngāti Hine lead process partnering with NZTA and FNDC with input from the Kawakawa community. Kaumātua kōrero to artists, designers and coordinators and appropriate mātauranga Māori process. Consider how Pou narratives connect with other Ngāti Hine and Kawakawa community artistic interventions in the public realm and how if appropriate they connect to overall narratives such as Kaitiakitanga and ahi ka- roa (for example). Design Undertake artistic design of 6no. signifcant approx 5m pou for SH1 Threes Bridges area and 2 no. signifcant approx 5m pou for SH11 bridge area. Undertake artistic design of 4 no. significant 3m pou for cycleway entrances. All height measurements are above ground. Consider materiality including modern material and construction technics if considered appropriate. Construct Artist or (artist group plus assistants) construction of pou and instalations. Allowance for appropriate blessing/ opening ceremony.	

*Items excluded from costings



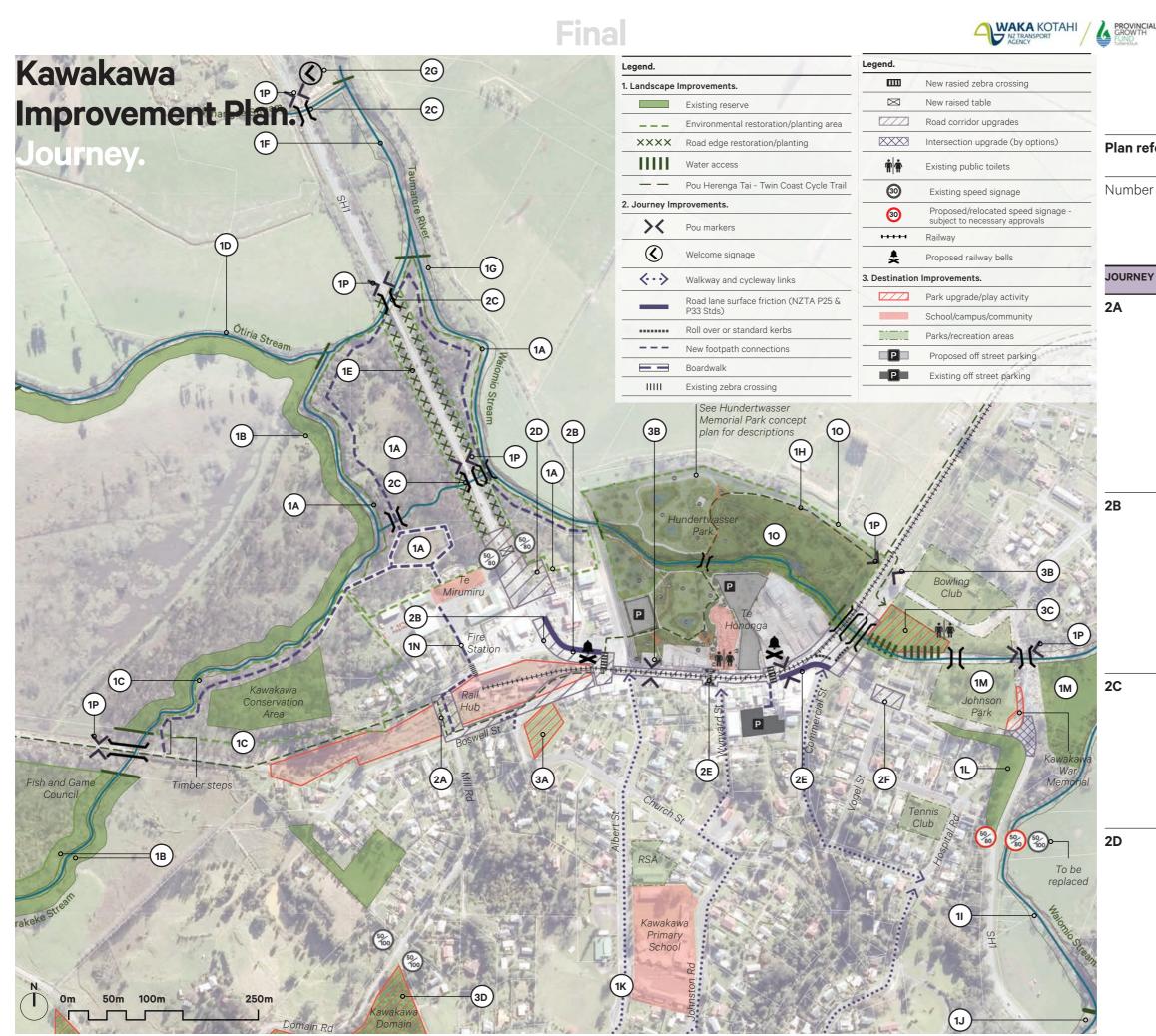
Twin Coast Discovery

Isthmus.

	Key risks
Long (5-10 years)	
l works. Iononga	Bridge and boardwalk section cost prohibitive (geotech and flood assessment impact) and therefore delayed

Availity of artists with sufficient expertise to execute - e.g. carvers busy

Timeframe may extend to mid period due to complexity of work.





refere	nce	Vision statement	Key design move	
Der	Name	Experiencing the Journey, Identify with landscape, coming to life		
IEY				
	Cycleway Rail Crossing, Boswell St and Gillies St to SH1 walkway establishment and upgrade.	Slow the Journey - weave the threads	Direct the strands and manage flow	
	Old Whangae Road SH1 intersection adjustment, Pedestrian and cycle crossing, south bound surface treatment.	Slow the Journey - weave the threads	Direct the strands and manage flow	
	Three Bridges speed management – Hundertwasser themed painting or similar treatment.	Slow the Journey - weave the threads	Unlock natural gateways	
	Speed management – provide edge definition – planting and/ or buildings, signs – raised threshold.	Slow the Journey - weave the threads	Direct the strands and manage flow	





Improvement Plan.

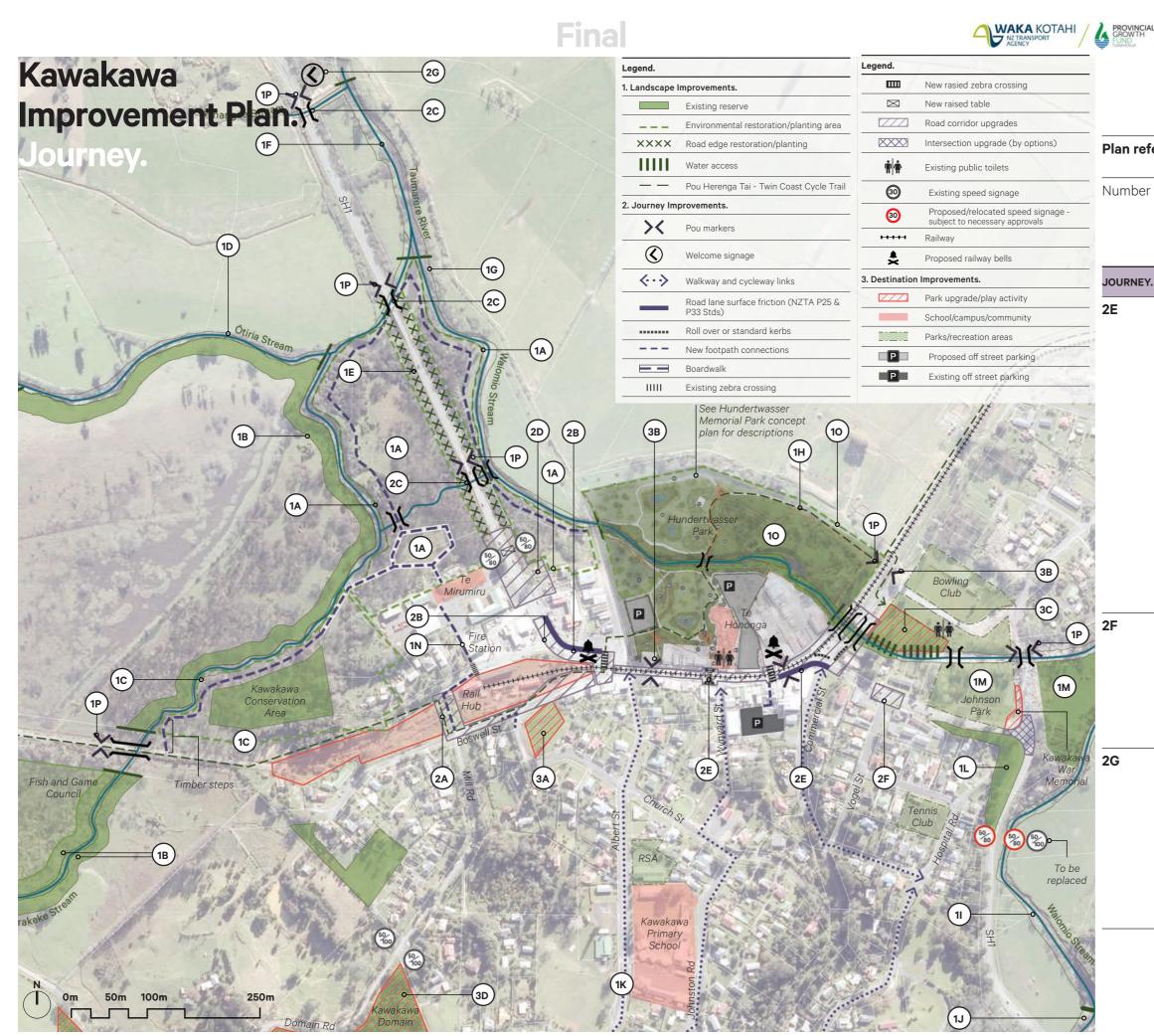
Journey.

Project type	Intended outcome	Project location	Description	Project inter-dependency	Delivery Timeframe	
Journey, Destination, Landscape	Create Grow Change Improve			Improvement project reference	Short (1-3 years)	Mid (3-5 years)
	Create	Deer yard Dail	New Path Boswell St to Rail line 15-20mx2.5m concrete/ 6kgm3	1N, 1E, 2B,	Partnar/ Investigate	Construct
Journey pedestrian crossing & footpath upgrade	Create	Rear yard Rail Hub between Station Road and Boswell St/Gillies St	black oxide Yard Rail Line crossing. Concrete /6kgm3 black oxide swing barriers to path - custom design - local artist brief Timber ramp connection to station road -non slip surface, timber architectural handrail. Artwork/ sculpture Ngāt Hine artist brief Boswell Street - widen current footpath to include cyclists, extend to meet railway crossing - 200m x3m wide concrete 6kgm3 black oxide. Redesign street layout to accommodate angle parking and school bus parking (St Johns side). Amenity planning and build out bed preparation 100m ² , 6 x 150 l street trees, street lighting.		Partner/ Investigate FNDC and stakeholder meetings Design Design and approvals, consenting (building/ resource) where necessary. Artist briefs. At pre-implementation phase, further consider the various safer system intersection treatments that could apply to the intersection of Station Road east and State Highway 1 to support the township plan. It is a wide T-intersection on the outside of a bend beside a busy Caltex Service station with accesses close to the intersection, with potential for vehicle conflicts	Construct 15-20mx2.5m concrete/ 6kgm3 black of Yard Rail Line crossing. Concrete /6kgm black oxide swing barriers to path and timber ramp connection to station road -non slip sui timber architectural handrail. Boswell S - widen current footpath to include cyce extend to meet railway crossing - 200m x3m wide concrete 6kgm3 black oxide. Construct street layout to accommodal angle parking and school bus parking (Johns side). Amenity planning and bui bed preparation 100m ² , 6 x 150 l street street lighting.
Landscape. Cycling and trails, Ease of pedestrian movement Journey. Roading safety and speed management	Improve		New Pedestrian/cycle crossing. a) realign Old Whangae Road closer to Hunter Star Tavern. b) establish new raised zebra crossing from green island near rail switch to west side existing car charging buildouts and friction treatment to approaching south bound lane (approx 100m) to NZTA P25 & P33 Stds c) rationalisation parking outside four square (allowing for deliveries etc) d) pedestrian and cycle rail crossing - to Four Square carpark. Remove 5 existing angle parks and provide 20m x 2.5 wide raised concrete (black oxide, broom finish) footpath. Road marking to reinstate 2 parallel parks, Rail crossing warning sign (rail style) and warning bell.	1E, 3B	Partner / Investigate NZTA, FNDC, Rail Trust, Cycleway Trust and stakeholder engagement. Traffic assessments Design/Consent Design and approvals. Consent where necessary	Implement Tender Construction Review useage
Journey - Roading safety and speed management, Thresholds and gateways	Improve	Three Bridges (hump bridges on SH1 immediately north of Kawakawa)	Cleaning and painting of each of the three bridges to make them obvious to drivers and cue speed reduction. For a longer lasting solution investigating a durable vinyl wrap such as is used on boats could be investigated. Design to consider NZTA speed threshold design standards, to support speed management thresholds. Further development required in the pre-implementation phase after the Speed Management Review Project has been completed. Consider alternative speed management designs to inform drivers of the safe and appropriate speeds at the pre-implementation phase.	1E, 1P, 2G	Partner Investigate NZTA and KHCPT and stakeholder meetings Traffic assessments, heritage assessments Design Design and approvals, consenting (building/ resource) where necessary. Tender Construction TRaffic management, bridge substrate cleaning, application of paint or vinyl wrap alternative.	Maintenance Light clean to beidge paintwork
Journey. Roading safety and speed management, Thresholds and gateways	Improve	Opposite Ngāti Hine Health Trust	 Interventions in two parts to reduce the perceived and physical ability to speed comprising of; A) Specimen trees to edge to add vertical scale (edge friction and reduce perceived ability to speed. Raised threshold to both lanes at signed speed change with specific geometry to reduce heavy vehicle noise. B) change built form density rules on commercially zoned land abutting SH to allow higher buildings to be built closer to road reducing the perceived ability to speed. 	1 A, 1E,1P, 2C	Partner and Investigate NZTA, NZTA, FNDC and stakeholder meetings Traffic assessments Design Design and approvals, consenting (building/ resource) where necessary. Implement Construction of raised threshold, specimen tree planting to Ngāti Hine carpark berm (4no. 150I) and another 4 no. 150I to southbound road edge adjacent to existing tree. (note plan change initiatives not priced) Allowance to rationalise driveway access to existing southbound businesses Provisional allowance for Armco type barrier to enable tree planting adjacent State Highway (100m)	



Twin Coast Discovery

		Key risks
	Long (5-10 years)	
ck oxide kgm3 mp surface, Il Street cyclists, DOm de. date g (St build out eet trees,		Safety - conflict with occasional relocation of rolling stock. correct training and use of barriers- risk medium - injury severe
		Insufficient sight lines for establishment of crossing in this location. Considered by Traffic engineer to be worth further investigation
	Maintenance Light clean to beidge paintwork	Safety during construction - Traffic management plan to mitigate
		Specimen Tree in proximity to State Highway







refere	ence	Vision statement	Key design move	
ber	Name	Experiencing the Journey, Identify with landscape, coming to life		
IEY.				
	Existing Pedestrian Crossing dis- establishment, new crossing, bus parking area upgrade.	Slow the Journey - weave the threads	Direct the strands and manage flow	
	Vogel St/SH1 turning to/ from hospital - road marking/ surface treatment.	Slow the Journey - weave the threads	Direct the strands and manage flow	
	North and South gateway signage – before Three Bridges and Waiomio (near Oyster Shop).	Direct the strands and manage flow	Unlock natural gateways	



Improvement Plan.

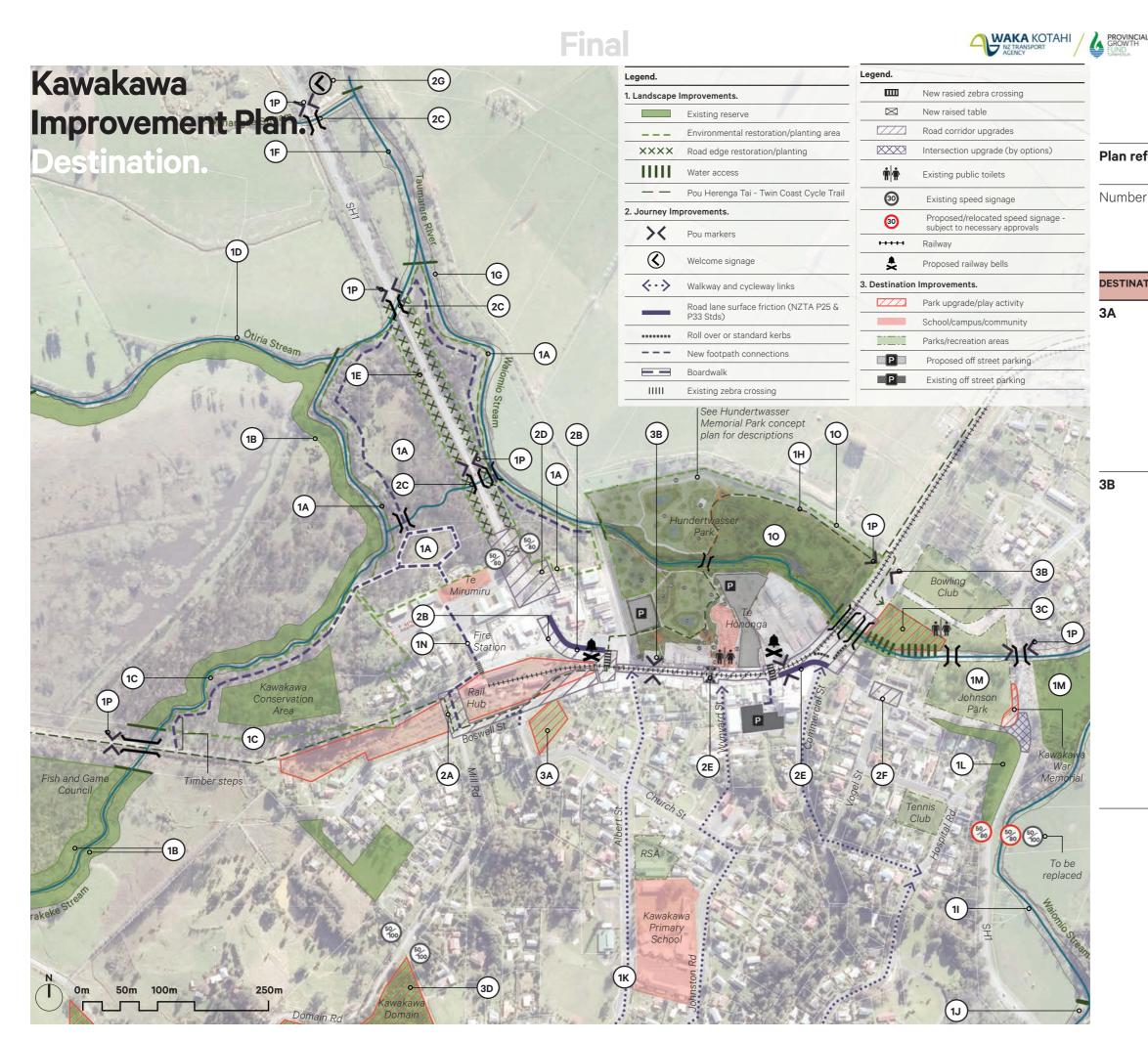
Journey.

Project type	Intended outcome	Project location	Description	Project inter-dependency	Delivery Timeframe	
Journey, Destination, Landscape	Create Grow Change Improve			Improvement project reference	Short (1-3 years)	Mid (3-5 years)
Journey - Roading safety and speed management Landscape Ease of pedestrian movement	Change	corridor from approx Albert St intersection to Queen St intersection. Gillies Ave extension unmarked area to Johnson Park Reduced speed affected by new raised crossings	Remove zebra stripes at existing mid block crossing, retain existing Hundertwasser buildouts, add Hundertwasser seat at end of each buildout to prevent casual access to road corridor (this is an alternative to signalised crossing or manual Kea style crossings). Install new raised zebra crossing where shown opposite Baptist Church (connecting to existing laneway) and to Elaines Cafe on the opposite side. Provide new railway style crossing sign with warning bells near to new zebra raised crossing. Refresh rail medium area with new coloured friction surface to NZTA P25 Standard and P33 Standard (allow for existing length of coloured c. medium section (nom 250m). Establish footpath with roll over kerb outside Carters (to allow access) define road edge and to provide pedestrian access to Johnson Park. *Resurface road with paving treatment next to Carters. Provide vehicle entrance to enter Gillies Ave extension area for bus parking and provide line marking to indicate pedestrian priority. Connect to new footpath from Johnson Park Pedestrian Bridge (forms east side of vehicle entry) road marking / bus parking delineation. Upgrade to existing picnic and amenity area including new bespoke concrete 'Hundertwasser' retaining system and artwork, new Hunderwasser style bespoke seats to match those currently on mainstreet, vibrant artwork (painting or sculpture), planting renewal.	2A, 2B	Investigate/Partner NZTA and KHCPT and stakeholder meetings Traffic assessments Design design and approvals, consenting (building/ resource) where necessary. Consider vulnerable road users on rail bridge. Further development required at pre-implementation phase with input from NTA and confirm against the safety case. *Consult with a Rail Specialist to identify safe and appropriate methods to manage the rail corridor within the road corridor and should be developed at pre-implementation phase. Tender Implement Construction of all elements as described.	
Journey Roading safety and speed management	Improve	Vogel Street intersection with SH1.	Surface treatment (line marking or other) to prioritise turning traffic to and from Hospital at the Vogel St intersection, particularly through tourist season.	2E	Partnerships / Investigate Undertake feasibility study, include Ngāti Hine and Kawakawa community in design process, liaise with NZTA for guidance and network approvals. Design Commission design and artwork for signage, utilise local input where possible.	
Journey Thresholds and gateways, directions and sign posting Landscape Markers, artwork and wayfinding	Create	Entrance/ welcome signage on State Highway 1. North -north side of North Bridge South - at current i 2km sign south of Oyster Shop	Substantial welcome to type signage a) north of three bridges and at Waiomio in the vicinity of Bay Of Islands Oyster shop. North - north of North Bridge behind existing armco barrier. Design with consideration to 3B - co locate/integrate to reduce visual clutter but should should not diminish the integrity of 3B Pou. Design with community nominated artist input and consideration to southern welcome signage (common themes) South - near to Oyster Shop (SH1 closer to Kawakawa deemed to be unsafe by workshop participants). Design with consideration to north signage and 3B. Locate to avoid creating visual clutter therefore location at the existing i 2km sign on the straight before the Oyster Shop is suggested. Frangible signage required (crumples easily in the event of vehicle impact) or armco type vehicle barrier required.	2C, 3B	Partnerships / Investigate Undertake feasibility study into signage locations and necessary network approvals. Design Design signage in conjunction with artist inputs. Implement Physical works to install signage"	Implement Physical works to install signage

*Items excluded from costings



	Key risks
Long (5-10 years)	
	Tourists continue to step out into road corridor to photograph Hundertwasser toilets
	Informal road crossing increase in the vicinity of Hundertwasser toilets - however observation is that there are a high occurrence of informal road crossings currently occuring.
	May exacerbate traffic flow issues in peak season - however this risk is noted without benefit of a traffic assessment
	Safety risks as noted due to vehicle impact.
	Potential for visual clutter for signage if relationships with other signage, power pole, lights, artworks or structures is not carefully considered.









nce	Vision statement	Key design move	
Name	Experiencing the Journey, Identify with landscape, coming to life		
Bob Thomas Park and play space upgrade.	Coming to Life - Te Hononga, join and connect	Inclusive spaces for visitors and community	
	Name Bob Thomas Park and play space	NameExperiencing the Journey, Identify with landscape, coming to lifeBob Thomas Park and play spaceComing to Life - Te Hononga, join and connect	

Mainstreet Pou and bridge artwork expressing Ngāti Hine through art.

Coming to Life - Te Hononga, Vibrancy, variety, join and connect

events and activation



Improvement Plan.

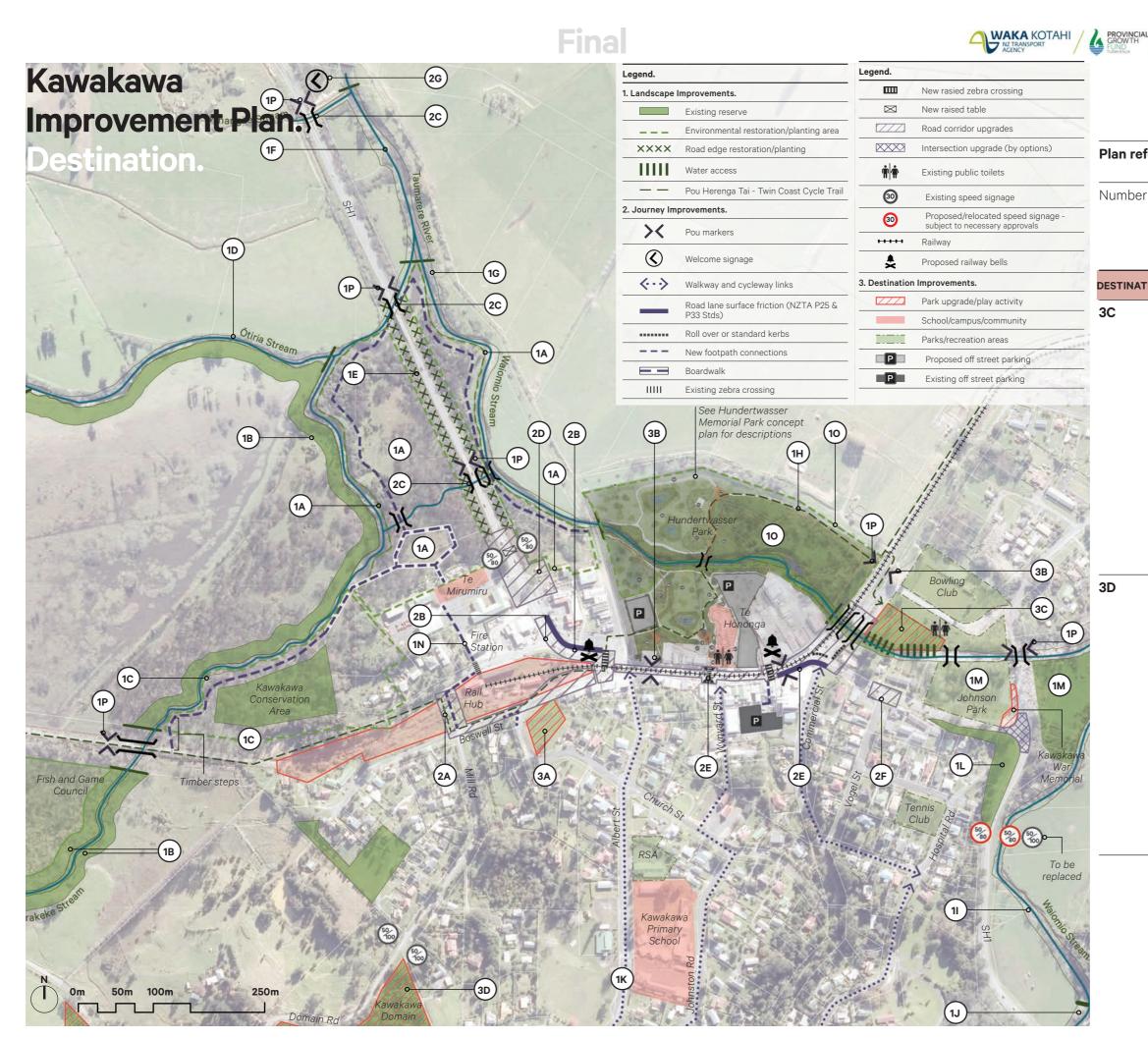
Destination.

Project type	Intended outcome	Project location	Description	Project inter-dependency	Delivery Timeframe	
Journey, Destination, Landscape	Create Grow Change Improve			Improvement project reference	Short (1-3 years)	Mid (3-5 years)
Destination - Play, sports and events, Experience, identity, community and business	Improve	Bob Thomas Park cnr Gillies and Church Streets	Largely grass bank with low key/worn play equipment. Opportunity to incorporate into rail experience through potential rail themed park. Upgrade playground to destination playground that becomes an attractor for visitors (both passing through or short stays), local and regional playground users and with significant reputation beyond Kawakawa. Develop walking links to Gillies Ave, Rail Hub and cycle trail. Improve the legibility of the park by providing a feature entranceway, as well as secondary entrance to Church St. Provide drinking water and electric bbq and semi bespoke picnic furniture, provide sensitively located toilet (co located with cycle trail therefore near Gillies Ave entrance) so that users do not impact on Rail hub facilities. Provide shade structure, native specimen tree planting, native ground cover planting. Include local artwork within park upgrade - consider art at entrances and within park.		Partnerships / Investigate Ngāti Hine, Rail Hub and local community input - enquiry by design process involving local schools to establish theme and style for semi bespoke play park upgrade. Design Prepare concept masterplan to resolve spatial layout for playground and play elements, path connections, park furniture, shade structures, entrance way, toilet and planting. Undertake semi bespoke playground destailed design for all elements with community input	Implement Construction of all elements of Bob TH Park and playspace upgrade including playground and play elements, path connections, park furniture, shade stru artworks, entrance way, toilet and play
Destination Experience, identity, community and business Landscape Markers, artwork and wayfinding	Create	Waiharakeke Stream, Cycleway Entrance to Hundertwasser	Increase Ngāti Hine representation on the mainstreet. Interventions to recognise Ngāti Hine ahi kā-roa and living history and form a heritage trail. In addition to art/design may take the form of food, walking tours, whanau based events, storytelling and similar initiatives. Within mainstreet allow for streetscape surface remediation and upgrade works in conjunction with four pou proposed of approximately 80m ² per pou (with potential to aggregate) expressing Ngāti Hlne identity and to be integrated into existing streetscape. Include interpretative signage or other interpretation techniques such as QR and digital. Painted artwork to bridge balustrades for two bridges connecting to Johnson Park (pedestrian and rail) and one bridge within Johnson Park. Paint treatment also Waiharakeke Stream cycle bridge. Allowance also for painted artwork to SH 11 Bridge balustrades.	1 M, 1P, 2E, 3C	Partnerships / Investigate Ngāti Hine and local community input - Kaumātua kõrero to artists, designers and coordinators. Consider how all Pou and streetscape surface design works may link together as part of an overall narrative and heritage trail (where pou are accessible) and what other visitor industry initiatives could be aligned. Design Integrated design for Pou joined up narrative and street grade surface upgrades and interpretation. Implement Commission four Pou for mainstreet area include 320m ² of surface treatment upgrade in association with pou along with interpretative signage and the like. Allow for appropriate Ngāti Hine input during implemetation and blessings/opening. Painted artwork to bridge balustrades for two bridges connecting to Johnson Park (pedestrian and rail) and one bridge within Johnson Park. Paint treatment also Waiharakeke Stream cycle bridge. Allowance also for painted artwork to SH 11 Bridge balustrades.	



Twin Coast Discovery

		Key risks
	Long (5-10 years)	
	u	
Thomas ng tructures, lanting.		Location of toilet requires sensitive design as park is in a prominent corner - risks being an eyesore i not designed and fitted to the park well. Potential to become an after hours hangout zone (public drinking)
		Safety on network - pou behind existing barriers on SH where outside of mainstreet. More extensive mainstreet footpath surface upgrade than currently allowed for









refere	nce	Vision statement	Key design move	
ber	Name	Experiencing the Journey, Identify with landscape, coming to life		
NATION.				
	Johnson Park youth focus upgrades – establish skatepark and youth 'play' space.	Coming to Life - Te Hononga, join and connect	Inclusive spaces for visitors and community Vibrancy, variety, events, and activation	

Kawakawa
Domain
destination
upgrades –
walking, cycle
trail, sports,
events.

Coming to Life - Te Hononga

Inclusive spaces for visitors and community



Improvement Plan.

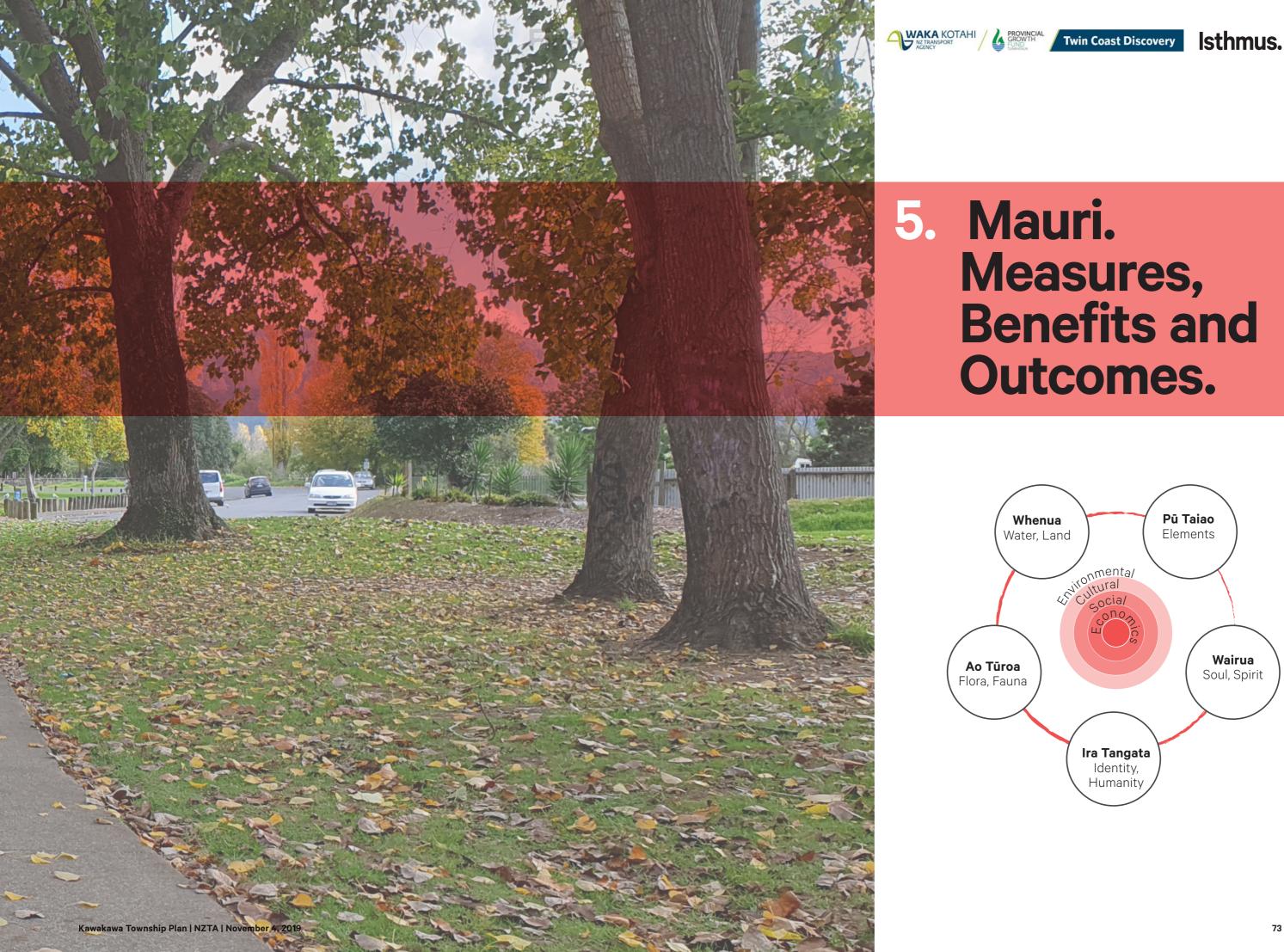
Destination.

Project type	Intended outcome	Project location	Description	Project inter-dependency	Delivery Timeframe			Key risks
Journey, Destination, Landscape	Create Grow Change Improve			Improvement project reference	Short (1-3 years)	Mid (3-5 years)	Long (5-10 years)	
Destination Play, sports and events, Gathering places Landscape Access to water	Improve	Johnson Park, Waiomio Road and Railway Road	Redevelop Johnson Park to include facilities for youth including street style skate park, and basketball court. Redevelop playground to accommodate wider agree range - preschool through to youth and express unique Kawakawa identity in the design. Provide awa (stream) access structure at Johnson Park for kayaks and waka. Provide art work and sculpture showcasing Ngāti Hlne and other narratives.	1M, 2E	Partnerships/ Investigate Stakeholder engagement FNDC, Ngāti Hine, Youth, KHCPT. Design Johnson park master plan preparation - scope and extent of skatepark, basketball facility including super graphics for both. Include awa access and culturally appropriate furniture (avoiding tables as seats) and planting. Design child and youth playgrounds as separate but thematically integrated facilities - consider an expanded vision of play including nature place and facilities for adults. Explore the opportunity to be informed by Ngāti Hlne kaumātua kõrero for design ideas as well as Hundertwasser flavour. Include user input into design process for skatepark and basketball court to ensure designs meet user needs and expectations and are suitable for local abilities. Design water access structure allow 10m wide timber deck plus 3m wide steps, 4 m elevation change and top of bank path connection.	specialised ensure local workers are included in in the contractors team for upskilling and work experience benefits.	Implement Child to youth playground construction, semi bespoke playground include local artwork component and nature/landscape play elements to integrate play facilities to landscape recognising the unique Kawakawa point of difference. Construct water access structure allow 10m wide timber deck plus 3m wide steps, 4 m elevation change and top of bank path connection.	Flood plain issues - risk of flooding Suitability for civil physical works - stability of ground adjacent stream (assumed to be similar to Te Hononga)
Destination Play, sports and events, gathering places, visitor facilities	Improvement carry momentum	Kawakawa Domain	Activate the existing Domain including walking, cycle trails, earth mound pump track and fitness trail, as well as upgrade to host sporting and cultural events such as Ngāti Hine festival including the provision of water, power and compost toilets. Create clear legible entrance ways with artwork, interpretative sigage/artwork and planting as well as wider restoration planting to the Domain site.	1K	Coordinate with Ngāti Hine, FNDC, Kawakawa community. Yr 1.Prepare concept masterplan brief /award/approve. Yr2-3 500m path connections each year vegetation clearance - CPTED Restoration planting (Nom 300-500m ²) Vegetation maintenance	Entranceway design and physical works. Secondary entrances Albert St and Mill St. Finalise cut path if any remaining construct pump track (earth mounds) Restoration planting (Nom 300-500m ²), Compost Toilets watering point/drinking tap Albert St entrance electrical connection (events)	Fitness trail, remaining planting, interpretative signage Restoration planting (Nom 300- 500m ²) vegetation maintenance art/sculpture commissioning and construction	CPTED Safety (injury) Emergency vehicle access



		Key risks
	Long (5-10 years)	
court der nts. is included ing and	Implement Child to youth playground construction, semi bespoke playground include local artwork component and nature/landscape play elements to integrate play facilities to landscape recognising the unique Kawakawa point of difference. Construct water access structure allow 10m wide timber deck plus 3m wide steps, 4 m elevation change and top of bank path connection.	Flood plain issues - risk of flooding Suitability for civil physical works - stability of ground adjacent stream (assumed to be similar to Te Hononga)









Mauri. Measures and Benefits.

Process For Refinement of Options, and Assessment of Benefits.

This chapter of the Township Plans provides a matrix of the Mauri measures and benefits which each of the Township Plan initiatives or projects are assessed against. The measures are set out as two types of criteria. Those that reference to the Twin Coast Discovery Route (TCDR) Programme outcomes and objectives and include an IAF low cost, low risk assessment for National Land Transport Fund and Provincial Growth Fund (PGF) eligibility; and those that relate to community and place-based values created through the Kaupapa and Mauri frameworks developed for this project during the Urban landscape Design Framework (ULDF) phase of the Township Plans project. Further explanation is provided for the interpretation of each measure in the key.

Each of the project specific benefits and measures were filtered, themed and grouped in the Enquiry by Design process to help refine the Project Improvement options and define the priorities for each township. Prioritisation principles were developed using the outcomes and benefit measures, and to rank the toolkit of improvements under the themes of Journey, landscape and Destination. This provided a sense of what weighting was given to particular outcomes in each township.

Final assessments were completed by the Township authors, but informed by the process and calibrated across the townships collectively. The projects are rated high, medium or low in response to these criteria with comments. This predominantly qualitative rating is appropriate on the basis of the level of information available.











Isthmus.





Kawakawa Township Plan | NZTA | November 4, 2019

Mauri.

The following are key measures used to assess the benefits of the township improvement projects.

Investment Objectives & PGF Criteria.

Indicative Investment Assessment Framework (IAF). Eligibility Measured against criteria for low cost low risk roading improvements Yes/No

Indicative Assessment against Provincial Growth Fund Criteria for eligibility

Programme Business Case - Measures and Outcomes.

Visitor Nights/ Spend;

Likelihood that interventions, attractions and services will lead to visitors, stopping, staying longer, and spending in the town

Job Creation (Number of Jobs);

Likelihood of directly or indirectly contributing to more local employment. (WEBS process likely to be used at TCDR programme level to see if number of jobs can be estimated).

Upskilling and training opportunities;

Likely an opportunity for upskilling i.e. pathways to employment

Safety;

Speed management and systems that support slow traffic movement through townships supporting place function, and increased safety for pedestrians and cyclists- such as off-road facilities (At TCDR programme level likely to assess KIWIRAP Number of kms of road reduced to medium or below collective/ personal risk rating)

Resilience:

Will the intervention reduce flood risk and inundation and promote resilient and natural systems that support sustainable infrastructure and reduced maintenance cost (At TCDR programme level likely to look at number of road closures that would be reduced from the implementation of the project)

New/ Improved walking and cycling infrastructure;

New or improved walking/ cycling infrastructure created by the project, including improved connections between towns and existing trails, or additional loops at a town or regional scale that build on national trails, or facilities that support walking and cycling- such as bike racks and signage

Catalyst/ Momentum/ Function

Catalyst = Project creates new opportunity not currently in the town that will catalyse new growth and positive change.

Momentum = Project grows and carries momentum on and existing project and completes further stages or grows and expands potential for wider reach.

Function = Project improves and changes safety, place and function to meet base needs in order for town to flourish

Kaupapa Matrix

(Refer to table opposite). Intended to be used as a way of weaving together outcomes and seeing a well crafted, holistic outcome at the end.

Mauri

Whenua- land and water Ao Turoa- Flora/fauna: Resilience,

Environmental awareness, kaitiakitanga, connection, character, beauty, environmental health

Ira Tangata- identity and humanity: Cultural identity, Sense of place, awareness, self determination, pride and spirit

Wairua- soul and spirit: Belonging, community empowerment, creativity, safety, partnerships, health, aroha, comfort, equity/ equality, social cohesion. fun

Pū Taiao -Attractions, visitor stay and spend, trail experience, information, ownership, job creation and employment

Kaupapa matrix.

WAKA KOTAH



experiences.

Description/relevance

The welcome/farewell kaupapa sets up the engagement between the local community (tangata whenua, mana whenua, hapū, whanau) and their visitors (manuhiri, tourist, traveller).

In tikanga Māori, the process of welcoming and farewelling is essential and formalised through the process of powhiri, which has elements that embed visitors in past, present and place.

In the context of this project, mana is to do with the essential qualities of the place, and/or the things that embody that place and make it unique and distinct from other places. These are the qualities that a visitor experience can be built around. The mana of the place is upheld by the community and uncovered by the visitor. Mana can then be maintained and upheld by the visitor as they take memories and experiences with them.

Manaakitanga, meaning hospitality, kindness, and generosity, represents the way in which aspects of a place and its community look after its visitors, making them feel comfortable and setting them up to have positive experiences. Manaakitanga should be seen as a reciprocal relationship between visitor and local, as visitors are expected to show kindness and generosity in return.

Closely connected to both mana and manaakitanga, taurimatanga is interpreted as the nature and quality of deeper experience, relationships and connections the visitor finds in a place. Taurima is a way of hosting that goes beyond manaakitanga: it suggests entertaining as well as caring for, and its role in the kaupapa matrix is to guide projects to entertain, engage and educate using the essential aspects, the mana, of the place as their foundation.



Mauri. Measures and Benefits.

		Indicative Inves & PGF Criteria.	tment Objectives	TCDR Overall Programm	e Outcomes				
Plan refere	ence	IAF 'low cost, low risk' investment eligibility	Assessment against PGF Criteria for eligibility	Visitor stop/ stay/ spend	Job creation/ employment	Upskilling and training opportunities	Safety	Resilience	New/ Improved walking and cycling infrastructure
Number	Name	Low, Medium, High	Low, Medium, High						
LANDSCAPE									
1A	Wetland Restoration	No		Medium - will strongly contribute to overall amenity improvement for Kawakawa as well as a Matauranga Maori visitor experience (if/where appropriate) sharing kaitiakitanga principles.	High - restoration/conservation, education and visitor industry, art and design.	Hlgh - environmental restoration, horticulture, landscaping, art and design pathways	NA	High - contributing project to Taumārere River Flood Management works and therefore a reduction in road closures due to flooding.	HIgh approx 1000m of additional walking and cycling proposed
1B	Wetland Restoration	No	High	Medium - project supports the objectives of 1a and will form part of the overall experience, - forms part of a continuous landscape	Medium - project forms part of continuous stream /wetland landscape sequence and therefore supports restoration/ conservation, education and visitor industry, art and design.	Hlgh - environmental restoration, horticulture, landscaping, art and design pathways	NA	High - contributing project to Taumārere River Flood Management works and therefore a reduction in road closures due to flooding.	Low - short sections of walking track/ boardwalk are provided but may not exceed more than 0.5km, therefore this measure is scored as low
1C	Wetland Restoration	No	High	Medium - project supports the objectives of 1a and will form part of the overall experience, - forms part of a continuous landscape	Medium - project forms part of continuous stream /wetland landscape sequence and therefore supports restoration/ conservation, education and visitor industry, art and design	Hlgh - environmental restoration, horticulture, landscaping, art and design pathways	NA	High - contributing project to Taumārere River Flood Management works and therefore a reduction in road closures due to flooding.	Low - short sections of walking track/ boardwalk are provided but may not exceed more than 0.5km, therefore this measure is scored as low
1D	Stream Restoration	No	High	Medium - supports the overall aspirations of Te Papa Pāororo as a wider environmental restoration project and connects to Moerewa upstream restoration objectives		Hlgh - supports upskilling in landscape restoration, environmental enhancement and maintenance projects	NA	High - contributing project to Taumārere River Flood Management works and therefore a reduction in road closures due to flooding.	NA
1E	SH1 Corridor Three Bridges – enhancement planting.	No	Low	Medium - contributes to attractiveness and perception of Kawakawa as a destination	Low - relatively small scale job. Work in implementation and ongoing in maintenance.	Low - upskilling opportunities around working within the SH corridor	Medium - planting creates edge friction and therefore contributes to perceptual reduction of the ability to speed.	NA	NA

Final





Mauri. Measures and Benefits.

	Township Benefits Kaupapa Matrix				Township Benefits Mauri					Overall	nvestn	Sroject
Catalyst/ Momentum/ Function	Welcome/ farewell	Mana	Manaakitanga	Taurimatanga	Whenua- land and water Ao Turoa- Flora/ fauna	Ira Tangata- identity and humanity	Wairua- soul and spirit	Pū Taiao - Elements	Overall Benefits Score	Overall Benefits Score. Low	tives.	Kaupapa Matrix. Low Project Business Case. Low
										<		~ <
High - Catalyst, due to nature of landholding project can be commenced separate to Taumārere River Flood Management works (beyond appropriate buffer zone to works) - weed removal, pest control.	Medium - provides significant contribution to environmental enhancement and and amenity at key entrance/ exit area.	High - exercise of kaitiakitanga by Ngāti Hine and local community as well as physical presence of restored environment builds reputation, pride and consequently mana.	NA	High - very real opportunity to deepen experience of place and experience of Ngāti Hine culture.	Hlgh - project restores health of waterway (awa) and extension of whenua.	Hlgh - project is an expression of kaitiakitanga and tino rangatiratanga and represents appropriate local decision making models.	High - project provides an opportunity for the community to come together for a positive purpose benefiting the health and wellbeing of the community itself and the local environment.	Medium - project will contribute to visitor stop, stay and spend in Kawakawa as well as significantly broaden the visitor experience offering		Medium	Medium	Medium
High - momentum -pending NRC flood management assessments indicating likelyhood or otherwise of works in this section of the Waiharakeke Stream	Medium - provides significant contribution to environmental enhancement and and amenity at key entrance/ exit area.	High - supports exercise of kaitiakitanga by Ngāti Hine and local community as well as physical presence of restored environment builds reputation, pride and consequently mana.	NA	Medium - very real opportunity to deepen experience of place and experience of Ngāti Hine culture.	Hlgh - project restores health of waterway (awa) and extension of whenua. Scored as per 1a as adjacent and continuous landscape feature.	High - project is an expression of kaitiakitanga and tino rangatiratanga and represents appropriate local decision making models. Scored as per 1a as adjacent and continuous landscape feature. Significant levels of Ngāti Hine involvement likely through governance, planning and execution.	Hlgh - project provides an opportunity for the community to come together for a positive purpose benefiting the health and wellbeing of the community itself and the local environment.Scored as per 1a as adjacent and continuous landscape feature.	Medium - project will contribute to visitor stop, stay and spend in Kawakawa as well as significantly broaden the visitor experience offering		High	High	High
High - contributing project to Taumārere River Flood Management works and therefore a reduction in road closures due to flooding.	Medium - contributes to ecological enhancement via cycleway approach	High - supports exercise of kaitiakitanga by Ngāti Hine and local community as well as physical presence of restored environment builds reputation, pride and consequently mana.	NA	Medium - very real opportunity to deepen experience of place and experience of Ngāti Hine culture.	Hlgh - project restores health of waterway (awa) and extension of whenua. Scored as per 1a as adjacent and continuous landscape feature.	High - project is an expression of kaitiakitanga and tino rangatiratanga and represents appropriate local decision making models. Scored as per 1a as adjacent and continuous landscape feature. Significant levels of Ngāti Hine involvement likel through governance, plannir and execution.	together for a positive purpose benefiting the health and wellbeing of the community itself and the local environment.Scored y as per 1a as adjacent and	Medium - project will contribute to visitor stop, stay and spend in Kawakawa as well as significantly broaden the visitor experience offering				
High - contributing project to Taumārere River Flood Management works and therefore a reduction in road closures due to flooding.	Medium - contribute to the arrival and departure experience as seen from three bridges area.	High - physical presence of restored environment builds reputation, pride and consequently mana.	NA	Medium - improves perception and delivers tangible water quality and habitat benefits, these aspects could drive a desire to deepen understanding	Hlgh - project restores health of waterway (awa) an by extension of whenua.	HIgh - the restoration of ancestral awa and landscapes in partnerships with present day owners and the broader community build cultural identity.	Hlgh - the restoration of ancestral awa and landscapes in partnerships with present day owners and the broader community builds social identity and cohesion.	well as placemaking and				
High - Momentum - builds on adjacent restorative projects	Medium - contributes to beautification of welcome/ farewell experience.	Medium - beautification contributes to perception, pride and therefore uplifts mana	NA	Low - small contribution made	Medium - contribution to wider restoration approach	Medium - contributes to identity in context with adjacent projects	Medium - contributes to identity in context with adjacent projects	Low - though potential in context of other projects				



Twin Coast Discovery



Mauri. Measures and Benefits.

		Indicative Inves & PGF Criteria.	tment Objectives	TCDR Overall Programme Outcomes									
Plan refere	ence	IAF 'low cost, low risk' investment eligibility	Assessment against PGF Criteria for eligibility	Visitor stop/ stay/ spend	Job creation/ employment	Upskilling and training opportunities	Safety	Resilience	New/ Improved walking and cycling infrastructure				
Number	Name	Low, Medium, High	Low, Medium, High										
ANDSCAPE.													
F	Stream Restoration	No	High	Medium - contributes to attractiveness and perception of Kawakawa as a destination	Medium - support restoration/ conservation and ongoing management industries. Similar in nature to adjacent Te Papa Pāororo projects but scope does not broaden to visitor services	HIgh - supports upskilling in landscape restoration, environmental enhancement and maintenance projects	NA	Medium - project will natural flood resilience through appropriate bank planting and will support river/stream bank stability. Planting and restoration over and above future engineering works will provide some resilience to road closure.	NA				
G	Stream Restoration	No	High	Medium - contributes to attractiveness and perception of Kawakawa as a destination	Medium - support restoration/ conservation and ongoing management industries. Similar in nature to adjacent Te Papa Pãororo projects but scope does not broaden to visitor services	HIgh - supports upskilling in landscape restoration, environmental enhancement and maintenance projects	NA	Medium - project will natural flood resilience through appropriate bank planting and will support river/stream bank stability. Planting and restoration over and above future engineering works will provide some resilience to road closure.	NA				
1	Hundertwasser Pk (excluding cycleway)	No	Medium	Medium - supports main attraction	Medium - restoration/ conservation	Hlgh - landscape restoration	NA	Medium - project will natural flood resilience through appropriate bank planting and will support river/stream bank stability. Planting and restoration over and above future engineering works will provide some resilience to road closure.	Medium				
	Stream Restoration	no	High	Medium - contributes to attractiveness and perception of Kawakawa as a destination	Medium - support restoration/ conservation and ongoing management industries. Similar in nature to adjoining Te Papa Pãororo projects but scope does not broaden to visitor services	HIgh - supports upskilling in landscape restoration, environmental enhancement and maintenance projects	NA	Medium - project will natural flood resilience through appropriate bank planting and will support river/stream bank stability. Planting and restoration over and above future engineering works will provide some resilience to road closure.	NA				
J	Stream Restoration	No	High	Medium - contributes to attractiveness and perception of Kawakawa as a destination	Medium - support restoration/ conservation and ongoing management industries. Similar in nature to adjoining Te Papa Pãororo projects but scope does not broaden to visitor services	HIgh - supports upskilling in landscape restoration, environmental enhancement and maintenance projects	NA	Medium - project will natural flood resilience through appropriate bank planting and will support river/stream bank stability. Planting and restoration over and above future engineering works will provide some resilience to road closure.	NA				

Final





Mauri. Measures and Benefits.

	Township Benefits Kaupapa Matrix				Township Benefits Mauri					Overall	Investm	Kaupap Project	50.000
Catalyst/ Momentum/ Function	Welcome/ farewell	Mana	Manaakitanga	Taurimatanga	Whenua- land and water Ao Turoa- Flora/ fauna	Ira Tangata- identity and humanity	Wairua- soul and spirit	Pū Taiao - Elements	Overall Benefits Score	Overall Benefits Score. Lo	Investment Objectives. Low	Kaupapa Matrix. Lo Project Business Case. Lo	- Mately
										W	W	Low	
High - Momentum - builds on Idjacent restorative projects	Medium - contribute to the arrival and departure experience as seen from three bridges area.	High - physical presence of restored environment builds reputation, pride and consequently mana.	NA	Medium - improves perception and delivers tangible water quality and habitat benefits, these aspects could drive a desire to deepen understanding	Hlgh - project restores health of waterway (awa) and by extension of whenua.	HIgh - the restoration of ancestral awa and landscapes in partnerships with present day owners and the broader community build cultural identity.	Hlgh - the restoration of ancestral awa and landscapes in partnerships with present day owners and the broader community builds social identity and cohesion.	Medium - builds and supports adjacent restoration projects as well as placemaking and perception/reputation projects for Kawakawa that overall support and enhance the likelihood of stay, stop and spend.					
High - Momentum - builds on adjacent restorative projects	Medium - contribute to the arrival and departure experience as seen from three bridges area.	High - physical presence of restored environment builds reputation, pride and consequently mana.	NA	Medium - improves perception and delivers tangible water quality and habitat benefits, these aspects could drive a desire to deepen understanding	Hlgh - project restores health of waterway (awa) and by extension of whenua.	High - the restoration of ancestral awa and landscapes in partnerships with present day owners and the broader community build cultural identity.	Hlgh - the restoration of ancestral awa and landscapes in partnerships with present day owners and the broader community builds social identity and cohesion.	Medium - builds and supports adjacent restoration projects as well as placemaking and perception/reputation projects for Kawakawa that overall support and enhance the likelihood of stay, stop and spend.					
High - Momentum	Medium - contributes	High - environment reputation	High - environment care = people care	High - education (passive/ didactic)	Hlgh - restorative	Hlgh - representation, authority, ownership	Medium	Medium					
High - Momentum - builds on adjacent restorative projects	Medium - contribute to the arrival and departure experience as seen from three bridges area.	High - physical presence of restored environment builds reputation, pride and consequently mana.	NA	Medium - improves perception and delivers tangible water quality and habitat benefits, these aspects could drive a desire to deepen understanding	Hlgh - project restores health of waterway (awa) and by extension of whenua.	High - the restoration of ancestral awa and landscapes in partnerships with present day owners and the broader community build cultural identity.	High - the restoration of ancestral awa and landscapes in partnerships with present day owners and the broader community builds social identity and cohesion.	Medium - builds and supports adjacent restoration projects as well as placemaking and perception/reputation projects for Kawakawa that overall support and enhance the likelihood of stay, stop and spend.					
High - momentum - builds on adjacent restorative projects	Medium - contribute to the arrival and departure experience as seen from three bridges area.	High - physical presence of restored environment builds reputation, pride and consequently mana.	NA	Medium - improves perception and delivers tangible water quality and habitat benefits, these aspects could drive a desire to deepen understanding	Hlgh - project restores health of waterway (awa) and by extension of whenua.	HIgh - the restoration of ancestral awa and landscapes in partnerships with present day owners and the broader community build cultural identity.	Hlgh - the restoration of ancestral awa and landscapes in partnerships with present day owners and the broader community builds social identity and cohesion.	Medium - builds and supports adjacent restoration projects as well as placemaking and perception/reputation projects for Kawakawa that overall support and enhance the likelihood of stay, stop and spend.					



RECOVINCIAL Twin Coast Discovery



Mauri. Measures and Benefits.

		Indicative Investi & PGF Criteria.	ment Objectives	TCDR Overall Programme	e Outcomes				
Plan referer	ice	IAF 'low cost, low risk' investment eligibility	Assessment against PGF Criteria for eligibility	Visitor stop/ stay/ spend	Job creation/ employment	Upskilling and training opportunities	Safety	Resilience	New/ Improved walking and cycling infrastructure
Number	Name	Low, Medium, High	Low, Medium, High						
LANDSCAPE.									
1K	Domain Hikoi/Street Walk -wayfinding.	No	Low	Medium - provides additional activity' attraction	Low - e.g. dog walking, personal trainer	Low - some landscape skill opportunities but scope of work means these are minor	NA - facilities are on road albeit low volume	NA	Medium 4.5km on road (by way of wayfinding)
1L	Bank Planting SH1/SH11 Intersection.	No	Medium	NA	Medium - civil works and landscaping, highway context	Medium - civil works and landscaping, highway context	NA	Medium- reducing bank steepness planting will reduce the likelihood of slips and subsequent blockage of SH1	NA
1M	Johnson Park – exotic tree removal and native replanting.	Yes	Low	NA	Low - Arboricultural/landscape	Low - Arboricultural/landscape	NA	NA	NA
1N	Te Mirumiru to Station Road Fire Station rear yard walkway.	Yes	Low	NA	Low - provides landscape and minor physical works	Low - provides landscape and minor physical works	High- Safety for pre-school children- to and from school	NA	Low- 0.1 km (100m)
10	Cycle Link Hundertwasser Park	No	High	Medium - provides additional activity' attraction	Medium - provides landscape and minor physical works	Medium	High- safety- cyclists removed from Kawakawa SH1 main street zone - traffic safety, Pedestrian safety (bikes off footpaths)	Low	Medium - 0.555km (555m)
1P	Pou Markers	No	Medium	Hlgh - improves destination	Medium - work for artists	Medium -possibility to distribute skills/ pass on knowledge	Medium- in conjunction with other initiatives	NA	NA

Final





Mauri. Measures and Benefits.

	Township Benefits Kaupapa Matrix				Township Benefits Mauri				
Catalyst/ Momentum/ Function	Welcome/ farewell	Mana	Manaakitanga	Taurimatanga	Whenua- land and water Ao Turoa- Flora/ fauna	Ira Tangata- identity and humanity	Wairua- soul and spirit	Pū Taiao - Elements	Overall Benefits Score
Medium - momentum - builds on existing unmarked local walk	NA	Medium - contributes through wayfinding and interpretative component	NA	Medium - provides deepening of experience through wayfinding and interpretive signage	NA	Medium - provides deepening of experience through wayfinding and interpretive signage	Medium - improves on an existing informal shared community experience (walking circuit) and create a more focal experience around it.	Medium	
Low - Function- improves safety and amenity	High - amenity and safety improvements	High - environment and amenity as well as safety function are improved as is reputation	NA	NA	Hlgh - restores poorly executed landscapes	Low - however local pride is uplifted through repair of a local eyesore		Low - some uplift due to an improved perception	
Low - Function- improves safety and amenity	Low - transitions vegetative experience from exotic to native trees	Low - transitions vegetative experience from exotic to native trees	NA	NA	Low - provides native specimen tree planting	Medium - representation, authority uplifted through native tree replacement of existing exotics.	Low - some uplift due to an improved perception	Low - some uplift due to an improved perception	
Hlgh- Momentum - project builds on existing Te Mirumiru project and improves pedestrian safety and reduces accessibility problem, reducing traffic on SH1 and health benefits from walking	Medium-improves pedestrian access to Te Mirumiru and therefore welcome / farewell function	High-pedestrian accessibility reduces spatial isolation of Te Mirumiru and uplifts mana	High -Pedestrian accessibility improvements improve experience for visitors and users alike therefore manaakitanga is improved	Low	Medium -improves connection reduces car dependance, contributes to environmental benefits - noise, carbon, congestion	High - supports Te Mirumiru as a significant contributor to sense of place and cultural identity	Medium - supports Te Mirumiru in this function	Medium - supports Te Mirumiru in this function	
Hlgh - momentum - project builds existing cycleway infrastructure and Te Hononga center under construction.	HIgh- Improves welcome/ farewell experience to Kawakawa	High - provision for cyclists, improved experience coupled with Te Hononga center uplifts mana of Kawakawa	High- well being of cyclists is provided for	High - provision for cyclists, improved experience coupled with Te Hononga center provides significant opportunity for Taurimatanga	Medium -improves connection reduces car dependance, contributes to environmental benefits - noise, carbon, congestion	Medium - routing of cycleway as significant visitor provider via Te Hononga will contribute to cultural identity.	Medium - routing of cycleway as significant visitor provider via Te Hononga will contribute to Wairua	Medium - routing of cycleway as significant visitor provider via Te Hononga will contribute to economic uplift.	
Hlgh -Create	Hlgh - Ngāti Hine identity	Hlgh -Ngâti Hine identity	Medium - spiritual well being	Hlgh - via artworks	Low	High	Hlgh - identity, pride		

RECOVINCIAL Twin Coast Discovery



Mauri. Measures and Benefits.

		Indicative Invest & PGF Criteria.	ment Objectives	TCDR Overall Programme	e Outcomes		
Plan refere	ence	IAF 'low cost, low risk' investment eligibility	Assessment against PGF Criteria for eligibility	Visitor stop/ stay/ spend	Job creation/ employment	Upskilling and training opportunities	Safety
Number	Name	Low, Medium, High	Low, Medium, High				
JOURNEY							
2A	Cycleway Rail Crossing, Boswell St and Gillies St to SH1 walkway establishment and upgrade.	Yes *excludes artwork	Medium	low	Low	Low	Hlgh- safety- cyclists remove from Kawakawa SH1 main stre zone - traffic safety. Forms pa of overall contribution
2B	Old Whangae Road SH1 intersection adjustment, Pedestrian and cycle crossing, south bound surface treatment.	Yes*Excludes parking	Low	Low - however does improve cyclist experience of Kawakawa	Low - specific jobs not created	Low - limited upskilling due to discrete nature of the job	High- safety- cyclists remove from Kawakawa SH1 main stre zone - traffic safety. Forms pa of overall contribution
2C	Three Bridges speed management – Hundertwasser themed painting or similar treatment.	No	Medium	HIgh contributes reputation/ identity/desire to stay	Medium - short term employment created	Medium - short term employment created	High - reduces perception are ability to speed
2D	Speed management – provide edge definition – planting and/or buildings, signs – raised threshold.	No	Low	Low - however does improve over all amenity through moderation of traffic speeds	Low - specific jobs not created	NA	High - moderates speeds
2E	Existing Pedestrian Crossing dis-establishment, new crossing, bus parking area upgrade.	yes	Medium	Low - traffic management solution. Some contribution to perception therefore potential to increase	Medium - short term employment created	Low civil works and landscaping	Medium - moderates safety concerns
2F	Vogel St/SH1 turning to/from hospital - road marking/surface treatment.	Yes	Low	Low - minor safety improvement project only	Low - specific jobs not created	NA	Medium - moderates safety concerns
2G	North and South gateway signage – before Three Bridges and Waiomio (near Oyster Shop).	No	Low	Medium - could influence spontaneous overnight stays	Low - specific jobs not created	Low - briefs for artists	NA

Final



Isthmus.

Resilience

New/ Improved walking and cycling infrastructure

ed reet oart	NA	Low- 0.26km (260m)
ed reet oart	NA	Low approx 50m
round	HIgh - avoids bridge replacement	NA
	NA	NA
	NA	Hlgh - provides safer pedestrian and cycle links and interface with traffic flow
	NA	Low - not cycling infrastructure
	NA	NA



Mauri. Measures and Benefits.

	Township Benefits Kaupapa Matrix				Township Benefits Mauri					Overall	roject nvestm	Mauri. (aupapa
Catalyst/ Momentum/ Function	Welcome/ farewell	Mana	Manaakitanga	Taurimatanga	Whenua- land and water Ao Turoa- Flora/ fauna	Ira Tangata- identity and humanity	Wairua- soul and spirit	Pū Taiao - Elements	Overall Benefits Score	Overall Benefits Score. L	Business Case. <mark> </mark> 1ent Objectives.	Mauri. Kaupapa Matrix.
										-ow	Low	a a a a a a a a a a a a a a a a a a a
Medium- momentum - project builds existing cycleway infrastructure and Te Hononga center under construction.	Medium - Improves welcome/farewell experience to Kawakawa	Medium - provision for cyclists, improved experience coupled with Te Hononga center uplifts mana of Kawakawa	Medium - well being of cyclists is provided for	Low - however some opportunity to provide deeper visitor experience	NA	low - can support some cultural narratives	low - can support some cultural narratives	Medium- supports tourism		Medium	Medium Medium	
Hlgh - momentum - project builds existing cycleway infrastructure and Te Hononga center under construction.	Hlgh- Improves welcome/ farewell experience to Kawakawa	HIgh - provision for cyclists, improved experience coupled with Te Hononga center uplifts mana of Kawakawa	Medium- well being of cyclists is provided for	Low - however some opportunity to provide deeper visitor experience	NA	low - can support some cultural narratives	Medium -improves local experience of Kawakawa	Medium- supports tourism		Hig	Hig	High
Medium - carries momentum for Kawakawa Hundertwasser identity	Hlgh-contribution to welcome farewell	High - overall recognisability of Kawakawa is improved therefore mana	NA	Medium - contributes to a deeper experience	NA	Medium - will be seen in context of cultural narratives	Hlgh - contributes to safety	Medium- supports tourism			5 5	5 5
Low - Improves Function and safety	Medium - Improves welcome/farewell experience to Kawakawa	Medium- contributes to identity therefore uplifts Mana	Low - does not contribute to Manaakitanga	Low - however some opportunity to provide deeper visitor experience	NA	low - can support some cultural narratives- building facades	medium - contribution to safety	NA				
Low - Improves Function and safety	Medium - Improves traffic navigation Kawakawa	Low - some contribution through improved traffic flow	Low - does not contribute to Manaakitanga	Low - however some opportunity to provide deeper visitor experience	Medium- some contribution in reducing congestion, noise and air pollution	NA	Medium	NA				
Low	Medium - Improves traffic navigation Kawakawa	Medium- better functioning traffic contributes to mana	Low - does not contribute to Manaakitanga	Low - however some opportunity to provide deeper visitor experience	Medium- some contribution in reducing congestion, noise and air pollution	NA	Medium - contributes to safety	NA				
Medium	High - contributes to welcome/farewell	HIgh - if done well/ improves identity	Medium -if communicating essential needs	Low - however some opportunity to provide deeper visitor experience	NA	Medium	Medium	Medium- supports tourism				

RECOVINCIAL Twin Coast Discovery



		Indicative Inves & PGF Criteria.	tment Objectives	TCDR Overall Programm	e Outcomes				
Plan reference		IAF 'low cost,Assessmentlow risk'against PGFinvestmentCriteria foreligibilityeligibility		Visitor stop/ stay/ spend	Job creation/ employment	Upskilling and training opportunities	Safety	Resilience	New/ Improved walking and cycling infrastructure
Number	Name	Low, Medium, High	Low, Medium, High						
ESTINATION	l								
3A	Bob Thomas Park and play space upgrade.	No	Low	High - facilities for children may encourage overnighting	Med- potential	Medium - landscape skills	NA	NA	NA
3	Mainstreet Pou and bridge artwork expressing Ngāti Hine through art.	No	Medium	HIgh - improves destination	Medium - work for artists	Medium -possibility to distribute skills/ pass on knowledge	Medium- in conjunction with other initiatives	NA	NA
с	Johnson Park youth focus upgrades – establish skatepark and youth 'play' space.	No	Medium	HIgh - improves destination	Medium - jobs in landscape construction and maintenance contracts	HIgh - potential to upskill in landscape construction specifically specific skills in skatepark, youth park and play park construction.	NA	NA	NA
Ð	Kawakawa Domain destination upgrades – walking, cycle trail, sports, events.	No	Medium	Low 1 to 2 nights \$300-\$600 spend	Medium - 2 (estimate) vegetation management/planting pest management path construction art/sculpture	Medium- vegetation management maintenance contracting landscape construction	Medium - provides off road exercise opportunities	NA	Hlgh-1.5km





Mauri. Measures and Benefits.

	Township Benefits Kaupapa Matrix				Township Benefits Mauri					Overall I	Investm	Kaupapa Drniect (Mauri.
Catalyst/ Momentum/ Function	Welcome/ farewell	Mana	Manaakitanga	Taurimatanga	Whenua- land and water Ao Turoa- Flora/ fauna	Ira Tangata- identity and humanity	Wairua- soul and spirit	Pū Taiao - Elements	Overall Benefits Score	Overall Benefits Score. Low	ent Objectives. Low	Kaupapa Matrix. Low Proiect Business Case. Low	Low
ligh - momentum	High- provides (for visitors)	High - provision of	High- provides better	High	NA	High - provision of	Low - some provision	Medium - considered and					
	appropriate rest stops and play areas for children	appropriate considered and well designed facilities	quality space for children			appropriate considered and well designed facilities		well designed playground will contribute to stay stop and speed.		Medium	Medium	Medium	Low
Hlgh -Create	Hlgh - Ngāti Hine identity	Hlgh -Ngāti Hine identity	Medium - spiritual well being	Hlgh - via artworks	Low	High	Hlgh - identity, pride			High	High	High	Hinh
Hgh -create	Medium	High	Medium	Medium	Hlgh - access to awa	Medium	Medium	Medium					
Medium -Function. project improves use of relatively undeveloped Domain land and adds additional walking and cycling opportunity, passive recreational opportunities	Medium - not at entrances broad sense uplifts amenity therefore sense of welcome	HIgh - increases amenity and recreation values, improves reputation and therefore Mana	Hlgh- provision of water and compost toilets provides for visitor needs therefore achieves these aspects of manaakitanga	Hlgh -Interpretative signage and didactic education through passive connection to whenua and plants contributes to Taurimatanga	High -restoration	Hlgh- through Ngāti Hine narrative in artwork and interpretive signage	High- provide through additional recreational opportunities, fitness and exercise - physical and mental health benefits	Hlgh-Yes opportunity for local employment in construction and maintenance - skills pathway					



RECOVINCIAL Twin Coast Discovery

Delivery Plan. Cost Assumptions.

General Cost Assumptions and Clarifications.

Costings included are based on the projects identified. These projects are defined only at a high level and are as described in the project matrix included within the Township Plans. It is important that this high level nature is appropriately acknowledged when progressing projects for funding.

While Isthmus has undertaken site walkovers with the Communities as part of the Enquiry by Design engagement process, specific design investigation has not been undertaken. Therefore all measurements, percentages, numerical values and the like on which the Costings are based are desktop in nature and should be understood as such. In generating measurements Isthmus has relied on data contained within the Far North District Council Maps (for FNDC townships) and Google Earth for Dargaville (KDC) and the analysis tools contained within those information data bases.

FNDC and KDC planning maps (District Plan) have been used to inform existing landuse and understood in the context of District Plan reviews by both KDC and FNDC, acknowledging the intention for the NZTA Township Spatial Plan process to inform the District Plan review. Statutory Planning in relation to the Resource Management Act and other statutes is understood to be a component of feasibility analysis for next phases and therefore should be included in any next steps undertaken by NZTA or Council Partners.

The Northland Township Spatial plans produced are holistic in nature. Land Ownership as has been considered at a high level only following a best outcome for township philosophy. No discussion with landowners has occured and this should form the basis of the next steps approach per project. Similarly beyond the Enquiry By Design process no additional mana whenua, community or stakeholder engagement has occurred and any such should be included in project next steps. Content reviews have been undertaken by NZTA SMEs and the relevant FNDC and KDC specialists particularly in relation to transport projects but also covering Urban Design and Planning. By nature these reviews are high level and individual projects will require the appropriate reviews going forward. It is understood at time of writing that NZTA is undertaking an Independent Safety Audit on Final Draft Improvement Plans there for all projects should be cross checked against ISA outcomes.

Costs have been estimated per project by a NZIQS (Affil) Quantity Surveyor based on the descriptions provided by Isthmus. The QS has not undertaken site visits for any of the listed Townships. The general assumptions made by the QS are as follows;

- Site visits have not been done by the estimator for any of the estimates, assessment has rather been made from Google Street View
- All Costs exclude GST
- Costs exclude Property purchase (unless specifically noted)
- Costs are based on current day costs, no allowance for escalation
- Fees allowed assume large chunks of work will be done in one package rather than small individual discrete packages of work

Estimates include all phases of a project including investigation, design and construction. Allowances include for consents, mana whenua, community and other stakeholder engagement and professional input and thus include fees. Costings cover typical works processes for these phases. For some types of projects alternate (non typical) methodologies may reduce overall costs. Environmental restoration (weed removal and planting) are good examples of this where community participation coupled with sensible staging could reduce costs. It is therefore worth considering alternate methodologies as part of any next steps analysis whist weighing up any impacts on job creation potentially arising.

Contingencies are included in the cost response. Contingency plus values represent the upper of the cost range (high end) for any represented project, while the pre-contingency value is to be considered the base of the range (low end). Contingency has in general been estimated at 30%.

- Design and Delivery costs 16% of Base Physical Works
- Contingency 30% applied to Project Base Estimate

Per project cost assumptions are provided in the Delivery Plan sections of the individual Township Plan Projects. These again are high level asumptions commensurate with desktop levels of analysis pertaining to the individual project line items. A high level risk profile is also provided. Projects are high level and require further design for construction. As such Isthmus accepts no liability for the execution of future stage and expects due diligence to be undertaken by Project Owners for any project identified in Northland Township spatial plans. Future stages should include appropriate engineering, planning, heritage, archaeological, ecological, social assessments (and other relevant assessments/ investigations) where applicable as well as cultural heritage assessments / mana whenua engagement in the design process.



WAKA KOTAH



Fina



Delivery Plan. Cost Assumptions.

Cost Assumptions to Note for Specific Project Improvement Types.

- A cost peer review has been completed as part of the IQA process, and negotiated rates are reflected in the final delivery costs.
- Riparian Planting and restoration rates include initial weed clearing, plants at 1m centres, 3 year plant and weed maintenance within contract (CAPEX cost). Cost risk managed through: option for reduction in area or wider plant spacings, the likelihood of local planting and maintenance contracts and volunteer support, the potential to mulch only on high amenity edges vs spraying weeds (or alternative local employment for hand releasing), and a contingency buffer.
- Road Sealing includes rebuild of base and chipseal finish to standard specification
- Streetscape upgrade works / Town Centre mainstreet upgrade allow for two separate rates based on quality benchark comparisons- a higher rate for larger towns with mainstreet or parkway/ civic street type upgrades, and a lower rate for the remainder of streetscape upgrades in smaller towns.
- Sea wall repairs allow for a mix of scenarios based on further condition assessment and geotech, ranging from repair to rebuild, with cost risk managed by selecting an average/ proportionate rate that allows for a mixed percentage of both.
- Boardwalk rates allow for an average/ proportionate cost with flexibility around a combination of possible handrail options (no handrail, handrail, both sides, and hand rail one side). It assumes a basic design with mangrove and wetland scenarios and some difficult access, and makes allowance for earthworks, site clearance, demolition, landscaping etc.
- Retaining walls are generally included where paths require stabilisation, and may include a handrail.
- Further clarification around land acquisition costs should be considered at the time of investigation. At present, land costs have been excluded from the estimates, however there are likely to be small areas where land purchasing is required.

OPEX Assumptions.

- Operational costs (OPEX) are on a per annum basis i.e a one year OPEX cost shown in the delivery phases to which it applies- short/ mid/ long. For example, if an OPEX cost is initiated in the mid term and carries on- it will appear in the mid and long term delivery columns. If an OPEX cost starts in the short term but it is completed by the mid term timeframethen the OPEX cost will appear in the short and mid term columns.
- OPEX costs will be multiplied as part of the NPV assessment for the TCDR programme business case investment map. This is typically calculated across the 10 year delivery programme identified in the Township Plans, (or in some specific cases a 40 year programme).
- OPEX costs include things like human resource- e.g. traffic warden, events organisation, or an ongoing maintenance cost like weed removal/ pest control and monitoring. OPEX costs are only included if they are very specific to the successful implementation of a physical improvement project- to support ownership, and for placemaking/ temporary tactical urbanism interventions preceding the 'permanent' development of public infrastructure. Opportunities for community ownership or participation are called out by project and calculated by the QS on a yearly basis. Each town has its own mechanisms for placemaking and community-led initiatives, and the project improvements aim to support this in a way that catalyses other education and employment opportunities such as local guided tours and whanau owned businesses.
- In addition, an OPEX cost has been included for one person per township in a full time community champion/ programme co-ordinator position.
- NO CONSEQUENTIAL OPEX has been included in the costings- i.e. OPEX costs resulting from upgraded and new assets. Councils would need to calculate and build into their programmes, and identify which projects might require a higher standard/ regime of maintenance than the standard contractual arrangement, inclusion in maintenance contracts for new assets, or alternative contractual arrangements with another partnering entity.
- Fees for investigations, design etc are all assumed CAPEX costs
- OPEX costs have 30% contingency on the per annum rate

- businesses on nearby journeys.
- All costs are rounded to the nearest \$1000
- shown for one year only in the Township Plan.

Key:	
NLTF	Natior
NZTA	NZ Tr
PGF	Provir
FNDC	Far No
LTP	Long
PDU	Provir
MBIE	Minist
MOE	Minist
NRC	North
KDC	Kaipai
IAF	Invest
OPEX	Opera
CAPEX	Capita



 There is some overlap at a programme investment level with visitor information and wayfinding, and for this reason, items like APP development for storytelling, free wi-fi, visitor ambassadors/ personnel to run visitor kiosks etc are NOT included. By way of example- the wayfinding business case makes allowance for ambassadors with the following definition: Conduct a Northland Journeys Ambassador Programme offering training and recognition for managers and staff at visitor related businesses so they can confidently cross-sell attractions or

• A note for the reviewer- The cost peer review completed as part of the IQA process bundles CAPEX and OPEX costs together into a total township value which will appear different to the total costs included in this Township Plan. This is because OPEX costs are separated and

> nal Land Transport Fund ransport Agency ncial Growth Fund lorth District Council Term Plan ncial Development Unit stry of Business, Innovation and Employment stry of Education nland Regional Council ara District Council tment Assessment Framework ation Cost

al Cost



Delivery Plan.

Plan referen	ce	Typical owner	Potential Funding stream	'low cost, low risk' investment eligibility	Estimated costs short term 1-3 years		Estimated costs mid term 3-5 years		Estimated cost 5-10 years	
Number	Name				OPEX	CAPEX	OPEX	CAPEX	OPEX	(
LANDSCAPE									_	_
1A	Wetland Restoration	Ngāti Hine as landowner FNDC NRC	DOC Ngã Whenua Rāhui Fund MfE Te Mana o Te Wai Fund PGF	No	13,000	1,684,000	13000	438,000		1
	Wetland Restoration	FNDC	LTP	No	13,000	656,000	13,000	299,000		
		NRC Ngāti Hine as key stakeholde	er							
1C	Wetland Restoration	FNDC	PGF	No	6,500	24,600	6,500	97,000		
		Ngāti Hine as key stakeholde Northland Fish and Game	er							
1D	Stream Restoration	NRC	LTP/PGF	No		334,000		169,000		2







-	Cost assumptions and risk profile
CAPEX	
1,513,000	OPEX Cost - Pest Control. Fees costed at 16% and contingency costed at 30%.

303,000

OPEX Cost - Pest Control. Fees costed at 16% and contingency costed at 30%.

431,000

OPEX Cost - Pest Control. Fees costed at 16% and contingency costed at 30%.

423,000

Fees costed at 16% and contingency costed at 30%.



Delivery Plan.

Plan referer	ice	Typical owner	Potential Funding stream	Indicative IAF 'low cost, low risk' investment eligibility	Estimated term 1-3 ye	costs short ears	Estimated 3-5 years	costs mid term	Estimated 5-10 years	costs long term	Cost assumptions and risk profile
Number	Name				OPEX	CAPEX	OPEX	CAPEX	OPEX	CAPEX	
LANDSCAPE									_		
1E	SH1 Corridor Three Bridges – enhancement planting.	NZTA	NLTF	No		125,000		33,000		33,000	Allows for traffic management. Fees costed at 16% and contingency costed at 30%.
1F	Stream Restoration	NRC	LTP	No		83,000		46,000		46,000	Fees costed at 16% and contingency costed at 30%.
 1G	Stream Restoration	NRC	PGF/LTP	No		90,000		35,000		87,000	Fees costed at 16% and contingency costed at 30%.
 1H	Hundertwasser Pk (excluding cycleway)	КНРСТ	PGF	No		4,664,000		589,000		1,235,000	Fees costed at 16% and contingency costed at 30%.
 1I	Stream Restoration	NRC	NRC- Region Wide Fresh-Wate	er no	13,000	284,000		94,000		318,000	Fees costed at 16% and contingency costed
			and Land Management Rate NRC - (Future) LTP Taumārero Flood Scheme environmental mitigation works.	9							at 30%.
1J	Stream Restoration	NRC	PGF/LTP	No	13,000	674,000		419,000		956,000	Assumes temporary electric fencing - allows 100m to be reused over 10yr period. Fees costed at 16% and contingency costed at 30%.







Delivery Plan.

Plan referer	nce	Typical owner	Potential Funding stream	Indicative IAF 'low cost, low risk' investment eligibility	term 1-3 y	d costs short years	Estimated 3-5 years	d costs mid term	Estimated costs 5-10 years	
Number	Name				OPEX	CAPEX	OPEX	CAPEX	OPEX	C/
LANDSCAPE									_	
1K	Domain Hikoi/Street Walk -wayfinding.	FNDC	LTP	No		51,000		29,000		-
1L	Bank Planting SH1/SH11 Intersection.	NZTA	NLTF	No		129,000		-		-
<mark>1</mark> M	Johnson Park – exotic tree removal and native replanting.	FNDC	LTP	Yes		53,000		26,000		26
	Te Mirumiru to Station Road Fire Station rear yard walkway.	NGāti Hine	PGF/ NLTF (safety and transport choice)	Yes		10,000		86,000		-
10	Cycle Link Hundertwasser Park	КНРСТ	PGF/ NLTF (safety and transport choice)	No		186,000		1,773,000		-
10	Pou Markers	NGâti Hine	PGF	No		139.000		-		
1P	Pou Markers	NGāti Hine	PGF	No		139,000		-		





sts long term	Cost assumptions and risk profile
CAPEX	
-	Fees costed at 16% and contingency costed at 30%.
	Fees costed at 16% and contingency costed
	at 30%.
26,000	Fees costed at 16% and contingency costed at 30%.
-	Fees costed at 16% and contingency costed at 30%.
-	Fees costed at 16% and contingency costed at 30%.
-	Fees costed at 16% and contingency costed at 30%.



Delivery Plan.

Plan refere	nce	Typical owner	Potential Funding stream	Indicative IAF 'low cost, low risk' investment eligibility	term 1-3 y	d costs short /ears	Estimate 3-5 years	d costs mid term	Estimate 5-10 year	
Number	Name				OPEX	CAPEX	OPEX	CAPEX	OPEX	CA
JOURNEY							_			_
2A	Cycleway Rail Crossing, Boswell St and Gillies St to SH1 walkway establishment and upgrade.	FNDC	PGF	Yes *excludes artwork		55,000		389,000		-
2B	Old Whangae Road SH1 intersection adjustment, Pedestrian and cycle crossing, south bound surface treatment.	FNDC	NLTF	Yes*Excludes parking		88,000		313,000		-
2C	Three Bridges speed management – Hundertwasser themed painting or similar treatment.	NZTA	NLTF	No		179,000	8,000	0	8,000	0
2D	Speed management – provide edge definition – planting and/or buildings, signs – raised threshold.	NZTA	NLTF	No		57,000		-		-
2E	Existing Pedestrian Crossing dis- establishment, new crossing, bus parking area upgrade.	FNDC	NLTF	yes		589,000		-		-
2F	Vogel St/SH1 turning to/from hospital - road marking/surface treatment.	FNDC	NLTFP	Yes		45,000		-		-
2G	North and South gateway signage – before Three Bridges and Waiomio (near Oyster Shop).		NLTF	No		109,000		-		-





osts long term	Cost assumptions and risk profile
CAPEX	
-	Fees costed at 16% and contingency costed at 30%. Excludes the investigation and relocation of services. Excludes investigation of alternative intersections along SH1
-	Fees costed at 16% and contingency costed at 30%.
0	Allows for bridge access unit. OPEX Cost - Maintenance (painting and water blast cleaning). Fees costed at 16% and contingency costed at 30%.
-	Allows for planning fees. Fees costed at 16% and contingency costed at 30%.
-	Fees costed at 16% and contingency costed at 30%. Excludes consultation with a Rail Specialist and resurface road with paving treatment next to Carters
-	Fees costed at 16% and contingency costed at 30%.
-	Allows for armco barrier at south signage. Fees costed at 16% and contingency costed at 30%.



Delivery Plan.

Plan referer			risk' investment				Estimated costs 5-10 years	
Number	Name				OPEX CAPEX	OPEX CAPEX	OPEX C/	
DESTINATION								
3A	Bob Thomas Park and play space upgrade.	FNDC	PGF	No	94,000	1,264,000	-	
3В	Mainstreet Pou and bridge artwork expressing Ngāti Hine through art.	Ngāti HIne	PGF/ NLTF (Amenity and placemaking contributing to slow speed env)	No	223,000	-	-	
3C	Johnson Park youth focus upgrades – establish skatepark and youth 'play' space.	FNDC	PGF	No	107,000	814,000	62	
3D	Kawakawa Domain destination upgrades – walking, cycle trail, sports, events.	FNDC	PGF	No	249,000	743,000	24	





ts long term	Cost assumptions and risk profile
CAPEX	
-	Fees costed at 16% and contingency costed at 30%.
-	Fees costed at 16% and contingency costed at 30%.
625,000	Fees costed at 16% and contingency costed at 30%.
241,000	Fees costed at 16% and contingency costed at 30%.



Delivery Plan.

	Estimated term 1-3 y	l costs short ears	Estimated 3-5 years	l costs mid term	Estimated o 5-10 years
	OPEX	CAPEX	OPEX	CAPEX	OPEX
PROJECT AMBASSADOR Community champion/ programme ambassador	72,670		72,670		72,670

OVERALL PROJECTS COSTING	Total S Term (OPEX Te		Term OPEX		Term OPEX	Total Long Term CAPEX	Total Overall CAPEX
Total OPEX and CAPEX	131,170	10,),981,600	113,170	7,656,000	80,670	6,237,000	24,874,600





costs long term	Cost assumptions and risk profile
CAPEX	

Allows 1 person full time at \$25/hr. Contingency 30%.



Environmental and Social Risk.

Environmental & social risks (ESR) cover all the technical areas of biodiversity, heritage, water & air quality, noise, vibration and social considerations. Heritage is both a risk and an opportunity for all the township projects, and fits within the suite of environmental and social risks to be considered. High risk flags for particular projects have been included in the 'key risks' column of the Improvement Plan project details, and inform the contingency cost assumptions. The Township Plan have been developed with an urban design and landscape lens, and an ESR screen has been applied by town for high level awareness. The ESR screen utilises NZTA's standard policy and tools.

https://www.nzta.govt.nz/assets/Highways-Information-Portal/ Technical-disciplines/Environment-and-social-responsibility/Standard/ z19-environmental-and-social-responsibility-standard.pdf

As future project funding and implementation pathways are confirmed, project owners will need to give further attention to the wider suite of transport risks - planning, consenting and delivery, as well as network maintenance. Noting these risks means they can be provided for in budgets and project reviews. In the next stage, assessments of these ESR risks will lead naturally to inform the wider consenting requirements of the Resource Management Act (RMA), Heritage NZ Pouhere Taonga Act 2014 (HNZPTA) or DOC and other permits required. Also note that geotechnical investigations may require consent or permits depending on the method and location, and any environmental effects. It's imperative that these ESR risks are identified within the earliest stages of work on feasibility investigations and research, concept design and master plans so they can be built into the provisional and contingency sums, contract briefs and specifications for projects, and then flow into the detailed design briefs. For example missed archaeological sites and sites of significance to iwi could be potential fatal flaws to the location of planned works, just as the coastal marine environment will create certain expectations for design and consenting. An archaeological and built heritage assessment will provide an alert on areas to pay attention to in both design and consenting. Signage clutter and placement can have an impact on the setting and authenticity of a heritage structure or heritage area. The installation of signage, artworks, landscaping features also needs to be assessed for archaeological effects and a potential authority (permit) from Heritage NZ. Paint applied with care to heritage listed/scheduled buildings is reversible and can lift the appearance of streetscapes and showcase previously hidden design elements or guirks of a building.

Refer to p.g 70-71 for the ESR assessment.





lsthmus.

Environmental and Social Risk.



Final



Twin Coast Discovery

		אממונוסחמו וחצנרטכנוסחs מחם כסחנפחנ, וחכוטמוחg וחוסרmation sources, נס חפוף כסוווףופנפ נחפ screen כמח ספ וסטחם	and the difference of the second		1		
Decide how many times screen should be filled out (Group Options)	s screen		can be found on the <u>Highways</u> Refer to screen questions explanation, particularly if you answered yes to any of the questions		Complete page 2 of scr	ges here.	Incorporate page 2 text in IBC assessment of options table (Background and MCA)
PROJECT LOCATION: Kawakawa		PROJECT PURPOSE: DATE: DATE: DATE:			OPTION DESCRIPTION:		
CATEGORY		OUESTION	ANSWER			USEFUL INI SOURCES	USEFUL INFORMATION SOURCES
		What is the zoning of adjacent land? Are there any encumbrances on the land? e.g. Maori Reserve or	Rural		Commercial		District/Unitary Plan Zoning Maps
	6	other reserve/covenants	Industrial		Residential		
GENERAL			High density residential		Parks/open space		
	G2	Does the option disturb previously undisturbed land?	*			•	
	5	What is the construction timeframe?	>18 months	•	<18 months	Hac M AT Z M	h Environmental and Covial
	NE1	Are there any outstanding/significant natural reatures (e.g. geological or geothermal)/landscapes?	~	•	z	Risk Map- Na	и z на мартир спугоптелка апа зоска Risk Map- Natural Environment
	NE2	Will the option affect the coastal marine area, wetlands, lakes, rivers, streams or their margins?	¥	•	z	Regional Plan	Maps and Schedules
NATURAL ENVIRONMENT	NE3	Will the option affect areas of the conservation estate, or areas of known significance for biodiversity or known habitats of uncommon or threatened species?	7	۰	z	District Plan	Maps and Schedules
	NE4	Is the option in an area of potential hazard risk e.g. fault lines, significant erosion, flooding, sea level rise etc?	7	•	z	Department o	of Conservation
	NE5	Will more than 0.5 hectares of vegetation be removed? What type? Clearing of weeds	٨		z		
	CH	Are there sites/areas of significance to Maori within 200m of the area of interest?		•	z	Iwi NZTA MapHu	ıb Environmental and Social
	CH2	Are any recorded, scheduled or listed archaeological sites within 200m of the area of interest?			z	 Risk Map- Cu Heritage New 	lture and Heritage · Zealand List
CULTURAL AND HISTORIC	CH3	Are any scheduled, listed or other important heritage buildings/ structures within 200m of the area of interest?		•	z	NZ Archaeold District Plan I	gical Association Maps and Schedules
HERITAGE	CH4	Will the option affect the setting of any historic building/structure or archaeological site?		•	z	Regional Plan	Maps and Schedules ge List
	CH5	Is a group of archaeological sites or an area of historic built environment (even partially) within 200m of the area of interest?		•	z	NZTA GIS pre	GIS predictive models
	뙾	What is the One Network Road Classification?	National		Regional	NZTA MapHu Risk Maps- H	lb Environmental and Social uman Health and
	HH	Is the area of interest designated as a non-compliant airched?			Collector	Community w	hich includes: airsheds (including one
	ННЗ	Are there medical sites, rest homes, schools, child care sites, residential properties, maraes or other sensitive receivers located				network cla - Highly sens Regional Cour	ssification) itive receivers ncil Contaminated sites
НОМАИ НЕАLTH		Does land use within 200m of the area of interest include industrial sites, chemical manufacturing or storage, petrol stations, vehicle maintenance, timber processing/treatment, substations, rail yards, landfills or involve other activities that may result in ground		•		Team	
	ŧ	OR OR Are there HAIL or SLUR (contaminated) sites within 200m of the area of interest?		•			
SOCIAL	2	Does the option affect access to community facilities i.e. libraries, open space etc (either temporarily or permanently)?	۲ Which? Refer to indivi	• dual impr	Individual improvement projects	NZTA MapHu Project Team District Plan	d such
	S2	Does the option affect community cohesion and accessibility including vehicular connectivity on the local road network?			Z	Council and C Documents	ommunity Strategy
	1010	Are there opportunities to enhance infrastructure for, and/or improve access to, public transport and/or active modes of travel such as as walking and cycling?	~		z	NZTA MapHub Env Risk Map- Natural E Routes)	b Environmental and Social tural Environment (Scenic
URBAN AND	ULD2	Does the option enhance the development potential of adjacent land where appropriate?	~	•	z	Regional Land Tra	l Transport Plan
DESIGN	0LD3	Is the option located on a themed highway? Is the option part of or near a national cycle or walking route?	~		z	Strategies an	Strategies and District Plan





	Answers and Comments Refer to screen questions explanation to help complete this part.	Summarize the potential environmental and social risks/impacts associated with this option. Consider short and long term risks and impacts.	A I ENVIRONMENT.	Outstanding/significant natural features and conservation land zoning areas within Kawakawa (as per FNDC District Plan). Potential to effect streams or their margins due to the location of Kawakawa (as per FNDC District Plan). Potential to effect significant natural features/conservation areas due to conversation zones located in or around Kawakawa (see FNDC District Plan). Kawakawa is at risk of flooding (as per FNDC District Plan).	HERITAGE. No listed maori or archaeological sites in the FNDC District plan however due to the age and history of Kawakawa there is the potential for significant maori sites to be located in or around township. Kawakawa has a number of listed heritage buildings in the FNDC district which are located within or near to projects.	HUMAN HEALTH: One Network Road Classification -Regional SH, Primary and Secondary Collector Roads, Access and Low Volume Roads. Unable to find source for airshed information for Kawakawa. Kawakawa has historically had rail yards and rail industries, as well as coaling industries. Kawakawa currently has a industrial precinct which hosts a number of potential HAIL sites Unable to find source for SLUR information for Kawakawa	Most improvement projects (in particular roading, walking and cycling related projects) while enhance community cohesion and accessibility but impact accessibility during construction phases.	The responses above will be used in the IBC assessment of options summary table: MCA of the Option.	URBAN AND Most improvement projects will allow for improved walking, cycling and accessibility. As well as improved urban/landscape character and visual amenity and enhance the opportunity for potential adjacent development.
NZT		1. Summarize the poter Consider short and lo	NATI IRAL ENVIRONMENT					The responses above will be	URBAN LANDSCAPE DE

Incorporate the relevant comments from above into the economy, social and geography sections of the IBC assessment of options summary table.

2. What are the environmental, social integration, landscape design or urban design benefits or opportunities presented by this option? Particularly record opportunities that could be lost if not considered early in the design process.

Restoring the health of the stream, with consideration of improving stream water quality, restoration planting and improving recreation use of these areas. Community spaces to encourage visitors to 'stop, stay and spend' which also mutually benefit the local community.

Ω.



Twin Coast Discovery

Isthmus.

NAL Rail investigation and potential reopening of rail line and the flow on effects to Kawakawa. Flooding investigation.

oast	Disc	overy	IS	
			oN	
	Isthmus - TB/HK		Yes	
	Completed by	Reviewed by NZTA Project Manager	Incorporated results into IBC assessment of options Yes summary table?	

The Way Forward.

Summary.

The Township Plans identify a number of improvement projects that help to achieve the vision and key concepts identified with each community through an Enquiry by Design process, captured over workshops in April/ May and June 2019. These workshops were also attended by Council staff and elected representatives in some cases, as well as lwi Hapū representatives. The Township Plans support a Business Case approvals process that can be used for subsequent funding applications.

Following completion of the approvals process, recommended plans can be progressed into the investigation, planning and design phase by the appropriate owner; with some expected evolution of the recommended plans during these reviews.

The Township Plans identify projects that have potential to bring mutual benefit to community and visitors for each of these towns – supporting place, function and wellbeing in order to elevate the visitor experience and promote 'stop, stay and spend'. It is anticipated that the Township Plans could be used not only to support future funding applications, but also for Council planning, work programmes and District Plan Review. They can also be used by the communities themselves to visualize, support and even lead community projects. Please note that:

- Improvement projects are both large and small they are packaged in a way that achieves a mix of 'low cost, low risk' interventions, and longer term transformative projects that will require further design and feasibility investigations.
- Projects are grouped into themes: Journey (roading improvements: state highway and local roads, predominantly low cost, low risk), Landscape (trails and environment), and Destination (civic and recreational public spaces, and visitor attractions).

Funding pathways for implementation.

Funding streams will vary depending on eligibility and priority and not all of the improvements will necessarily attract funds from the National Land Transport Fund (NLTF). The Township Plans endeavour to map 'the way forward', acknowledging that the Councils will take a lead role in funding applications and ownership of the identified projects. Township Plans can be conceived as a starting point for investment and a catalyst for economic uplift based on the following principles:

- It is anticipated that each Council will carry out its own necessary internal approval process for socialising the Township Plans, once the Business Case is completed. This may include formal approval for an individual improvement, or endorsement of the Township Plan in its entirety as a 'road map' and investment tool for funding applications and future work programmes.
- Timeframes and costings should be treated as estimates and will need to be confirmed as part of the activity progression to either a detailed design or implementation phase.
- Councils will need to make decisions around how to finance and implement the projects and partnership opportunities which they own, as appropriate.
- 4. Collaborating with Iwi hapū as Treaty partners is set out in the 'design kawa' principles, embedded in the Township Plans. Mātauranga māori principles and processes will guide outcomes in their rohe.

The Township Plans are a starting point for investment, based on the understanding that the Plans, and the improvements they promote, have been identified through an 'Enquiry by Design' process with community and council representatives. Once the Transport Agency assurance process is concluded and the Business Case completed, Councils are expected to undertake their own assurance and approval processes before endorsing the documents.

There are a number of identified components for project improvements and interventions. A 'low cost, low risk' assessment has been completed across township improvement projects to identify potential projects for consideration for NLTF funding. Not all of these activities would necessarily be fundable, and some may only be fundable in part. It is expected that the respective councils will consider these for inclusion in future Regional Land Transport Plans (RLTP's). The likely funding pathways for implementation of projects not included in alternative funding processes may rely on Councils' upcoming Long Term Plan review process, including design investigation and engagement. Packaging projects into 'workstreams' for funding and delivery can be tailored to suit the LTP process. The typical project owner could also look into the likelihood of partnerships and backing funding on the works outlined to support integrated outcomes across potential funding sources.

Community champion/ activation programme co-ordinator.

WAKA KOTAH

An important component of the Township Plans is bridging the gap between the opportunities identified in the Township Plans, and the implementation pathways. This requires a champion and owner for Township Plans within the delivery agency, and a champion within each township who can help bring the improvements programme to life for the community. An activation programme will ensure that physical interventions are implemented in a way that encourages community interaction and ownership. Specific allowance has been made in the townships for events, activation and operational costs where this has a direct tactical relationship to the staged implementation of a physical improvement. Specific opportunities for placemaking, community ownership and participation are called out by project, and there are potential flow-on opportunities leading to education and employment such as kiosk operation and guided tours.

An operational cost has been identified for the employment of a full time community champion or programme co-ordinator in each township (ideally someone who lives in each town). The role of this individual would be to work in the space between the delivery agency programme co-ordinators and the community and business owners. The champion would encourage voluntary participation in improvement projects, create advocacy and energy around the township improvement delivery, help provide the business and development skills and resources needed to increase local business confidence, and help set up local social procurement contracts. Projects may include environmental/ planting programmes and schools involvement, the operation of pop up bike hubs and information kiosks, guided tours and co-ordination of activation events. The community champions from each town would potentially form a group for support, be empowered with a budget for appropriate improvement works, and report to a governance group on progress.





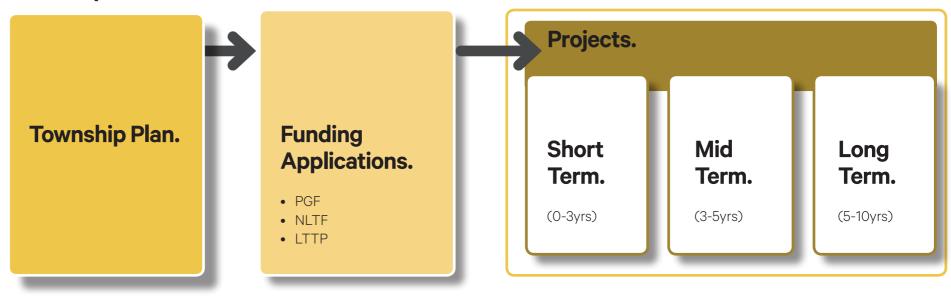
The Way Forward. Summary.

Strategic opportunism.

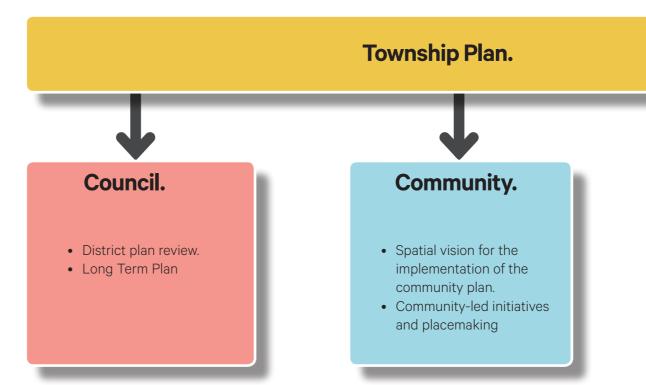
Catalysts for change will be influenced by a range of factors – some of which are currently unknown. The catalysts for change or momentum in the Township Plans are inclusive of smaller scale initiatives as well as some longer term and bigger investments. There are various funding, drivers and sources that can drive the projects realisation. The Township Plans are therefore a repository of outcomes in the form of initiatives/ projects that can be drawn from and directed to various funding sources.

Applying the filter of 'strategic opportunism' will be important for each Township, as it is likely that a degree of flexibility is needed to align, combine and package projects according to all known contributing factors at the time of separate funding applications. The Township Plans provide a 'picture of potential' which can be pieced together in various ways to achieve the 'key moves' (vision and objectives) over time. What is particularly important though, is to recognise the interdependencies between projects and the appropriate staging - particularly in relation to speed management, safety and resilience.

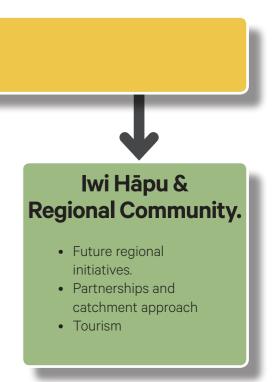
Next steps:



Other ways to use the Township Plan:









The Way Forward. Iwi Hapū Engagement Principles.

Introduction.

Many of the key opportunities in the 'toolbox of physical improvements' identified through the Urban Landscape Design Framework and Township Plans are based on cultural landmarks, narratives, and place-based cultural relationships held, principally, by hapū.

Township Plans, and the prioritisation and selection of projects to be developed in future stages will require strong hapū and community buy-in and support. Projects at a corridor level will be led by Waka Kotahi NZ Transport Agency. Projects at a township level may be led by the Transport Agency, Councils, iwi or hapū, or be developed in collaboration.

This section of the document provides some high-level advice to support the development and implementation of projects identified through the Township Plans.

High-level protocols of engagement.

The Transport Agency are committed to working in partnership with mana whenua. Te Ara Kotahi (the Transport Agency Māori Strategy) prioritises relationships founded on Te Tiriti o Waitangi, values mātauranga Māori, and supports meaningful and effective engagement.

The Transport Agency's Urban Design Guidelines also provide guidance around urban design informed by Mātauranga Māori, which the Transport Agency follow on their own projects. The guidelines emphasise that design responses must be tailored to address specific issues within specific areas.

For the purposes of project implementation, this includes;

- Early engagement
- Understanding primary and secondary mana whenua interests;
- Informed consent; and
- Relationships held at the right level

None of the design principles and methods outlined in the document can be engaged prior to the relationship with the relevant mana whenua group (or groups) being appropriately established.

Project establishment.

Prioritisation

An extension and refinement of the 'filtering outcome and priorities' process undertaken for the Township Plan development process to be undertaken with hapū prior to the identification of projects for development, and the preparation and lodgment of funding applications. Once hapū buy-in and endorsement of projects has occurred, project plans and funding application to be developed in collaboration.

Project design

Hapū involvement in project design, the establishment of project governance and appointment of hapū representatives and working together to building a plan for hapū involvement / engagement prior to tendering.

Procurement

Project procurement to allow for the involvement of hapū-appointed designers on teams (including budgeting for these positions), hapū involvement in integrated artwork development and artist selection, and requiring hapū engagement and kaupapa Māori design expertise as weighted criteria in all RFPs. Ideally a social procurement approach will also extend to those involved in construction, such as general contractors and subtrades.

Design principles

Visioning / establishing guiding values

A process of visioning / establishing guiding values could be undertaken collaboratively with hapū at the commencement of the project. These values would underpin any design principles adopted for the project and set out parameters for project governance and kaimahi working together.

Developing or adapting design principles

Design principles are useful tool to identify and assess opportunities, and to guide implementation. A process of developing or adapting design principles at the commencement of a project may be desirable. Hapū may have design principles that they have developed or adapted that are relevant to the people and priorities within their rohe, or there may be a process of developing these.

Generic urban design principles The Te Aranga principles are a set of seven kaupapa Māori design principles. The principles were developed collaboratively by mana whenua and Māori designers in Tāmaki Makaurau. These have been adopted and adapted around the motu, and are a useful placeholder, intended to be adapted by hapū/iwi for use within their rohe.

These are:

- recognised and respected
- Whakapapa Māori names are celebrated
- Taiao The natural environment is protected, restored and/or enhanced • Mauri tū – Environmental health is protected, maintained and/or
- enhanced
- appropriately
- acknowledged
- Ahi kā Iwi/hapū have a living and enduring presence and are secure and valued within their rohe Generic principles such as Te Aranga (below) could be adapted on a rohe by rohe basis, thematically (to be more transport and infrastructureoriented), or generic design principles for each project type (landscape, journey and destination) could also be developed.

Design principles can be further developed into frameworks and matrices. Opportunities identified through the methods outlined in the following section can be translated into design outcomes through the use of frameworks and matrices to support practical application.



- Mana rangatiratanga The status of iwi and hapū as mana whenua is
- Mahi toi lwi/hapū narratives are captured and expressed creatively and
- ohu Mana whenua significant sites and cultural landmarks are



The Way Forward. Iwi Hapū Engagement Principles.

Design methodology.

The Township Plans have been developed through an enquiry by design approach. It is envisioned that this methodology will be carried through to implementation at a project scale.

Potential methods include:

Hīkoi

Hīkoi has been utilized in the development of the Township Plans. This involves walking the whenua (either with key knowledge holders, or as a rōpū) identifying sites of significance, narratives and priorities. Importantly, the hīkoi should be led by hapū, and hapū should control the sharing of information, and future applications of any information shared. The principles of tūmatanui and tūmataiti apply. This information may be captured using GIS mapping or through photographs.

Wānanga

Building on the enquiry-by-design approach utilised in the development of the Township Plans, marae-based wānanga involve building consensus in an environment structured by tīkanga. Marae-based settings ensure that project activities fall under tīkanga Māori, can serve as an equalizer of power dynamics, and assist in bridging gaps in knowledge and understanding. There may be the need for inter- and intra-hapū sessions (with or without outsiders), as well as sessions with the project team and community. Wānanga is an appropriate setting for establishing and communicating hapū values, priorities and aspirations.

Pūrākau (cultural narratives)

Pūrākau are cultural narratives specific to place. Often these are relating to specific geological and other natural features and connecting from the ātua through whakapapa to present-day descendants. These stories may also be instructive in nature, containing important cultural information.

Rangahau (archival research)

Collating archival research is a key part of the 'information gathering' phase of any project. Archival material may be recorded in English and te reo Māori, and may include Māori land court records, Papatupu books, Briefs of Evidence presented to the Waitangi Tribunal, mapping and research reports commissioned by the Crown Forestry Rental Trust during the inquiry process, audio and video interviews with kaumātua / kuia, transcripts of recorded oral histories, other historical reports, early Settler written histories, hapū environmental management plans, cultural impact assessments, and any other relevant records that may be held by whānau, hapū, iwi rūnanga, Council and research libraries / museums.

Körero (oral history)

Once initial archival research has been completed, a gap filling exercise can occur. This may include recording memories and histories held by hapū knowledge holders. Information may be primary knowledge (events occurring within the interviewees lifetime) or secondary (cultural knowledge handed down orally).

Whakamahere (cultural mapping)

Cultural mapping is a process of recording cultural information spatially. The type, volume and quality of data captured and mapped will depend on the information available and the type of project. This may include māra kai and culturally significant vegetation such as rongoā, plants for weaving, and wood used for carving; māhinga kai and significant bird, fish, shellfish and insect species; significant geological landforms, rocks, soils, mud and dyes; wai, including awa, mangu, moana, roto, waters with specific properties; cultural and social sites, including archaeological sites, pā, kāinga, historical trails, marae and urupā; and wāhi tapu, including burial sites, battle sites and other ritual places.

Tākaro (play)

Building on the enquiry by design methodology, tākaro encourages play and active participation. Participatory design techniques engaged within a marae context provide an opportunity to socialize ideas, communicate information, and draw on the collective knowledge to inform design direction.

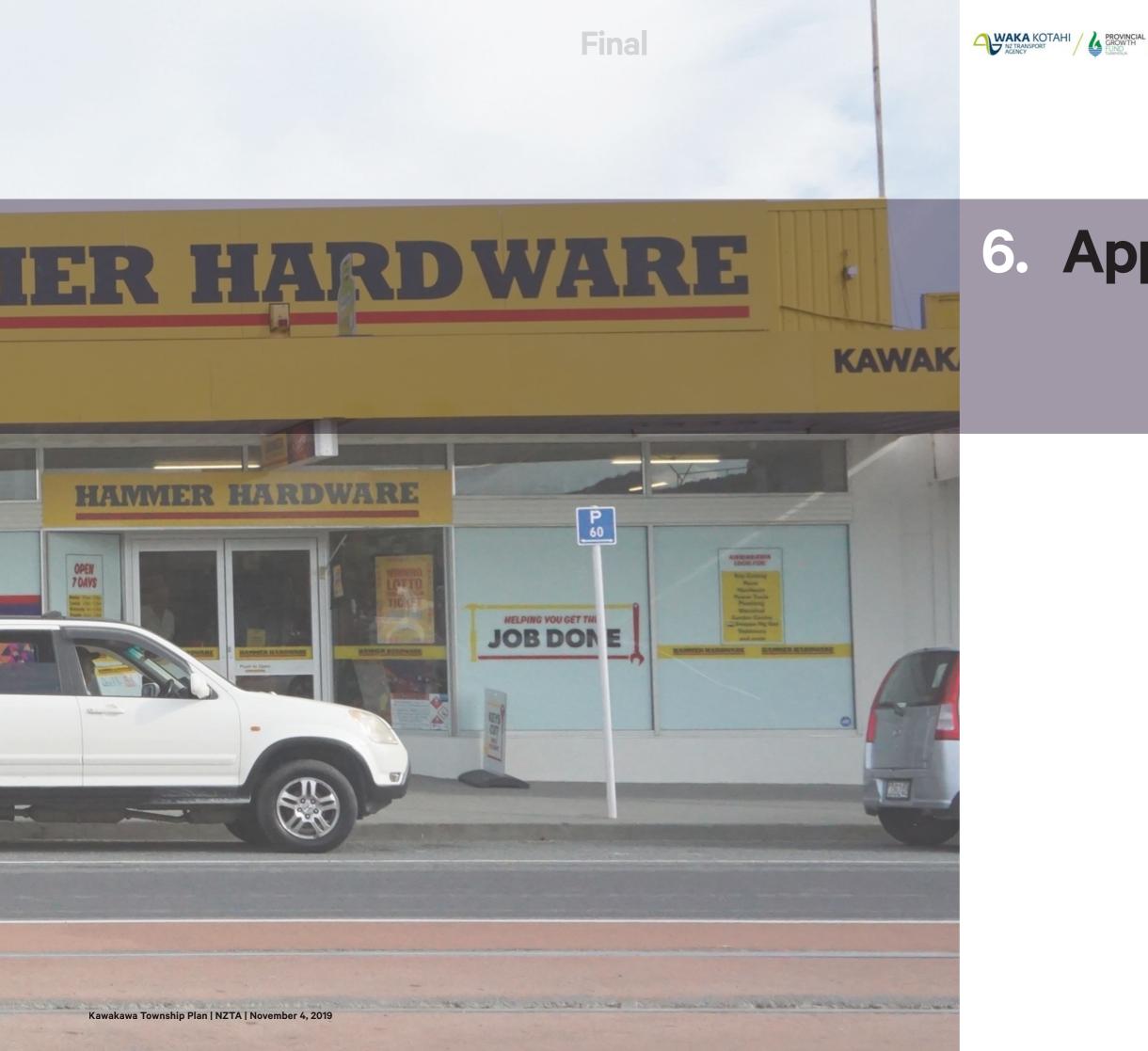




lsthmus.



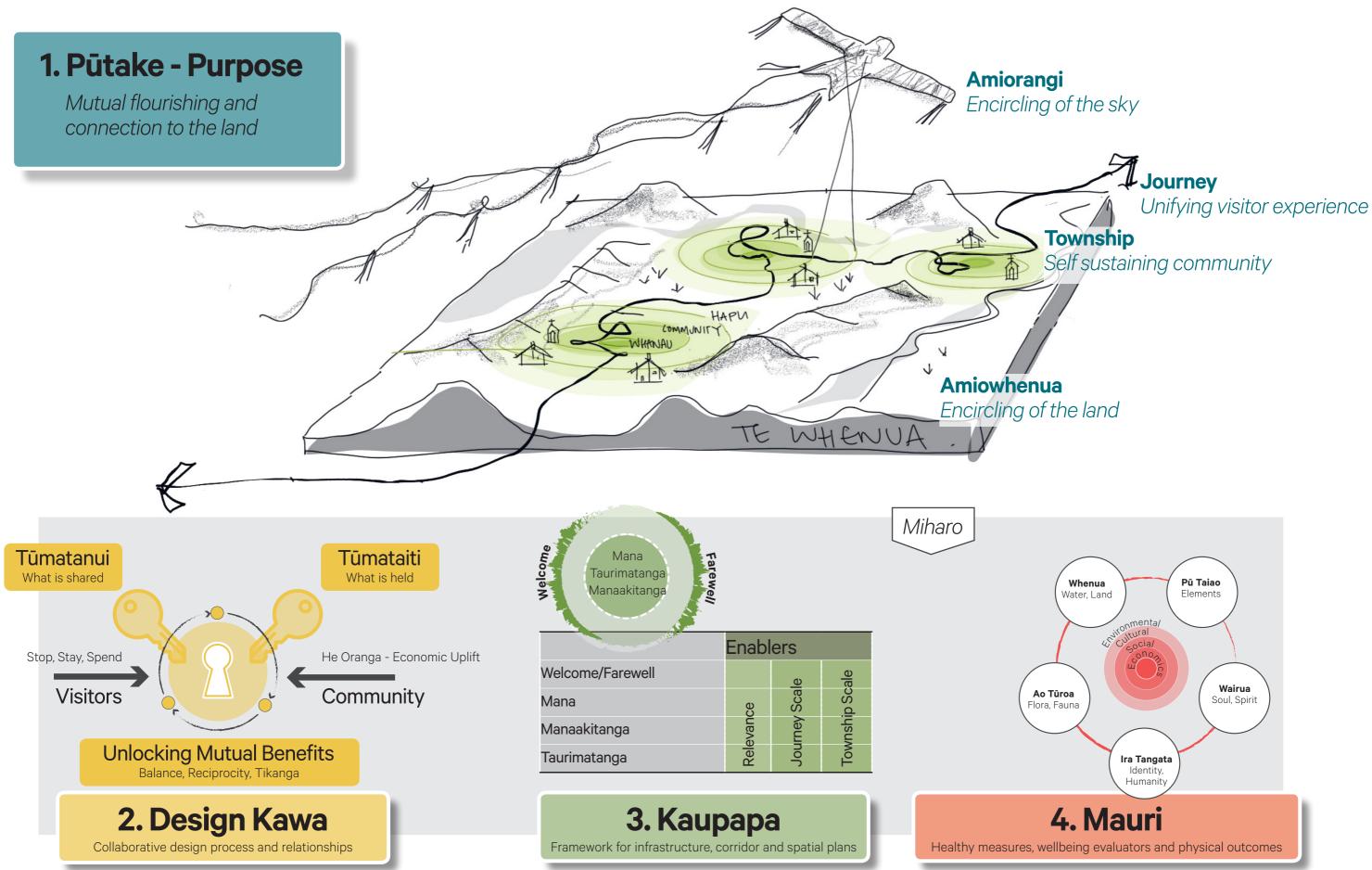




Isthmus.

6. Appendices.

Project structure.



Final





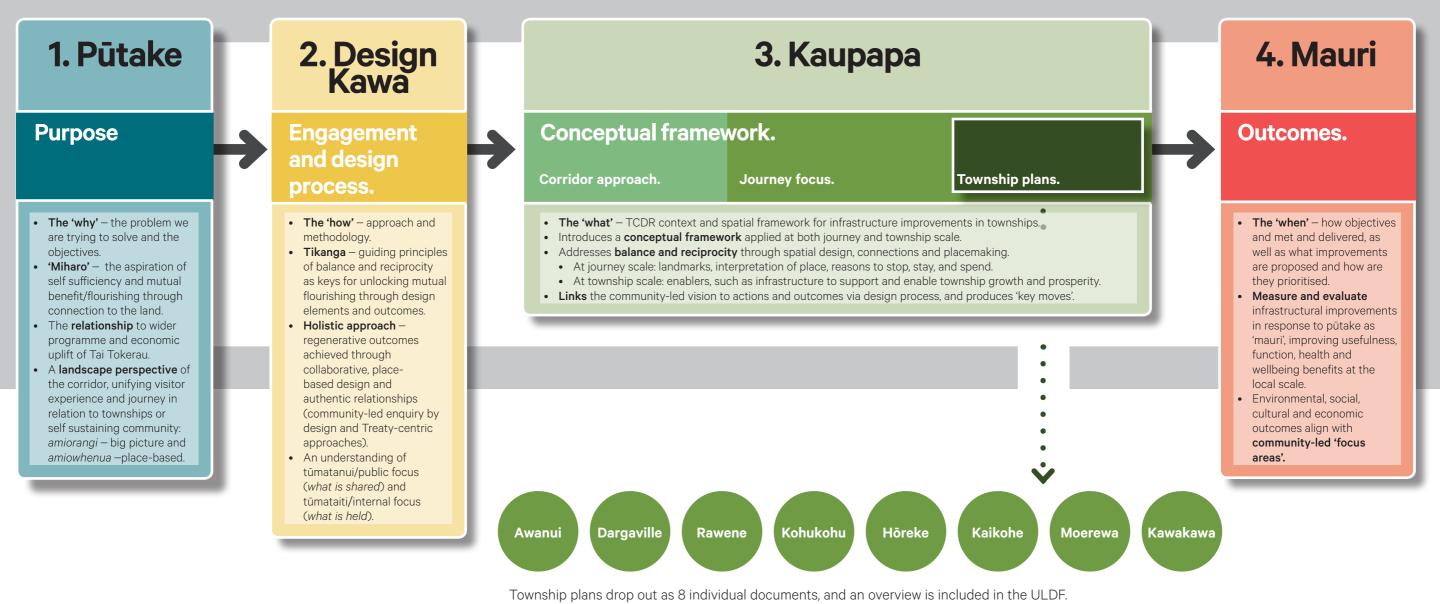
ULDF document structure.

Tēnā koutou, tēnā koutou, tēnā tātou katoa.

This collaborative Urban and Landscape Design Framework recognises the potential in Tai Tokerau/ Northland. It takes a **miharo** approach, positioning **excellence** as the focus for a shared visitor and community experience, the primary objective of the project. The miharo approach helps to generate the structure outlined below.

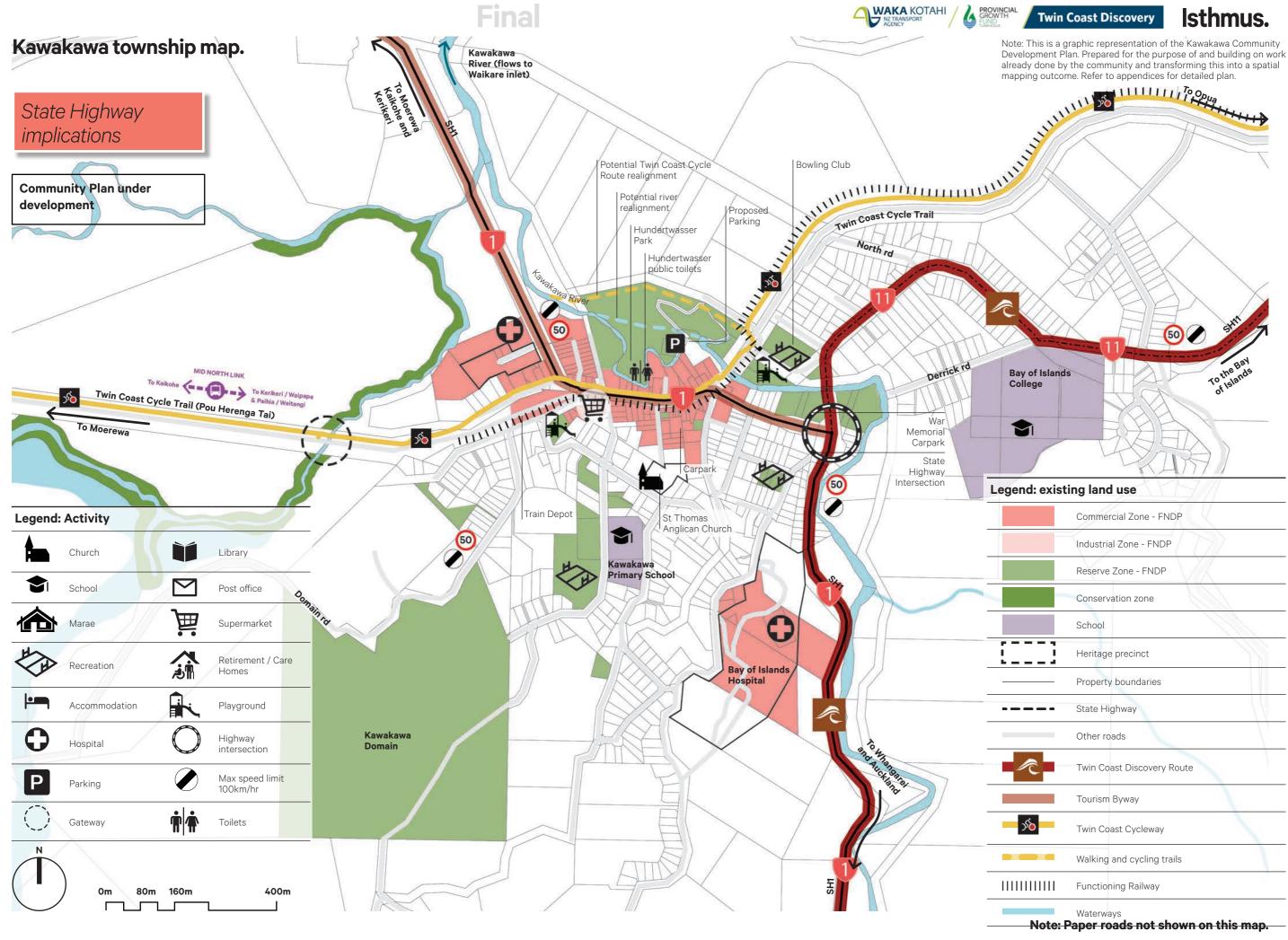
Drawing on the Northland Economic Action Plan and the Tai Tokerau Māori Development Plan, He Tangata, He Whenua, He Oranga, an authentic Treaty and tikanga-based framework document will enable and deliver economic uplift in Northland communities, directly representing a visitor experience based on mutual generosity.

This 'two worlds' approach aligns the typical ULDF structural content with the culturally appropriate concepts outlined below to achieve a true 'place-based enquiry by design' process which integrates ULDF and Township workstreams to benefit Tai Tokerau lwi, Hapū and communities in a way which builds on participation and achievement.



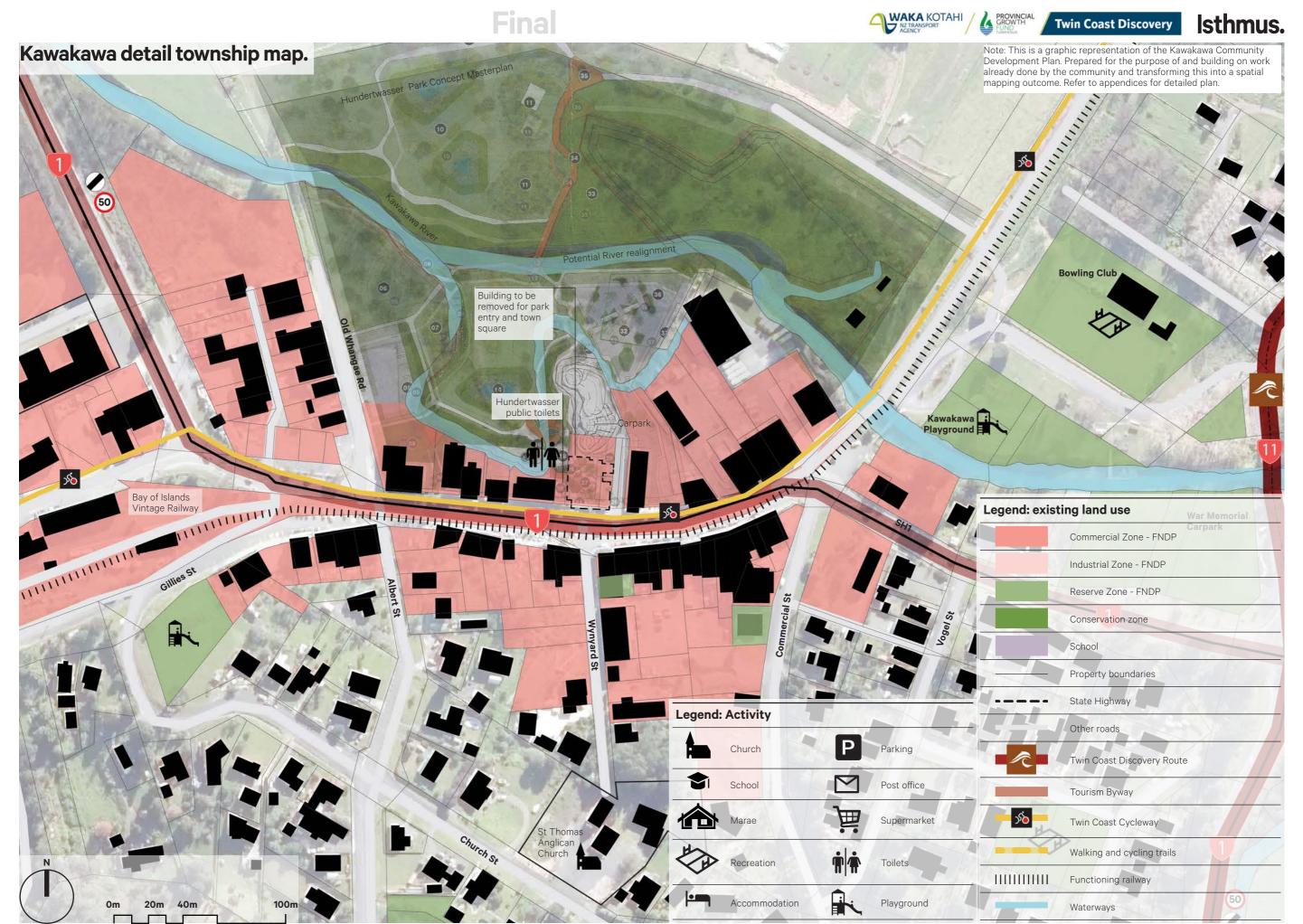


WAKA KOTAHI





Kawakawa Township Plan | NZTA | November 4, 2019



Note: Paper roads not shown on this map.

Note: Paper roads not shown on this map. 107



Workshop 1. **Invitation and Programme.**

An invitation to the Kawakawa community

Twin Coast Discovery Highway **Design Workshop**

Join us and share your ideas in proving Kawakawa's public spaces.

The Transport Agency would like to

invite you to participate in our first

community design workshops on:

121 Gillies Street,

When: Tuesday 7 May 2019

Kawakawa

Please register your interest to attend the workshops by emailing

northlandprojects@nzta.govt.nz

If you are unable to make the events,

vour feedback through our website

www.nzta.govt.nz/twin-coast-

there will be an opportunity to provide

Location: St Johns Hall,

Time: 9am - 4:30pm

Workshop 1



The Twin Coast Discovery Highway is an 800km circular touring route of both the east and west coasts of Te Tai Tokerau, connecting key tourist attractions and communities.

Work undertaken in 2016-2017 identified areas for improvement to the route to help grow Northland's economy, through safer, reliable and accessible journeys.

The NZ Transport Agency is currently investigating improvement opportunities for eight townships along the Twin Coast Discovery Route. These townships include Awanui, Horeke, Rawene, Kohukohu, Dargaville, Kaikohe, Kawakawa and Moerewa.

As one of the eight townships, Kawakawa has been identified as a key link for people connecting around the region. It is also a place with its own rich history, identity and we want to make sure that the community has an opportunity to give their input into this business case.

Improvements to Kawakawa will build on the aspirations and outcomes identified by the community and how these may align with the Twin Coast Discovery Route programme

What will happen at the community workshops?

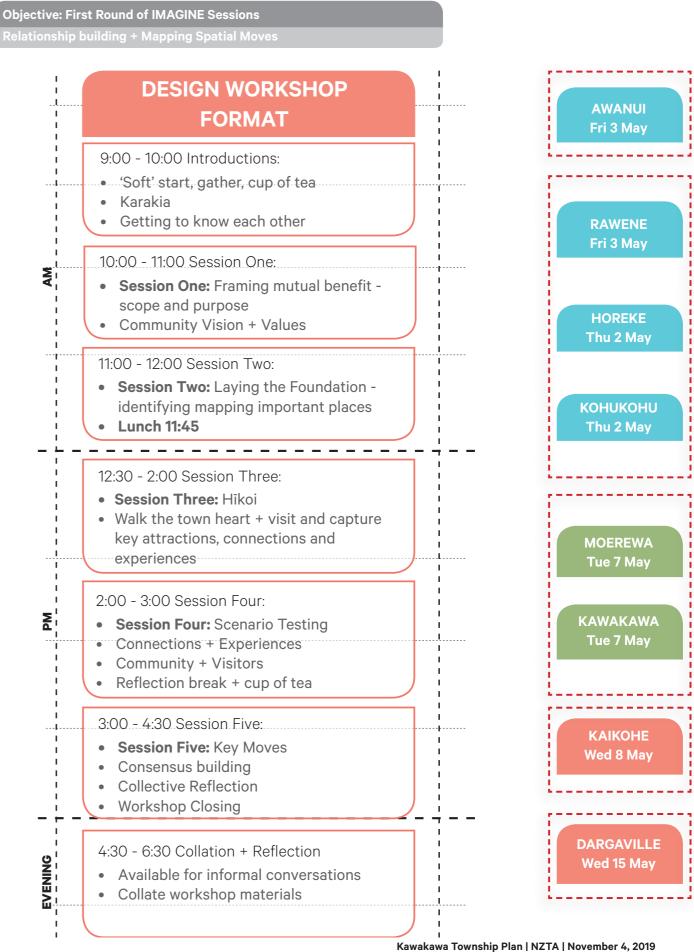
The first workshop will focus on understanding the project and purpose of the business cases. We will then work with participants to map out key connections, places and experiences in Kawakawa.

Workshop two will focus on testing design options and identifying and prioritising projects for improving Kawakawa's public spaces.

What is place based design?

These design sessions will be set up to get the community involved in the design. Participants will be actively involved in mapping and identifying improvements. We will collate these ideas together, identify and shape opportunities towards a project programme.

NORTHLAND TOWNSHIP ENGAGEMENTS: WORKSHOP FORMAT + PROGRAMME





7 AGENC





Twin Coast Discovery

lsthmus.



Workshop 1.

Programme.

NORTHLAND TOWNSHIP ENGAGEMENTS:

FORMAT STRUCTURE + PROGRAMME

CLUSTER WEEK TWO Objective: Relationship building + First Round of IMAGINE Sessions MON 6 MAY **TUE 7 MAY** WED 8 MAY **THU 9 MAY** FRI 10 MAY **SAT 11 I** KAWAKAWA + MOEREWA **KAIKOHE COMMUNITY TWO TEAMS IN TANDEM** WORKSHOP 9:00 - 5:00 Project Holding Day 9:00 - 10:00 Introductions: 9:00 - 5:00 Project 'Holding' Day 9:00 - 10:00 Introductions: • 'Soft' start, gather, cup of tea • Available for relationship • 'Soft' start, gather, cup of tea Available for relationship . 1 1 • Travel + Return Home Karakia workshops to meet with Iwi/ workshops to meet with lwi/ Karakia Hapū + stakeholders if/as Getting to know each other Getting to know each other Hapū + stakeholders if/as AM required required Holding time in the programme Holding time in the programme to follow up leads on townships 10:00 - 12:00 Session One + Two: 10:00 - 12:00 Session One + Two: to follow up leads on townships undertaken undertaken • Session One: Framing mutual • Session One: Framing mutual Design time, collation of all Design time, collation of all benefit benefit workshop material workshop material Community focus Community focus • Session Two: Laying Foundation • Session Two: Laying Foundation Т • Lunch 11:45 Lunch 11:45 1 _ _ _ _ _ — L Т 12:30 - 2:00 Session Three: 12:30 - 2:00 Session Three: . 1 Т • Session Three: Hikoi • Session Three: Taonga Trail 1 • Walk the town heart + visit key Activations н connections Т 2:00 - 3:00 Session Four: 2:00 - 3:00 Session Four: . P • Session Four: Scenario Testing • Session Four: Scenario Testing 1 • Connections + Experiences • Connections + Experiences Community + Visitors Community + Visitors I • Reflection break + cup of tea Reflection break + cup of tea I. Т . . 1 3:00 - 4:30 Session Five: 3:00 - 4:30 Session Five: • Session Five: Key Moves • Session Five: Key Moves Т Consensus building Consensus building Collective Reflection Collective Reflection • Workshop Closing Workshop Closing Т _ _ _ _ _ _ _ _ _ _ 4:30 - 6:30 Collation + Reflection 4:30 - 6:30 Collation + Reflection Available for informal Available for informal . conversations conversations Collate workshop materials Collate workshop materials EVENING

Fina

н



AY	SUN 12 MAY
1	
1	
1	
1. 	
1	
1	
+	
1	
1	
i	
1	
۱ ۲.	
1	
۱ ا	
1	
_T	
1	
1	
۱ ۲۰۰۰۰۰۲۰	

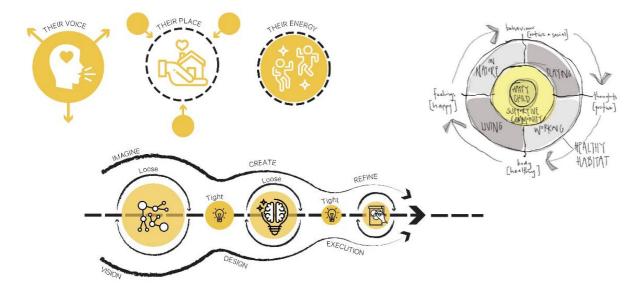


Workshop 1.

Outline.

Level of engagement: Spectrum of participation (based on IAP2)

Inform: TELL	Consult: ASK	Involve: DISCOVER	Collaborate: CREATE	Empower: DO
FACT SHEETS, LETTERS, DISPLAYS, WEBSITES, PRESENTATIONS	OPEN DAYS, FOCUS GROUPS, SURVEYS	WORKSHOPS, HIKOI, MEETINGS, ADVISORY GROUPS	ENQUIRY BY DESIGN/ CO- DESIGN/ CO-CREATE/ PARTICIPATORY DESIGN	MAKE, BUILD, PROTOTYPE, IMPLEMENT, EMPLOY
Keeping community informed. Providing clear information and updates that help the community understand the problems, opportunities, alternatives, and solutions.	Listening to and acknowledging concerns and aspirations, capturing thoughts and feedback and providing guidance on how inputs will influence decisions, or how to get more information	Working with / alongside the community throughout the process, drawing on local knowledge and expertise. Capturing ideas, collectively framing the process and reflecting back how input has influenced decisions	Partnering with the public, and using the design process to identify problems, options and solutions using creative, hands-on, interactive methods to build consensus and test ideas. Shaping and incorporating ideas to the maximum extent possible	Delegated decision making. Community is empowered to implement tangible outcomes, own outcomes, lead outputs



Project Goal:	Why we are engaging with township co
•	The Twin Coast Discovery Route inter
	constraints and opportunities. The TC
	 Tourism (visitor industry) is the oppor infrastructure is the enabler
	The Township Plans project allows us
	leverage better outcomes (mutual ber
	We show how design/ spatial mapping
	and the everyday interaction and heal
	Each community has a 'clustering relat
	design scale (buses, cycling trails, mult
	 Each township has unique identifiers / draw out
Commitment:	Our commitment to working with towns
	We do our homework to understand w
	have done, how organised they are are
	We invite communities to tell us what
	into spatial and physical outcomes by
	reinforce place.
	 We communicate why/how the TCDR their vision and goals for community d
	infrastructure).
	 We listen, observe and reflect back ho
	key concepts and priorities
Purpose:	Why are we seeking community involve
	An 'enquiry by design' process acknow FNDC and KDC
	 To invite the community to help shape
	consensus) and embed local knowledge
	To ensure that community values are
	priority projects, and wider opportuniti
	explored
	 To acknowledge, reflect and build on r
	role of the 'Community Plan Working C
Objectives:	What we hope to achieve for workshop
Phase one: Imagine	FRAME: Introductory session with Community Frame up project, potential benefits ar
	 Outline purpose of two separate cluster
	 Introduce purpose, process and princi
	Gain insight to previous community ro community
	 Gain insight to previous community ro community Reflect and collectively review community
	 Gain insight to previous community rocommunity Reflect and collectively review community Build collective understanding of scop
	 Gain insight to previous community rocommunity Reflect and collectively review commu Build collective understanding of scop public realm improvements), and test
	 Gain insight to previous community rocommunity Reflect and collectively review commu Build collective understanding of scop public realm improvements), and test Mark/highlight locations for hikoi- what HIKOI: Hikoi wānanga with Community Workir
	 Gain insight to previous community rocommunity Reflect and collectively review commu Build collective understanding of scop public realm improvements), and test Mark/highlight locations for hikoi- what



Twin Coast Discovery

Isthmus.

Outline approach: Purpose, goals and objectives for IMAGINE workshops (phase one)

ommunities for this project

- eracts with 8 towns, each of which has different CDR journey is the unifying element. rtunity, community is the focus, transport
- s to investigate how the TCDR programme can enefit) for each town to be self-sustaining g can identify overlaps between visitor experience,
- althy functioning of communities
- ationship' with other towns at a network/ system
- lti-modal) that has greater potential
- / distinctive qualities and character that we can

ship communities for this project

where each community is at, what planning they round their action plans, what is /is not working : is important to them, while we help translate this / mapping and prioritising connections that

- R programme will help each community achieve development (through investment and
- ow the input of each community has impacted on

ement in the process

- wledges the community-led approach adopted by
- be, guide and test decisions along the way (reach dge in the process
- e refined and transferred into the township plan and ties created by a network/ cluster approach are
- recent work already done, and the leadership and Groups'

sessions

ty Working Group:

- nd parameters (TCDR and clustering context) ters of 'enquiry by design' process
- ciples (Pūtake, kawa, kaupapa, mauri)
- oles and inputs/ process for involving wider
- unity plans, vision and values (as spatial plan) pe, themes, drivers and physical outcomes (i.e. t with scenarios/ precedents
- at do we need to test/ understand/ capture?

ing Group:

now or don't know- walk, track and map key / attractions and public spaces



Workshop 1.

Outline.

	 Mindmap (spatially articulate) what is unique and important for the community, and capture character 		
	WORKSHOP: Interactive mapping sessions with Community Working Group:		
	 Demonstrate the benefit of spatially mapping 'key moves' to guide planning, placemaking and prioritisation 		
	Use design process to draw out key placemaking moves and themes as distinctive to place/ township from both community and visitor perspective		
	Scenario testing and building consensusDiscuss next steps- i.e. prioritisation of infrastructure improvement projects		
Participants:	Who we are inviting and why		
	IMAGINE sessions (may 2019):		
	 Targeted sessions, working closely with Community Working Groups (previously established to develop Community Plans) and hapu representatives. Building on work that has been done and relationships formed. Focusing on concepts, vision and objectives, we are inviting this core group (approx. 15-20 people) again to commence and 'own' this process of implementing the vision through the township plans. Invitations will go out via Community leads and distributed to Working Group network and hapu representatives (by email) Kay Council representatives for Far North and Kaipara invited (community development and urban planning) 		
	CREATE sessions (in June 2019)		
	Targeted and open sessions		
	 Targeted workshops to test and confirm projects and priorities, and build on key connections, places and experiences identified in the first workshops May 2019. Actions, priorities, timeframes. 		
	 Open studio sessions with wider community will happen in the second round, with 'cluster activation' events, designed to support movement and viewing between each township for the whole community. Collectively sharing the 'work in progress' Township Plans in each of these locations will help build on an understanding of local connections and networks, and the characteristics of the journey experience they share. Invitations sent via community leads, and posters distributed to wider networks (online and distributed in townships) 		
Method:	How we are engaging (Methods and techniques)		
	The 'enquiry by design' process is designed to be interactive and hands-on. We don't assume the answers, but rather understand the problems and create the solutions collaboratively with mana whenua and the community. That way, the solutions will have greater benefit to the community and greater potential ownership for future development. The framework and toolkit developed by Isthmus will guide this process and ensure that all voices are heard and embedded in the outcomes, testing scenarios and building consensus as we go.		
	Guiding framework- how we work together		
	Urban Landscape Design Framework (ULDF) outline structure forms basis for communicating purpose and objectives: pūtake, design kawa, kaupapa and mauri		
	Hikoi methods		
	 The community map a route and identifying stopping places. 		
	 Community guide and we walk the route to understand problems, opportunities, attractions and treasured places. We invite people to speak at each stop. WE listen and observe 		

• May be one group or break into smaller groups, depending on size of town and group.

- Listen, observe, photograph, sketch and record on map as we go •
- •
- Polaroids to pin up capture character and people •

Workshop methods

- improvements under themes of environment, social, cultural, economic
- Interactive mapping: Work together (two groups of approx. 7 people) to map 'key
- unique
- communal spaces, decision points and attractors.
- developing objectives and outcomes for these using the kaupapa matrix

Workshop 1 Attendance Summary.

Workshop Summary.

Targeted sessions, working closely with Rawene Community Working Group (previously established to develop Community Plan) and Iwi hapū representatives. Building on work that has been done and relationships formed. Focusing on concepts, vision and objectives, we invited a core group (targeting for approx. 15-20 people) to commence and 'own' this process of implementing the vision through the township plans.

Invitations: Invitations went out via Community leads and distributed to Working Group network and hapū representatives (by email)

Representatives: Key Council representatives for Far North and Kaipara invited (community development and urban planning). A mix of local body representatives and community members attended, along with local business owners, accommodation suppliers, community group representatives and Hokianga tourism representatives.

Location: Kawakawa St Johns Centre 121 Gillies Street, Kawakawa. Date: 7 May 2019. Workshop Attendance: 20

Comments: A good mix of community present including local body and Iwi/hapū - noticeably a mix between Moerewa and Kawakawa; ie people with and interest in both.



Twin Coast Discovery

Physically mark stopping locations and route with participant interaction and photo

• Reflecting community vision, principles and focus areas (from Community Development Plans- as diagrams and spatial maps identifying potential public space/ physical

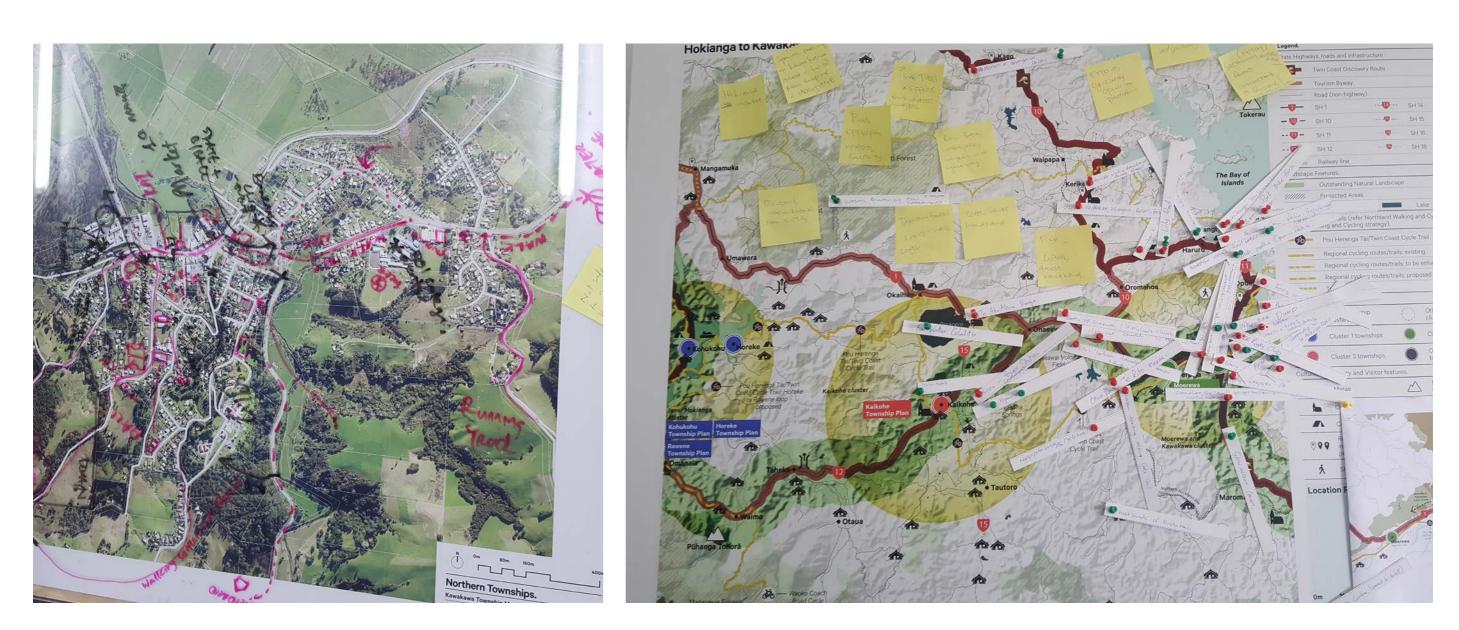
placemaking moves' by building from the land up- using the lsthmus co-design toolkit Marking treasures- the places, landscapes and features that are most important and

Scenario testing- considering both community and visitor perspectives with scenario testing and mapping. Considering place, movement and experience and mapping

• Consensus building- overlapping and merging mapping layers by drawing up key connections, places and experiences as 'key moves' (concept framework), and



Workshop 1. Framing Community Visions and Values.





Isthmus.

Kawakawa Township Plan | NZTA | November 4, 2019




Workshop 1. Laying the Foundations - Interactive Mapping of Valued Places.



Final




Twin Coast Discovery





Workshop 1. SWOT Mapping & Hikio Wānanga.



Final



Isthmus.

Kawakawa Township Plan | NZTA | November 4, 2019



Workshop 2.

Invitation.

An invitation to the Kawakawa community

Twin Coast Discovery Highway **Community drop-in session**

Join us and share your ideas

Final



The Twin Coast Discovery Highway is an 800km circular touring route of both the east and west coasts of Te Tai Tokerau, connecting key tourist attractions and communities.

Work undertaken in 2016-2017 identified areas for improvement to the route to help grow Northland's economy, through safer, reliable and accessible journeys.

The NZ Transport Agency is currently investigating potential improvement opportunities for eight townships along the Twin Coast Discovery Highway. These townships include Awanui, Horeke, Rawene, Kohukohu, Dargaville, Kaikohe, Kawakawa and Moerewa.

As one of the eight townships, Kawakawa has been identified as a key link for people connecting around the region. It is also a place with its own rich history, identity and we want to make sure that the community has an opportunity to give their input into the township plan and potential improvement opportunities

The current phase includes the development of the township plan and is dependent on further funding for implementation.

The Transport Agency would like to invite you to drop in, meet the project team, and give your feedback on the Kawakawa Township plan and potential improvement opportunities.

Community drop-in session

When: Tuesday 25 June 2019

Location: 121 Gillies Street, Kawakawa

Time: 3.30pm - 7:30pm

If you are unable to make the drop-in session, there will be an opportunity to provide your feedback through our website www.nzta.govt.nz/twin-coastdiscovery-route.

NORTHLAND TOWNSHIP ENGAGEMENTS: **WORKSHOP FORMAT + PROGRAMME**

Objective: Second Round of CREATE Sessions

DESIGN WORKSHOP FORMAT

Session One:

• Recap process / information gathering and understanding (SWOT)

Session Two:

Z

EVENING

Key Moves (Vision and Objectives)

Session Three:

 Focus Areas (Key Concepts and Priorities)

Session Four:

• Cluster approach (Journey Maps)

Session Five:

• Benefits and Measures

Open Session











Workshop 2.

Programme.

NORTHLAND TOWNSHIPS & TWIN COAST DISCOVERY ROUTE: COMMUNITY ENGAGEMENT PROGRAMME / Round Two

WORKSHOP TWO- CREATE Objective: Scenario Testing + Refinement of Workshop Sessions MON 24 JUN **TUE 25 JUN** WED 26 JUN **THU 27 JUN FRI 28 JUN SAT 29** KAWAKAWA + MOEREWA **KAIKOHE COMMUNITY TWO TEAMS IN TANDEM** WORKSHOP 9:00 - 5:00 Project 'Holding' Day 9:00 - 10:00 Introductions: 9:00 - 5:00 Project 'Holding' Day 9:00 - 10:00 Introductions: • 'Soft' start, gather, cup of tea • 'Soft' start, gather, cup of tea Available for relationship Available for relationship 1 н • Travel + Return Home workshops to meet with lwi/ Karakia workshops to meet with lwi/ Karakia Hapū + stakeholders if/as Project review and update Hapū + stakeholders if/as Project review and update . I. ΔL L required required Holding time in the programme Holding time in the programme 10:00 - 12:00 Session One + Two: 10:00 - 12:00 Session One + Two: to follow up leads on townships to follow up leads on townships undertaken undertaken • Session One: Testing the plans • Session One: Testing the plans Design time, collation of all Design time, collation of all and confirming the key moves and confirming the key moves workshop material workshop material Session Two: Setting the Session Two: Setting the projects and actions projects and actions Lunch 12:00 Lunch 12:00 . Т 12:00 - 2:30 Session Three + Four: 12:00 - 2:30 Session Three + Four: 1 • Session Three: Aligning and • Session Three: Aligning and н prioritising the projects and prioritising the projects and actions actions Session Four: Setting up for the Session Four: Setting up for the open studio and public session open studio and public session Μ CLUSTER EVENT + PUBLIC **OPEN STUDIO PUBLIC** . ACTIVATION INVITE CLUSTER EVENT: 3PM - 6PM 3:30 - 6:00 Open Studio Afternoon session and public • Pin-up display and drop in invite event to bring Kawakawa sessions 1 and Moerewa participants Project and prioritising together - cycle event between activities townships Feedback and discussion . • Pin-up display and drop in opportunities with the sessions at each township community working group and the project team Align with Thursday night EVENING markets **TEAM ALLOCATION TEAM ALLOCATION TEAM ALLOCATION TEAM ALLOCATION TEAM ALLOCATION** • ALL ALL • Kawakawa: DP / MH / ANA Kawakawa: HK/DP/MH/ • ALL . SB/ANA *Note / Mere Moerewa: HK / SB / Tukaha / . Manawanui



lsthmus.

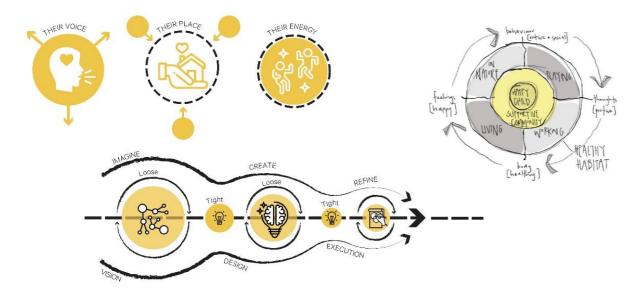
JUN	SUN 30 JUN
	, ,
	1 1 1 1
	1 1 1 1 1 1
: Darqavill	e to occur following week



Workshop 2. **Outline**.

Level of engagement: Spectrum of participation (based on IAP2)

Inform: TELL	Consult: ASK	Involve: DISCOVER	Collaborate: CREATE	Empower: DO
FACT SHEETS, LETTERS, DISPLAYS, WEBSITES, PRESENTATIONS	OPEN DAYS, FOCUS GROUPS, SURVEYS	WORKSHOPS, HIKOI, MEETINGS, ADVISORY GROUPS	ENQUIRY BY DESIGN/ CO- DESIGN/ CO-CREATE/ PARTICIPATORY DESIGN	MAKE, BUILD, PROTOTYPE, IMPLEMENT, EMPLOY
Keeping community informed. Providing clear information and updates that help the community understand the problems, opportunities, alternatives, and solutions.	Listening to and acknowledging concerns and aspirations, capturing thoughts and feedback and providing guidance on how inputs will influence decisions, or how to get more information	Working with / alongside the community throughout the process, drawing on local knowledge and expertise. Capturing ideas, collectively framing the process and reflecting back how input has influenced decisions	Partnering with the public, and using the design process to identify problems, options and solutions using creative, hands-on, interactive methods to build consensus and test ideas. Shaping and incorporating ideas to the maximum extent possible	Delegated decision making. Community is empowered to implement tangible outcomes, own outcomes, lead outputs



Project Goal:	Why we are engaging with township co
	 The Twin Coast Discovery Route interconstraints and opportunities. The TC Tourism (visitor industry) is the opporting infrastructure is the enabler The Township Plans project allows us leverage better outcomes (mutual be Design/ spatial mapping can identify everyday interaction and healthy function Each community has a 'clustering relation
	 design scale (buses, cycling trails, mu Each township has unique identifiers draw out
Commitment:	Our commitment to working with town
	 We do our homework to understand whave done, how organised they are ar We invite communities to tell us what into spatial and physical outcomes by reinforce place. We communicate why/how the TCDF their vision and goals for community of infrastructure), We listen, observe and reflect back how key concepts and priorities
Purpose:	Why are we seeking community involve
	 An 'enquiry by design' process acknow FNDC and KDC To invite the community to help shap consensus) and embed local knowled To ensure that community values are priority projects, and wider opportunit approach are explored To acknowledge, reflect and build on role of the 'Community Plan Working
Objectives:	What we hope to achieve for workshop
	 An robust understanding of commun improvements that will achieve mutua A community perspective on what mi the catalyst for economic uplift in Tai A deep and wide understanding of wh function- the enablers, including tran improvements
Participants:	Who we are inviting and why
•	 IMAGINE sessions (may 2019): Targeted sessions, working closely westablished to develop Community Plat that has been done and relationships objectives, we are inviting this core groups and 'wwa' this process of implementing the second to the process of implementing the process of imp



Twin Coast Discovery

Isthmus.

for CREATE workshops (phase two)

ommunities for this project

- eracts with 8 towns, each of which has different CDR journey is the unifying element.
- rtunity, community is the focus, transport
- s to investigate how the TCDR programme can nefit) for each town to be self-sustaining
- overlaps between visitor experience, and the
- ctioning of communities
- ationship' with other towns at a network/ system
- Ilti-modal) that has greater potential
- / distinctive qualities and character that we can

ship communities for this project

where each community is at, what planning they round their action plans, what is /is not working is important to them, while we help translate this mapping and prioritising connections that

R programme will help each community achieve development (through investment and

ow the input of each community has impacted on

ement in the process

- wledges the community-led approach adopted by
- be, guide and test decisions along the way (reach dge in the process
- refined and transferred into the township plan and ties created by a network/catchment/ cluster
- recent work already done, and the leadership and Groups'

sessions

- ity needs and opportunities for township al benefit
- ight attract visitors to stop, stay and spend i Tokerau
- hat could enhance township **safety, place and** nsport infrastructure and place based

vith Community Working Groups (previously ans) and Iwi hapu representatives. Building on work formed. Focusing on concepts, vision and oup (approx. 15-20 people) again to commence a the vision through the township plane



Workshop 2.

Outline.

	 Invitations will go out via Community leads and distributed to Working Group network and hapu representatives (by email) 			
	Key Council representatives for Far North and Kaipara invited (community development and urban planning)			
	CREATE sessions (in June 2019)			
	Targeted and open sessions			
	 Targeted workshop session to test and confirm projects and priorities, and build on key connections, places and experiences identified in the first workshops May 2019. Actions, priorities, timeframes. 			
	• Open studio session with wider community will happen in the second round. Sharing the 'work in progress' Township Plans in each of these locations will help confirm, ground and evolve the Township Plans.			
	 Invitations sent via community leads, and posters distributed to wider networks (online and distributed in townships) 			
Method:	How we are engaging (Methods and techniques)			
	The 'enquiry by design' process is designed to be interactive and hands-on. We don't assume the answers, but rather understand the problems and create the solutions collaboratively with mana whenua and the community. That way, the solutions will have greater benefit to the community and greater potential ownership for future development. The framework and toolkit developed by lsthmus will guide this process and ensure that all voices are heard and embedded in the outcomes, testing scenarios and building consensus as we go.			
	Guiding framework- how we work together			
	Urban Landscape Design Framework (ULDF) outline structure forms basis for			
	communicating purpose and objectives: pūtake, design kawa, kaupapa and mauri			
	Enquiry by design methods			
	 Reflecting community vision, principles and focus areas (as diagrams and spatial maps identifying potential public space/ physical improvements) 			
	 Interactive mapping and scenario testing: using the Isthmus co-design toolkit. Considering both community and visitor perspectives with scenario testing and mapping. Considering place, movement and experience and mapping communal spaces, 			
	 decision points and attractors. Consensus building: measures and benefits that define and achieve impact in each community, and 			

Workshop 2 Attendance Summary.

Workshop Summary.

Part One - Morning: Targeted workshop session to test and confirm projects and priorities, and build on key connections, places and experiences identified in the first workshops May 2019. Actions, priorities, timeframes.

Part Two - Evening: Open Community Drop-In session with wider community. Sharing the 'work in progress' Township Plans in each of these locations to help confirm, ground and evolve the Township Plans.

Invitations: Sent via community leads and Round One participants, local newspapers and radio adverts, posters distributed to wider networks (online and distributed in townships)

General Comments.

A noticeable drop experienced in attendance for some of the workshop sessions. Demands and time commitments for community members in smaller towns has an impact, particularly at times of Tangihanga.

Many people who did come for Round Two had already been to Round One.

The Community Drop in sessions saw a range of new comers (those who had not been part of the workshop process).

In general, a good balance of local body representatives, community leaders and business owners present.

Location: Kawakawa St Johns Centre 121 Gillies Street, Kawakawa. Date: 25 June 2019. Workshop Attendance: 12

Drop in Session Attendance: 6

Comments: A good turnout from those who attended previous session- again noting a mix from those with interests in both Kawakawa and Moerewa.



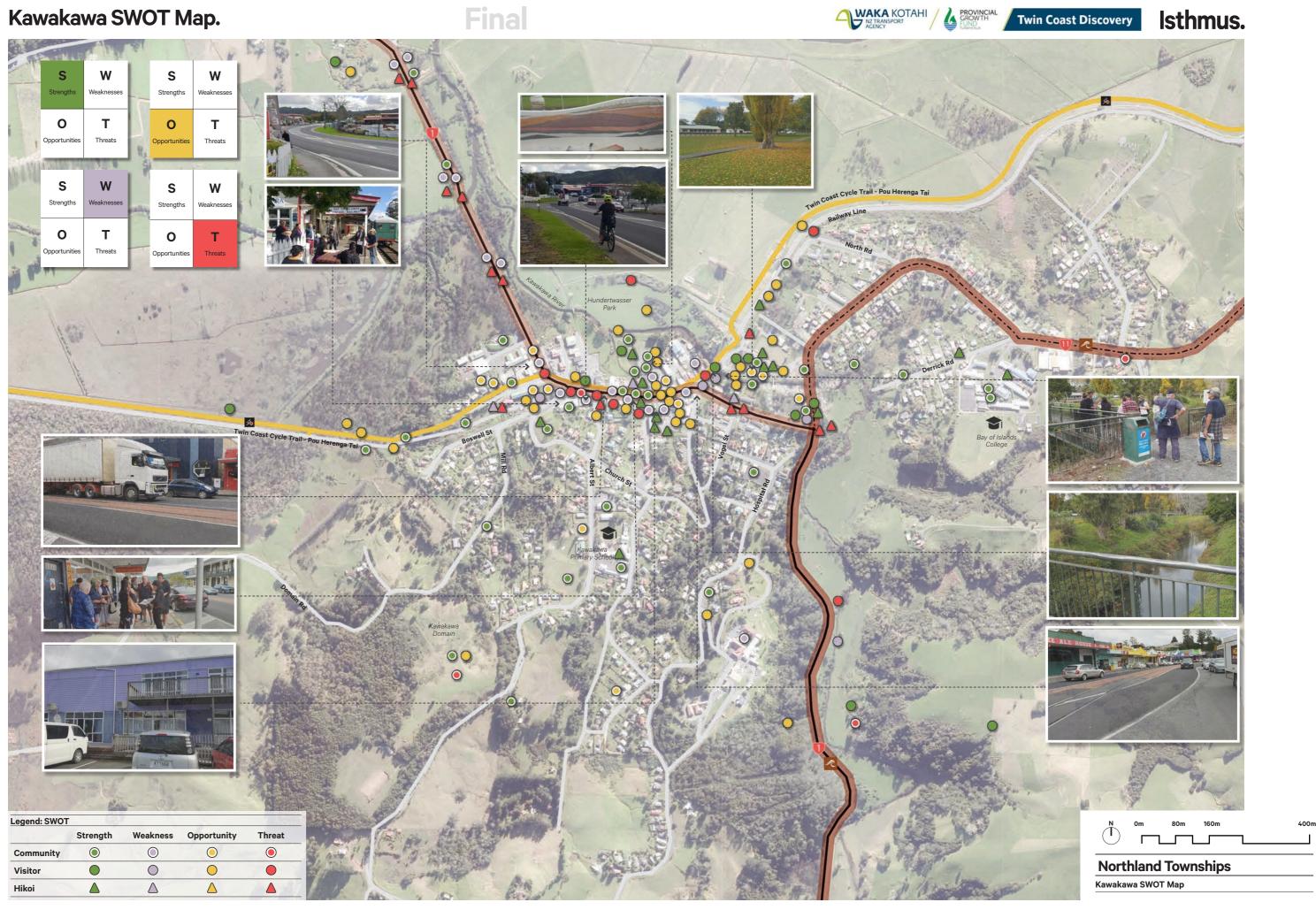
Workshop 2. SWOT Matrix.



Final


WAKA KOTAHI

Kawakawa SWOT Map.





Workshop 2. Testing The Vision and Objectives.




Final





tangle the thread

Workshop 2. **Testing Key Concepts.**



Final





Examination Will Example The for the formal the second of so safe. The edge of the read not so safe. (The edge of the read not so safe). 14 the yul my come of the Gillies OTIR because it doesn't conflict with service chapan & vous station & a new crossing (populaly)



Workshop 2. Connecting the Journey.



Final







Workshop 2. Filtering Outcomes and Prioritises.





Final





Isthmus.

Kawakawa Township Plan | NZTA | November 4, 2019